WELCOME

The Bureau of Land Management welcomes you to your public lands. These lands are managed to provide diverse benefits to the public. On BLM lands you'll find opportunities to hike, camp, hunt and fish. This map is one of four that cover the fishing opportunities throughout Wyoming.

Northwest Wyoming offers many trout fisheries and hosts over a dozen species of game fish. In this area you'll find a variety of trout including rainbow, brown, lake and brook, as well as walleye, channel catfish, ling and largemouth bass. Numerous mountain lakes and streams in the Bighorn and Absaroka ranges offer additional trout fishing opportunities in this region. One of BLM's sensitive species, Yellowstone cutthroat trout, is also found in this region.

The BLM and the Wyoming Game and Fish Department encourage you to enjoy your public lands but please respect the land, landowners, and other fishermen.

Fishing Ethics

Catch and Release:

stringered or creeled.

wildlife and livestock.

• Keep your campfire small.

leaving the site.

• Pack all your trash out with you.

License Requirements

Daily licenses are exempt.

general provisions.

harming the fish.

Camping:

• Be courteous to private landowners.

clear brush or drive off the road.

• Obtain permission if you intend to build a fire,

• If you plan to release a catch, return it to the

• Don't return a fish to the water if it's been

water immediately, with as little contact as

• Cut the line at the mouth if the hook is difficult

to remove. It will degrade naturally without

• Camp away from watering facilities used by

• Make sure the fire is completely out before

non-resident anglers 14 years or older.

Non-residents under 14 may need a license.

• Every licensee must have a conservation stamp.

• A Free Fishing Day is held statewide every year

on the first Saturday in June – no license or

• Refer to current Wyoming Fishing Regulations

fishing seasons, restrictions and exceptions to

produced by the Wyoming Game and Fish

If you plan to fish on the Wind River Indian

Reservation, check with the Tribal Fish and

Game Department for their fishing regulations.

Leaders in Fish

Habitat Conservation


Department for general rules, creel limits,

conservation stamp is required on this day.

• Leave all gates as you find them.

Private land:







Prevent the spread of invasive species:

- Invasive species are species that were removed from their native habitat and introduced either intentionally or unintentionally to a new ecological advantage over the native species In Wyoming, the common carp, New Zealand already disrupted many ecosystems. Everyone
- Remove all visible mud, plants, fish, and other animals from your equipment.
- Eliminate all water from equipment before
- Clean and dry anything that came in contact
- Do not release plants, fish, or other animals into a water body unless they came from that water body
- Avoid transferring anything wet (especially

- ecosystem. Some of these species may have an and could disrupt the balance of the ecosystem. mudsnail, and the whirling disease parasite have must take responsibility to ensure these species and others are not spread to even more areas. To prevent their spread:

- waders, boots, gear) from stream to stream.

Public Access

• Public lands can only be accessed by public roads or on routes with public easements.

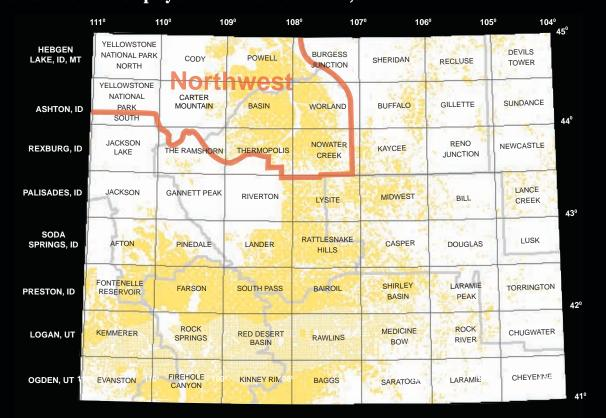
Photo courtesy WGFD

- All federally administered public lands intersected by a public road may be used free of charge excluding fee areas.
- Public lands surrounded by private land may only be used with permission from the private landowner.
- Be sure to determine how to access the public land well in advance of your trip.
- Remember, in Wyoming, the edges and bottoms of bodies of water can be privately owned. In those places, don't walk or wade the shoreline to avoid obtaining permission to cross to public lands.
- When in doubt, ask for permission!

Map Information

This map shows fishing access points in the northwest portion of Wyoming. Refer to the other three maps for fishing opportunities throughout the state.

The BLM field offices in Cody and Worland have topographic maps available for a nominal fee. The maps show land ownership by section at a scale of 1:100,000.



BLM administered public lands

Photo courtesy WGFD

NO POACHING!

Report any fishing violations by calling this 24 hour toll free number: 1-800-442-4331

Field Offices



Cody Field Office 1002 Blackburn

Cody, WY 82414 (307) 578-5900

Worland Field Office 101 South 23rd Street Worland, WY 82401 (307) 347-5100

www.gf.state.wy.us **Cody Regional Office** 2820 State Highway 120

WGFD

Cody, WY 82414 (307) 527-7125

Tribal Fish and Game Department (307) 332-7207

Private Land

- Abide by Wyoming state law and always obtain permission before fishing on or crossing private
- Remember, using private lands is a privilege, granted only by the landowner.
- If permission is granted then be as responsible and courteous on the private land as you would be on public land.

Other Reference Materials



Fishing Regulations: Wyoming

Game and Fish Commission • Wyoming Fishing Guide

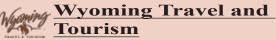
• Wyoming Boating Guide

BLM

Public Land Access

• Go to BLM's recreation Web page for interactive fishing maps:

< http://www.blm.gov/wy/st/en/programs/ Recreation/fishing.html>



• Public Lands Recreation Opportunities

This map was developed by the Bureau of Land Management in cooperation with the Wyoming Game and Fish Department.

BLM/WY/AE-09/004+1220

Safety

- Fishing licenses are required for resident and • Leave a copy of your trip itinerary with someone.
 - Be prepared with clothing for all weather conditions. Wyoming weather varies widely on any given day.
 - Bring high-energy food.
 - Bring plenty of drinking water.
 - Keep your vehicle well-maintained, carry extra fuel and tools, and make sure the spare tire is in good condition.
 - Bring a first-aid kit.

Disabled Anglers

• Several fishing sites have unrestricted access for disabled anglers. Check the map on the reverse side for specific locations.



