WRAY, COLORADO

RAY, COLORADO	1316 1316	R 49 W	45' R 48 W	Creek	R 47 W	2-12-24-2	R 46 W 30' (JULESBURG)	1178 R 45 W	Contraction of wide
	Well was and	New Haven	517-12807 V	1255		and the	1180		en and and and and and and and and and an
acken	1578 Same	51300- 1252-	75	· week was provide		1912 ° ~ ~ ~ ~ ~ ~ ~ ~ ~ ~ ~ ~ ~ ~ ~ ~ ~ ~			
man and and and	A Real Start	WHITTINGTON STATE HABITATAREA	All and	BIHTUR SCORE	Landing Strip		1180	1164 1164 0 0 0 0 0 0 0 0 0 0 0 0 0 0 0 0 0 0 0	
EDGAN CO 1000	36 31	TOCAL	317	1250	1223	310 31	o Well	31 31 31 31 31 31 31 31 31 31 31 31 31 3	310 310 310 310 310 310 310 310 310 310
ASHINGTON CO	man and	NON COL	6	YUMA CO	B Long	1 0 00		e weil and the second	6
Mar Marting	1320-	WHITTINGTON STATE HABITAT AREA	STATE HABITAT AREA	128	a contra	Les 2 la c	1184		10000 - C
Sall 23 28 March	1 Barro	~ 3 5 5 5 C	STATE HABITAT AJ	North and a series of the seri	Clarkville • Wells	1206 K			We have
A a way of the set	S a mar a Ja	Shark Pr	Star was	SFR 1	Landing Strip 1277		Well o Vell'o		and the second s
	and a first			ALC: C	Wells	• Warts			All and
Burdett	31	North Contraction	3 horas and	21 - 10 ^{1 Well} 21 - 200 31	12 h	° 30 31°	o o Well Siells 38		36 331
i man all all all all all all all all all a		Lone-Star 1 6	P To Product	B) C C Wells	Stop 22	R1 6 BOT	o Well		Contraction of the second
the start of the	EN C				Rock	TIBE Creek	1185 Bailer		
C Gard Printing	51300				S Wells o	o well o			o wether
D 600 0 3				Wello Ha				A Contraction of the contraction	
	and a start a	1270		S on	1216 Wells	•		HITS CONTRACTOR HITS	
36	31 25 0	Po	Prewoeyor	o Well 36 31		SH 31 0.1142			
J. Comp	5 6 6 2	Stand 1	W Ko Weils	1 0 6	5				6. Well
THE THE	1302 Dovo	Beering Lake	18 18 III	Well?					
1330	The hand of	Well o			◦ ◦ ✓ Gravel Pit	• Well • Wells •	· · Well		
		Weils of the second sec	0 Willis 0 1266		0 0 0 0 0 0 0 0 0 0 0 0 0 0 0 0 0 0 0		• • Well • • Well	Nett Start Start	S S S S S S
1336 North Contraction of the second	The Creeks	12 12 12 12 12 12 12 12 12 12 12 12 12 1	o Well o	140 Well 0 1231	o Well o o o Wells o		Radio Toward	1 00 00 00 00 00 00 00 00 00 00 00 00 00	
Surveyor Grand	and a loss	Wells 2 10 1273	No.02 S		C C C Well	1206 ° 6 6 6			Wills of Street
Stans		36 31 wells	izes in the interview wells	36 31 ° °					Contraction of the second s
Landing Strip	6 Veils o		Wells of a		· Wells · O	the set of so			
1324 1011 Mar Ave Billing Mar Ave Billing Mar Ave Billing Mar Ave	7309 Substation 5 ZON Calhoun	2000 000	P 12 2 P	Niells o o o o o o o o o o o o o o o o o o	0 0 0 0 0 0 0 0 0 0 0 0 0 0 0 0 0 0 0	0		ALL STAR	
H Start Contraction of the start of the star	NORTHERN	SANTA FE Hyde o Well	Substation		• • Wielly 1210	o o o o po po o o po o o o o o o o o o	To when the second of the seco	Land Color Color	Contraction of the second
wellow base	Well o	0 Well	1272 O Hospital	o Radio Tower Well o	Schramm		A CLARK CONTROL CONTROL		10 mar 10
1338	BOD SWell	well		Yuma Municipal Aurport	8 0 Co so	Contraction of the series of t	Eckley 1186	Contraction of the second of t	
The second secon		36 31 1280 Gravel S	Wetts • • • • •	36 31 0	Cod of or of	38	38 0 31 38 0 31 38 0 31 38 0 31 38 0 31 38 0 31 38 0 31 38 0 31 0 31 0 31 0 31 0 31 0 31 0 31 0 31 0 0 31 0 0 31 0 0 0 0 0 0 0 0 0 0 0 0 0	Sold and a sold a sold a sold a sold a sold a	Call of the
March Color 1	1222° O Wells	1 6	• Webls • • • • • • • • • • • • • • • • • • •	veite o 1 6 o o	1230 . Weils	wet		1 Sool and sool for	
1338 0 0 00 00 00 00 00 00 00 00 00 00 00 0		well of the well of the second		1258 · · · · · · · · · · · · · · · · · · ·		1208 1228 1228 1228 1228 1228 1228	vel o Pit 2 Pit 2	Wetts	HIR SAND
		Contraction of the second seco	· Weils ·				Real of the second seco	La frida to be for	
The Bar A	RYN 20	A Contraction of the	Radio Radio Tower	Wells .	o of the	° Wiells & of the office of th	Wells . Way and a start a start and a start a	Month of the start	
1257		STATE STATE Wells	With the of the of	S 0 0 B 2 0 0 0 0 0 0 0 0 0 0 0 0 0 0 0 0		A Contraction of the contraction	Gravel of Stavel of Stavel of Stavel	and the second s	
Hell Dase Base	Here of the second seco		20° 50° 1289 50° 50°	Gravel Ster Wat A	Well Mound	38 31 S BASE	Nells LINE CORRECT OF AND A SIGNATION OF A SIGNATIO	Be Well of Star and S	
R 50 W	6 R 49 V	N TITIE	45' R 48 W	1 6 (· · · · · · · · · · · · · · · · · ·	R 47 W	R 46	30	R 45 W	
			3 4 5 6 7 1 1 1 1 2 3 4	B 9 10 11 12 13 I <thi< th=""> I I I</thi<>	3 14 15 16 17 18 		SCALE 1:100,000 THE MAP REPRESENTS 1 KILOMETER ON THE GROUND ONTOUR INTERVAL 10 METERS	1,000 0 5,000 Image: Constraint of the second sec	30,000

RECREATIONAL SYMBOL LEGEND

Fishing.

Picnic Area. .

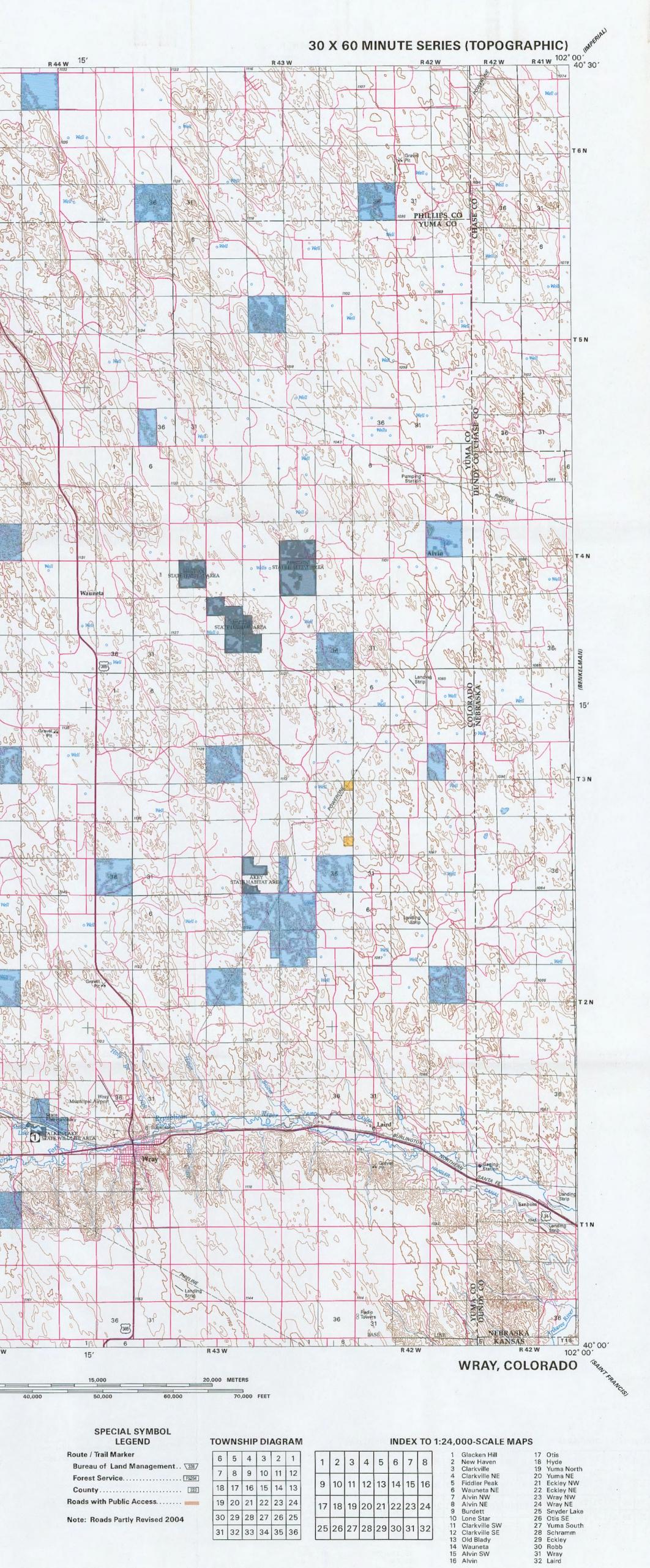
Non-motorized Boats


AND AREAS LEGEND 1.....

RECREATION SITES, TRAILS

...开 🛃 📥

11 12 13 14 15 16 17 14 11 12 13 14 15 16 17 14 11 12 14 15 16 17 14 12 14 15 16 17 14 13 14 15 16 17 14 14 15 16 17 14 15 16 17 14 15 14 15 16 17 14 15 16 17 14 16 17 14 15 16	8 19 20 SCALE 1: 1 CENTIMETER ON THE MAP REPRESENT 12 13 CONTOUR INTER	ENTS 1 KILOMETER ON THE GROUND	5,000	10,000 30,000
	LAND STAT	JS LEGEND		
Public Lands and Monuments (Admin by BLM)	Public Lands Wilderness or Wilderness Study Area (Admin by BLM)	Bankhead-Jones Land Use Land ((Admin by Acquiring Agency)	Oregon & California Land (O&C) Coos Bay Wagon Road (CBWR)	NONE
National Forest (Admin by USFS)NONE	National Forest Wilderness (Admin by USFS)	National Grasslands (Admin by USFS)	Bureau of Reclamation Land (Admin by USBOR)	NONE
National Wildlife Refuge & Mgmt Areas (Admin by USF&WS)NONE	National Wildlife Refuge Wilderness (Admin by USF&WS)	Military Reservation/Corps of Engineers (Admin by DOD)	Other Federal Lands (Admin by Titled Agency)	NONE
National Parks and Monuments (Admin by USNPS)	National Parks/Monuments Wilderness (Admin by USNPS)	State Land	State Land Wilderness	NONE
Indian Land or ReservationNONE	Indian Land or Reservation Wilderness . NONE	State, County, City; Wildlife, Park and Outdoor Recreation Areas	Private Land	





Edited and published by the Bureau of Land Management National Science and Technology Center in cooperation with the Bureau of Land Management Colorado State Office. Planimetry partially revised by Bureau of Land Management from various source materials. Revised information not field checked.

11000

Public Land Survey System derived from the Bureau of Land Managements Geographic Coordinate Data Base. Land status and other source information compiled by Bureau of Land Management. Hypsography, Hydrography, Boundary, and Transportation data derived from U.S. Geological Survey 1:100,000 scale digital line graphs. Digital line graphs based on 1:100,000 scale quadrangle map dated 1981. Lambert Conformal Conic Projection North American Datum 1983 National Geodetic Vertical Datum of 1929

There may be private inholdings within the boundaries of the National or State reservations shown on this map. Land lines are omitted in areas of extensive tract surveys. THIS MAP COMPLIES WITH NATIONAL MAP ACCURACY In general, BLM Public Lands are open to a number of recreational activities in addition to those that may be highlighted on the map. These activities include camping, fishing, hiking, and hunting. Certain restrictions may apply. Contact appropriate BLM State, District, or Field Office for more information.

METERS | FEET $\begin{array}{cccc} 1000 & 3281 \\ 1050 & 3445 \\ 1100 & 3609 \\ 1150 & 3773 \\ 1200 & 3937 \\ 1250 & 4101 \\ 1300 & 4265 \\ 1350 & 4429 \\ 1400 & 4593 \\ 1450 & 4757 \end{array}$ To convert meters to feet multiply by 3.2808 To convert feet to meters


multiply by 0.3048

Primary highway, hard surface . . Secondary highway, hard surface Light duty, hard, or aggregate surface.... Streets, roads graded/drained/natural surface... 4WD, rough bladed or two-tracked surface . . Trail (foot, pack, bicycle, or as labeled). . . . Route marker: Interstate; U.S.; State . . . Railroad: standard gage; narrow gage. Bridge; overpass; underpass . . Tunnel: road; railroad Built up area; locality; elevation Airport; landing field; landing strip..... National boundary..... State boundary County boundary Power transmission line; pipeline Dam; dam with lock Cemetery; building Windmill; water well; spring Ruins; cliff dwelling Contour interval change....


Stream, lake: perennial; intermittent Area to be submerged; marsh, swamp Land subject to controlled inundation...... Special area boundary Recreation area boundary National trail; back country, scenic byway

The surface and minerals management status overprints are published as general planning and management tools. Some of the lands, surface and mineral rights, may have been shown as patented lands due to the lack of information available to BLM with respect to the nature of acquisition. No warranty is made by the BLM for use of the map for purposes not intended by BLM. The official land records in the respective offices of the Bureau of Land Management or other responsible Federal agencies should be checked for up-to-date status on any specific tract of land, inadequacies in the BLM maps should be reported to the respective Bureau of Land Management offices from which the maps were obtained.

Roads crossing public lands may be travelled by the public unless closed by signing or notice by the lands may be travelled by the public lands intervened by signing or notice by the land management agency. Public lands intervened by private lands may not have public access. Permission is required from the private landowner to cross private land, unless access is provided by a Federal, State, or County road, or a BLM road with legal access.



AND U.S. GEOLOGICAL SURVEY **DENVER, CO 80225**



NOTE TO MAP USERS

PUBLIC ACCESS