Kirkland Mine Biological Resources Survey Report

Submitted to:

Bureau of Land Management: Phoenix District Office

Prepared by: **Environmental Planning Group, LLC**

March 2017

This page intentionally left blank.

TABLE OF CONTENTS

Introduction	1
Methods.	
Field Survey Results	7
Roadway Improvement Area	
Northern Wash	
Plateau	8
Southern Wash	17
Summary	20
References	

LIST OF TABLES

Table 1.	Special-status Species that Were Evaluated for Potential Occurrence within the Study Area	2
Table 2.	Common Plant Species Observed while Surveying for the Kirkland Mine Project	
	LIST OF FIGURES	
Figure 1.	Representative vegetation in northern wash. UTM 344853E, 3812094N, 12S.	7
Figure 2.	Overlooking the plateau. UTM 344956E, 3811969N, 12S	
Figure 3.	Second overview of plateau. UTM 344956E, 3811969N, 12S	
Figure 4.	Overview of Study Area. UTM 344956E, 3811969N, 12S	
Figure 5.	Plateau overview. UTM 344956E, 3811969N	
Figure 6.	Plateau in central Study Area. UTM 345066E, 3811694N, 12S	
Figure 7.	Vegetation on plateau. UTM 344977E, 3811614N, 12S	
Figure 8.	Rock formation. UTM 344977E, 3811614N, 12S	11
Figure 9.	Plateau. UTM 345066E, 3811694N, 12S	
Figure 10.	Rock formation. UTM 344800E, 3811602N, 12S	
Figure 11.	Top of rock formation near mine site. UTM 344800E, 3811602N, 12S	13
Figure 12.	West-facing rock formation. UTM 344800E, 3811602N, 12S	
Figure 13.	Second view of formation from Figure 17. UTM 344862E, 3811745N, 12S	14
Figure 14.	Third view of formation from Figure 17. UTM 344862E, 3811745N, 12S	14
Figure 15.	Millings from mine. UTM 344800E, 3811602N, 12S	15
Figure 16.	Millings pile. UTM 344900E, 384605N, 12S	15
Figure 17.	Millings pile. UTM 344900E, 384605N, 12S	16
Figure 18.	Millings pile. UTM 344900E, 384605N, 12S	
Figure 19.	Southern wash. UTM 345230E, 3811457N, 12S.	17
Figure 20.	Southern wash. UTM 345230E, 3811457N, 12S.	18
Figure 21.	Rock crevice in southern wash. UTM 345059E, 3811230N, 12S	18
Figure 22.	Cattle tank near southern wash. UTM 344776E, 3811342N, 12S	19
Figure 23.	Second view of Figure 31. UTM 344776E, 3811342N, 12S	
Figure 24.	Map of Study Area, photo points, and survey track.	21

INTRODUCTION

Kirkland Mining Company (KMC) is proposing mining activities on lands administered by the Bureau of Land Management (BLM) Hassayampa Field Office in Yavapai County, Arizona. KMC proposes to mine material characterized as Class N High Quality Natural Pozzolan (HQP) from the Capital placer claim and remove a stockpile of screened fines from a previous mining operation within the Kirkland Mine Site. KMC also proposes ancillary activities and facilities associated with the temporary storage and loading for transport of the HQP on privately owned lands adjacent to the Kirkland Mine Site. BLM regulations published in the Code of Federal Regulations (CFR) at 43 CFR part 3809 (BLM 2016), and the BLM's Surface Management Handbook (BLM Handbook H-3809-1, revised September 17, 2012 [BLM 2012]) are applicable to KMC's proposed mining activities.

This report is prepared by Environmental Planning Group, LLC (EPG), in support of Kirkland Mining's mine plan of operations, and is intended to provide the BLM with a description and record of the current conditions on the site and the surrounding vicinity (Figure 24, referred to in this report as the Study Area) with respect to biological resources.

METHODS

EPG reviewed existing information on the potential for any special-status species to occur in the Study Area. EPG performed queries on the U.S. Fish and Wildlife Service Information, Planning, and Conservation (IPaC) online database for species listed under the Endangered Species Act (ESA), the Arizona Game and Fish Department HabiMap online database which searches their Heritage Data Management System, and reviewed BLM's 2017 sensitive species list for Arizona. Species from the BLM sensitive species list identified as potentially occurring in the Phoenix District Office were evaluated for potential presence in Yavapai County, and in the Study Area. Table 1 lists species that were reviewed in further detail for potential presence in the Study Area and the IPaC query report is attached to this document as Appendix A.

One EPG biologist conducted a pedestrian survey of the Study Area on March 30, 2015. The survey focused on identifying and recording observed flora and fauna, as well as examining potential bat habitat in rock crevices. Survey results reflect the general conditions but do not provide complete coverage of the Study Area. The biologist carried a GPS unit to record a track log of the surveyed area. Tracks and photo points for photos used in this document are shown on Figure 24, following the summary of survey results.

The Study Area is located in interior chaparral, with patches of semidesert grassland and riparian vegetative communities (Brown 1982). This report provides descriptions of several subdivisions of the Study Area, where terrain or vegetation changes were likely to result in a change in wildlife and plant species. A complete list of plants observed on the survey is provided in Table 2, following the survey results.

Table 1. Special-status Species that Were Evaluated for Potential Occurrence within the Study Area

BGEPA: Bald and Golden Eagle Protection Act

E: ESA Endangered Species

PT: ESA Proposed Threatened Species

BLMS: BLM Sensitive

NEP: Nonessential Experimental Population

T: ESA Threatened Species

DPS: Distinct Population Segment

PD: Proposed for delisting under the ESA

WSC: Wildlife of Special Concern in Arizona.

Common Name Scientific Name	Status	Critical Habitat	Habitat and Notes	Potential in Study Area
			Mammals	
Black-footed Ferret Mustela nigripes	E (NEP)	NA	Arid plains and grasslands. Strongly associated with prairie dogs.	Study Area is outside known distribution.
Lesser Long-nosed Bat Leptonycteris curasoae yerbabuenae	E (PD)	No	Desert grassland and shrubland up to the oak transition. Roosts in caves, mine tunnels, and occasionally abandoned buildings. Forages for nectar and pollen in cactus flowers.	Study Area is outside known distribution.
Allen's Big-eared Bat Idionycteris phyllotis	BLMS	NA	Ponderosa pine, piñon-juniper woodlands, and riparian habitats dominated by sycamore, cottonwood, and willows. Roosts in caves and abandoned mineshafts. Forages over water for insects.	No suitable habitat in the Study Area.
Arizona Myotis Myotis occultus	BLMS	NA	Ponderosa pine and pine-oak woodlands adjacent to water. Roosts in snags, tree cavities, and crevices in close proximity to water.	No suitable habitat in the Study Area.
Banner-tailed Kangaroo Rat Dipodomys spectabilis	BLMS	NA	Great Basin desertscrub and desert grasslands with scattered shrubs, mesquite, or junipers.	Study Area is outside known distribution.
California Leaf-nosed Bat Macrotus californicus	BLMS; WSC	NA	Sonoran desertscrub. Roosts in mines, caves, and rock shelters. Captures large, flying insects in air.	Study Area is outside known distribution.
Cave Myotis Myotis velifer	BLMS	NA	Desertscrub. Roosts in caves, tunnels, mineshafts, under bridges, and abandoned buildings. Forages above the vegetation canopy.	Yes
Greater Western Mastiff Bat Eumops perotis californicus	BLMS	NA	Sonoran desertscrub, near cliffs in rocky canyons. Roosts in crevices above a vertical drop to launch into flight. Forages for insects at substantial heights over open areas.	Yes
Gunnison's Prairie Dog Cynomys gunnisoni	BLMS	NA	Grassy areas in mountain valleys and plateaus between 6,000 and 12,000 feet in elevation.	Study Area is outside known distribution.
Spotted Bat Euderma maculatum	BLMS; WSC	NA	Various biotic communities including arid desertscrub, riparian, piñon-juniper woodlands, and montane coniferous forests. Roosts in crevices and cracks of cliff faces. Forages over open ground.	Yes
Pale Townsend's Big-eared Bat Corynorhinus townsendii pallescens	BLMS	NA	Desertscrub to coniferous forests. Day roosts in caves, night roosts in abandoned buildings. Hibernates in cold caves, lava tubes, and mines during the winter. Gleans insects from leaves.	Yes

Table 1. Special-status Species that Were Evaluated for Potential Occurrence within the Study Area

BGEPA: Bald and Golden Eagle Protection Act

E: ESA Endangered Species

PT: ESA Proposed Threatened Species

BLMS: BLM Sensitive

NEP: Nonessential Experimental Population

T: ESA Threatened Species

DPS: Distinct Population Segment

PD: Proposed for delisting under the ESA

WSC: Wildlife of Special Concern in Arizona.

Common Name Scientific Name	Status	Critical Habitat	Habitat and Notes	Potential in Study Area
			Birds	
American Peregrine Falcon Falco peregrinus anatum	BLMS; WSC	NA	Nests on cliffs, often forages near water and in open expanses.	Yes
Bald Eagle Haliaeetus leucocephalus	BGEPA; BLMS; WSC	NA	Common in winter along water courses and reservoirs. Typical roost sites are often clumps of mature, deciduous trees in riparian areas protected from human disturbance.	Yes
California Condor Gymnogyps californianus	E; NEP	Yes, outside Study Area	Steep terrain with rock outcroppings, cliffs, and caves. Arizona populations are NEP.	Study Area is outside known distribution.
Desert Purple Martin Progne subis hesperia	BLMS	NA	Sonoran desertscrub. Nests in cavities of Saguaro Cacti.	No suitable habitat in the Study Area.
Ferruginous Hawk Buteo regalis	BLMS; WSC	NA	Arid grasslands and adjacent farmlands. Wintering habitat may include desertscrub.	Yes
Gilded Flicker Colaptes chrysoides	BLMS	NA	Strongly associated with giant cactus forests of Southwest deserts, but also inhabits riparian woodlands dominated by cottonwoods and willows.	No suitable habitat in the Study Area.
Golden Eagle Aquila chrysaetos	BGEPA; BLMS	NA	Open and semi-open habitats within mountainous canyons and grasslands.	Yes
Le Conte's Thrasher Toxostoma lecontei	BLMS	NA	Arid and sparsely vegetated plains dominated by saltbush and creosote bush on sandy ground.	No suitable habitat in the Study Area.
Mexican Spotted Owl Strix occidentalis lucida	Т	Yes, outside Study Area	Mixed-conifer woodlands in shaded canyons.	No suitable habitat in the Study Area.
Northern Goshawk Accipiter gentilis atricapillus	BLMS; WSC	NA	High, forested mountains and plateaus, usually above 6,000 feet in elevation.	Study Area is outside known distribution.
Pinyon Jay Gymnorhinus cyanocephalus	BLMS	NA	Healthy pinyon-juniper woodlands.	No suitable habitat in the Study Area.
Western Burrowing Owl Athene cunicularia hypugaea	BLMS	NA	Prairie grasslands with few scattered shrubs and other open, nearly flat habitats.	Yes
Yellow-billed Cuckoo, Western DPS Coccyzus americanus	Т	Proposed, outside Study Area	Nests in large blocks of mature riparian woodland.	No suitable habitat in the Study Area.

Table 1. Speci	ial-status	Species that We	ere Evaluated for Potential Oc	currence within the Stu	ıdy Area
BGEPA: Bald and Golden Eagle Pro BLMS: BLM Sensitive DPS: Distinct Population Segment	tection Act		gered Species ntial Experimental Population for delisting under the ESA	PT: ESA Proposed Threatener: ESA Threatened Species WSC: Wildlife of Special Co	•
Common Name Scientific Name	Status	Critical Habitat	Habitat and	Notes	Potential in Study Area
Southwestern Willow Flycatcher Empidonax traillii extimus	Е	Yes, outside of Study Area			Study Area is outside known distribution.
			Reptiles		
Northern Mexican Gartersnake Thamnophis eques megalops	Т	Proposed, outside Study Area	Ponds, cienegas, lowland river riparistream gallery forests.	an woodlands, and upland	Study Area is outside known distribution.
Sonora Mud Turtle Kinosternon sonoriense sonoriense	BLMS	NA	Springs, creeks, ponds, and waterhole	es of intermittent streams.	No suitable habitat in the Study Area.
Sonoran Desert Tortoise Gopherus morafkai	BLMS; WSC	NA	NA Rocky, steep slopes and bajadas in paloverde-mixed cacti associations. May use desert washes and valley bottoms.		No suitable habitat in the Study Area.
			Amphibians		
Arizona Toad Anaxyrus microscaphus	BLMS	NA	Central Arizona mountains, in canyo other water sources.	ns and riparian areas or near	Yes
Chiricahua Leopard Frog Lithobates chiricahuensis	Т	Yes, outside Study Area	Cienegas, pools, livestock tanks, lakerivers.	es, reservoirs, streams, and	Study Area is outside known distribution.
Lowland Leopard Frog Lithobates yavapaiensis	BLMS	NA	Rivers, beaver ponds, cienegas, lives	tock tanks, and springs.	No suitable habitat in the Study Area.
			Fish		
Colorado Pikeminnow Ptychocheilus Lucius	E; NEP	NA	Relatively swift waters with clean co and Verde River drainages.	bble bottoms. NEP in Salt	Study Area is outside known distribution.
Desert Pupfish Cyprinodon macularius	Е	Yes, outside Study Area	Shallow waters of springs, small stre	ams, and marshes.	Study Area is outside known distribution.
Desert Sucker Catostomus clarki	BLMS	NA	Rapids and flowing pools of streams	and rivers.	Study Area is outside known distribution.
Gila Chub Gila intermedia	Е	Yes, outside Study Area	Smaller headwater streams, cienegas the Gila River basin.	and springs or marshes of	Study Area is outside known distribution.
Gila Topminnow Poeciliopsis occidentalis	Е	No	Shallow, warm water with moderate vegetation in headwater springs.	currents and dense aquatic	Study Area is outside known distribution.
Gila Trout Oncorhynchus gilae	Т	No	Small, mountain, headwater streams.		Study Area is outside known distribution.

Kirkland Mine Project Biological Resources Survey Report EPG March 2017

known distribution.

Oncorhynchus gilae

Table 1. Special-status species that were Evaluated for I otenhal Occurrence within the Study A	Table 1.	Special-status Species that	Were Evaluated for Potential Occurrence within the Study Ar	ea
---	----------	-----------------------------	---	----

PT: ESA Proposed Threatened Species T: ESA Threatened Species E: ESA Endangered Species
NEP: Nonessential Experimental Population **BGEPA:** Bald and Golden Eagle Protection Act

BLMS: BLM Sensitive

DPS: Distinct Population Segment **PD:** Proposed for delisting under the ESA **WSC:** Wildlife of Special Concern in Arizona.

1		- I	8		
Common Name Scientific Name	Status	Critical Habitat	Habitat and Notes	Potential in Study Area	
Headwater Chub Gila nigra	PT	NA	Cool to warm water in headwater stretches of mid-sized streams in the Gila River basin.	Study Area is outside known distribution.	
Loach Minnow Tiaroga cobitis	Е	Yes, outside Study Area	Turbulent, rocky riffles of mainstream rivers and tributaries.	Study Area is outside known distribution.	
Longfin Dace Agosia chrysogaster	BLMS	NA	Intermittent, hot, low-desert streams to clear and cool brooks at higher elevations.	Study Area is outside known distribution.	
Razorback Sucker Xyrauchen texanus	Е	Yes, outside Study Area	Various habitat types from slow backwaters of large streams to mainstream rivers and reservoirs.	Study Area is outside known distribution.	
Roundtail Chub, Lower Colorado River Basin DPS Gila robusta	PT	NA	Cool to warm water in mid-elevation streams and rivers.	Study Area is outside known distribution.	
Spikedace Meda fulgida	E; WSC	Yes, outside Study Area	Mid-water habitats of runs, pools, and swirling eddies.	Study Area is outside known distribution.	
Sonora Sucker Catostomus insignis	BLMS	NA	Gravelly or rocky pools in streams and rivers.	Study Area is outside known distribution.	
Speckled Dace Rhinichthys osculus	BLMS	NA	Rocky riffles, runs and pools of headwaters, creeks, and small rivers.	Study Area is outside known distribution.	
Woundfin Plagopterus argentissimus	NEP; WSC	NA	Swift, silty streams avoiding clear waters and pools.	Study Area is outside known distribution.	
			Invertebrates		
Monarch Danaus plexippus	BLMS	NA	Migratory, and may also reproduce in Arizona. Dependent on milkweed species.	Yes	
Plants					
Arizona Cliffrose Purshia subintegra	Е	No	Slopes, open basins, and limestone ledges and outcrops. Restricted to nutrient-deficient calcareous soils. Endemic to Burro Creek and near Cottonwood in Yavapai County.	Study Area is outside known distribution.	
Arizona Sonoran Rosewood Vauquelinia californica sonorensis	BLMS	NA	Base of cliffs, along canyon bottoms and on moderate to steep slopes.	Study Area is outside known distribution.	

Table 1. Spec	cial-status	Species that We	ere Evaluated for Potential	Occurrence within the Stu	dy Area
BGEPA: Bald and Golden Eagle Protection Act		E: ESA Endan	gered Species	PT: ESA Proposed Threatene	ed Species
BLMS: BLM Sensitive		NEP: Nonesse	ntial Experimental Population	T: ESA Threatened Species	•
DPS: Distinct Population Segment		PD: Proposed	for delisting under the ESA	WSC: Wildlife of Special Co	oncern in Arizona.
Common Name Scientific Name	Status	Critical Habitat	Habitat a	nd Notes	Potential in Study Area
California Flannelbush Fremontodendron californica	BLMS	NA	Well-drained, rocky hillsides and woodland.	ridges in chaparral and oak/pine	Yes
Giant Sedge Carex spissa var. ultra	BLMS	NA	Moist soils near perennially wet s	prings and streams.	Study Area is outside known distribution.
Murphey Agave Agave murpheyi	BLMS	NA	Benches or alluvial terraces on gedrainages in desertscrub.	entle bajada slopes above major	Study Area is outside known distribution.

FIELD SURVEY RESULTS

ROADWAY IMPROVEMENT AREA

The access road would be improved by repairing the surface of the road and removing vegetation encroaching on the roadway. The road area was surveyed from the vehicle during ingress and egress of the Study Area, but was not surveyed on foot. Vegetation present along the roadway is similar to that along the northern wash, described below.

NORTHERN WASH

This segment is located in the northern part of the Study Area. Survey results reflect the general conditions on this segment but do not provide complete coverage of the segment. Elevations surveyed in the northern wash ranged from approximately 4,050 to 4,100 feet.

Figure 1 represents the relatively level interior chaparral and desert wash present. Dominant plant species include: Sonoran Scrub Oak (*Quercus turbinella*), Hollyleaf Redberry (*Rhamnus ilicifolia*), Alderleaf Mountain Mahogany (*Cercocarpus montanus*), Stansbury Cliffrose (*Purshia stansburiana*), and Broom Snakeweed (*Gutierrezia sarothrae*).



Figure 1. Representative vegetation in northern wash. UTM 344853E, 3812094N, 12S.

PLATEAU

The plateau contains multiple west-facing rock formations as well as patches of exposed tufa bedrock. When examined, no signs of bats were observed in crevices of the rock formations. A semidesert grassland vegetative community dominates the landscape, although sparse junipers (*Juniperus* spp.) exist throughout. Dominant plants include Curly-Mesquite (*Hilaria belangeri*), Broom Snakeweed, Velvet Mesquite (*Prosopis velutina*) and Catclaw Acacia (*Acacia greggii*). The stockpile is close to a monoculture of Stansbury Cliffrose. Elevations surveyed on the plateau ranged from approximately 4,050 to 4,140 feet.



Figure 2. Overlooking the plateau. UTM 344956E, 3811969N, 12S.



Figure 3. Second overview of plateau. UTM 344956E, 3811969N, 12S.



Figure 4. Overview of Study Area. UTM 344956E, 3811969N, 12S.



Figure 5. Plateau overview. UTM 344956E, 3811969N.



Figure 6. Plateau in central Study Area. UTM 345066E, 3811694N, 12S



Figure 7. Vegetation on plateau. UTM 344977E, 3811614N, 12S.



Figure 8. Rock formation. UTM 344977E, 3811614N, 12S.



Figure 9. Plateau. UTM 345066E, 3811694N, 12S.



Figure 10. Rock formation. UTM 344800E, 3811602N, 12S.



Figure 11. Top of rock formation near mine site. UTM 344800E, 3811602N, 12S.



Figure 12. West-facing rock formation. UTM 344800E, 3811602N, 12S.



Figure 13. Second view of formation from Figure 17. UTM 344862E, 3811745N, 12S.



Figure 14. Third view of formation from Figure 17. UTM 344862E, 3811745N, 12S.



Figure 15. Millings from mine. UTM 344800E, 3811602N, 12S.



Figure 16. Millings pile. UTM 344900E, 384605N, 12S.



Figure 17. Millings pile. UTM 344900E, 384605N, 12S.



Figure 18. Millings pile. UTM 344900E, 384605N, 12S.

SOUTHERN WASH

This segment is located at the southern end of the Study Area. Elevations surveyed in the southern wash ranged from approximately 4,040 to 4,100 feet.

Figure 19 through Figure 23 are representative of the relatively level, desert wash riparian community present. Dominant plant species include: Fremont Cottonwood (*Populus fremontii*), Willow (*Salix* sp.), and Stansbury Cliffrose (*Purshia stansburiana*).



Figure 19. Southern wash. UTM 345230E, 3811457N, 12S.



Figure 20. Southern wash. UTM 345230E, 3811457N, 12S.



Figure 21. Rock crevice in southern wash. UTM 345059E, 3811230N, 12S.



Figure 22. Cattle tank near southern wash. UTM 344776E, 3811342N, 12S.



Figure 23. Second view of Figure 31. UTM 344776E, 3811342N, 12S.

SUMMARY

The survey conducted revealed no sign of bats roosting in the Study Area, although rock crevices are present within the rock formations. Each segment (northern wash, plateau, and southern wash) contains semidesert grassland, riparian, and chaparral vegetation communities. On the mine site and millings pile, a monoculture of Stansbery Cliffrose (with few other herbaceous plants) developed following the mine closure. No special-status species were observed during the survey. Table 2 provides lists of common plant species observed in the Study Area.

Several BLM sensitive species listed in Table 1 have some potential to occur in the Study Area, including four species of bats (Cave Myotis, Greater Western Mastiff Bat, Spotted Bat, and Pale Townsend's Big-eared Bat), five species of raptors (Peregrine Falcon, Bald Eagle, Golden Eagle, Ferruginous Hawk, and Burrowing Owl), one amphibian (Arizona Toad), one invertebrate (Monarch), and one plant (California Flannelbush).

The field survey attempted to focus on areas with the highest potential to support bat roosts, and none were found. However, there is potential for some of the cliff and crevice features to support small bat roosts. No larger caves or mine tunnels were observed or expected in the Study Area, as all past mining activity was limited to surface mining.

The Study Area does not contain suitable or appropriate nesting habitat for the Peregrine Falcon, Bald Eagle, Golden Eagle, or Ferruginous Hawk, although these species may migrate through or occasionally forage in the Study Area. Burrowing Owls can use open habitat similar to portions of the Study Area (e.g., Figure 2) if the soil is deep enough for the area to support burrowing rodents and the creation of deep burrows. However, no Burrowing Owls or suitable burrows were observed.

Arizona Toads may be present in Skull Valley Wash and tributary canyons around the edges of the Study Area. No suitable habitat, such as temporary pools, are likely to be present away from these tributaries in the Study Area.

Monarchs are a migratory butterfly, with primary corridors in the Midwest and along the Pacific coast. However, the species migrates through Arizona in smaller numbers and is recorded reproducing in Arizona (Morris et al. 2015). Monarchs are dependent on many species of milkweed plants as hosts for their larvae. No milkweed plants were observed during the survey of the Study Area, and milkweeds would be uncommon in the interior chaparral and semidesert grassland vegetation present in the Study Area.

The California Flannelbush occurs in interior chaparral and has been recorded from southern Yavapai County, but the species was not observed in the Study Area.

No ESA-listed species are present in the Study Area. Although several BLM sensitive species could occasionally occur in the Study Area, highly suitable, preferred habitat is not present for any of these species, with the exception of the potential for Arizona Toads to be present in canyons and washes near the Study Area.

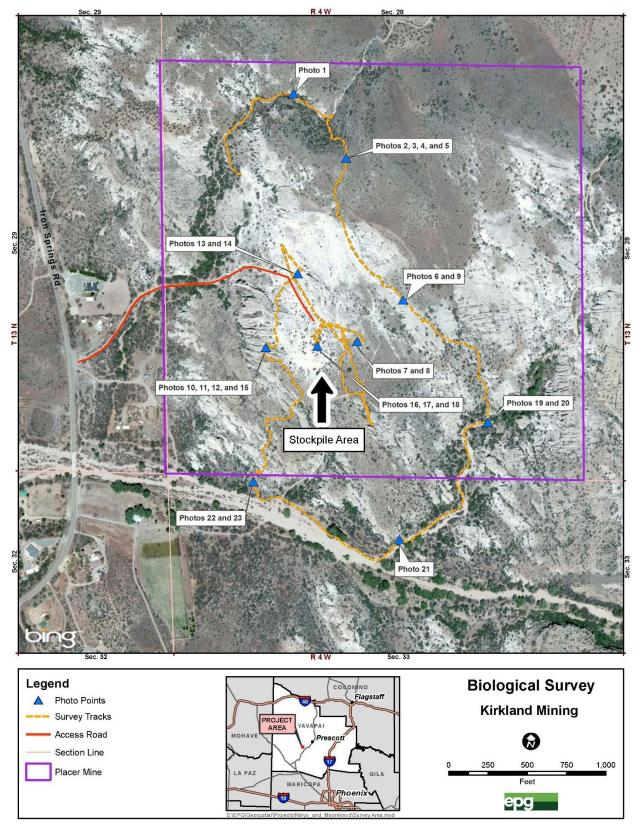


Figure 24. Map of Study Area, photo points, and survey track.

	Species Observed while Surveying for the and Mine Project
Common Name	F:1
Scientific Name	Family
Banana Yucca	
Yucca baccata	Agavaceae
Broom Snakeweed	
Gutierrezia sarothrae	Asteraceae
Button Brittlebush	A. (
Encelia frutescens	Asteraceae
Brittlebush	Astamasasa
Encelia farinosa	Asteraceae
Desertbroom	Astaragasa
Baccharis sarothroides	Asteraceae
Spreading Fleabane	Asteraceae
Erigeron divergens	Asiciactat
Algerita	Berberidaceae
Mahonia trifoliata	Beroeridaceae
Combseed	Boraginaceae
Pectocarya sp.	Boluginaceae
Cryptantha	Boraginaceae
Cryptantha sp.	Boruginaceae
Mustard	Brassicaceae
Brassica sp.	
Pepperweed	Brassicaceae
Lepidium sp.	
Cactus Apple	Cactaceae
Opuntia engelmannii Christmas Cactus	
	Cactaceae
Leptocaulis cylindropuntia	
Kingcup Cactus Echinocereus triglochidiatus	Cactaceae
Crucifixion Thorn	
Canotia holacantha	Celastraceae
Prickly Russian Thistle	
Salsola tragus	Chenopodiaceae
Juniper	
Juniperus sp.	Cupressaceae
Alfalfa	
Medicago sp.	Fabaceae
Catclaw acacia	
Acacia greggii	Fabaceae
Catclaw Mimosa	
Mimosa aculeaticarpa	Fabaceae
Coues' Cassia	F.1
Senna covesii	Fabaceae
Foothill Deervetch	F.1
Lotus humistratus	Fabaceae
Lupine	Echococc
Lupinus sp.	Fabaceae


	t Species Observed while Surveying for the cland Mine Project
Common Name	Family
Scientific Name	ranniy
Milkvetch	Tohoooo
Astragalus sp.	Fabaceae
Velvet Mesquite	Fabaceae
Prosopis velutina	rabaceae
Whitethorn Acacia	Fabaceae
Acacia constricta	rabaceae
Sonoran Scrub Oak	Fagaceae
Querccus turbinella	Tagaccac
Wright's Silktassel	Garryaceae
Garrya wrightii	Gurryuccuc
Redstem Stork's Bill	Geraniaceae
Erodium cicutarium	Columbono
Phacelia	Hydrophyllaceae
Phacelia sp.	11/01/04/11/11/04/04
Bluedicks	Liliaceae
Dichelostemma capitatum	
Sacahuista	Liliaceae
Nolina microcarpa	
Desert Globemallow	Malvaceae
Sphaeralcea ambigua	
Stretchberry	Oleaceae
Forestiera pubescens var. pubescens Plantain	
	Plantaginaceae
Plantago sp. Blue Grama	
	Poaceae
Bouteloua gracilis Curly-Mesquite	
Hilaria belangeri	Poaceae
Low Woollygrass	
Dasyochloa pulchella	Poaceae
Mutton Bluegrass	
Poa fendleriana	Poaceae
Red Brome	
Bromus rubens	Poaceae
Threeawn	
Aristida sp.	Poaceae
Bastardsage	
Eriogonum wrightii	Polygonaceae
Buckwheat	D 1
Eriogonum Sp.	Polygonaceae
Desert Trumpet	Deliverse
Eriogonum inflatum	Polygonaceae
Dock	Delverances
Rumex Sp.	Polygonaceae
Desert Ceanothus	Dhammaaaa
Ceanothus greggii	Rhamnaceae
Hollyleaf Redberry	Dhampagaga
Rhamnus ilicifolia	Rhamnaceae

	ecies Observed while Surveying for the I Mine Project
Common Name Scientific Name	Family
Alderleaf Mountain Mahogany Cercocarpus montanus	Rosaceae
Stansbury Cliffrose Purshia stansburiana	Rosaceae
Fremont Cottonwood Populus fremontii	Salicaceae
Willow Salix sp.	Salicaceae
Florida Hopbush Dodonaea viscosa	Sapindaceae
Northwestern Indian Paintbrush Castilleja angustifolia	Scrophulariaceae
Nightshade Solanum sp.	Solanaceae
Southwestern Mock Vervain Glandularia gooddingii	Verbenaceae
Mistletoe Phoradendron sp.	Viscaceae

REFERENCES

Brown, D. E. 1982. Desert Plants: Biotic Communities of the American Southwest-United States and Mexico. The University of Arizona for Boyce Thompson Southwestern Arboretum, Superior, Arizona. 342 pp.

Morris, G.M., C. Kline, and S.M. Morris. 2015. Status of *Danaus plexippus* population in Arizona. Journal of the Lepidopterists' Society 69 (2): 91-107.



IPaC Information for Planning and Consultation U.S. Fish & Wildlife Service

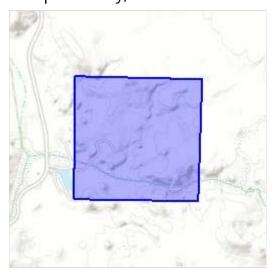
IPaC resource list

This report is an automatically generated list of species and other resources such as critical habitat (collectively referred to as trust resources) under the U.S. Fish and Wildlife Service's (USFWS) jurisdiction that are known or expected to be on or near the project area referenced below. The list may also include trust resources that occur outside of the project area, but that could potentially be directly or indirectly affected by activities in the project area. However, determining the likelihood and extent of effects a project may have on trust resources typically requires gathering additional site-specific (e.g., vegetation/species surveys) and project-specific (e.g., magnitude and timing of proposed activities) information.

Below is a summary of the project information you provided and contact information for the USFWS office(s) with jurisdiction in the defined project area. Please read the introduction to each section that follows (Endangered Species, Migratory Birds, USFWS Facilities, and NWI Wetlands) for additional information applicable to the trust resources addressed in that section.

Location

Yavapai County, Arizona



Local office

Arizona Ecological Services Field Office

(602) 242-0210

(602) 242-2513

9828 North 31st Ave

#c3

Phoenix, AZ 85051-2517

http://www.fws.gov/southwest/es/arizona/

http://www.fws.gov/southwest/es/EndangeredSpecies_Main.html

Endangered species

This resource list is for informational purposes only and does not constitute an analysis of project level impacts.

The primary information used to generate this list is the known or expected range of each species. Additional areas of influence (AOI) for species are also considered. An AOI includes areas outside of the species range if the species could be indirectly affected by activities in that area (e.g., placing a dam upstream of a fish population, even if that fish does not occur at the dam site, may indirectly impact the species by reducing or eliminating water flow downstream). Because species can move, and site conditions can change, the species on this list are not guaranteed to be found on or near the project area. To fully determine any potential effects to species, additional site-specific and project-specific information is often required.

Section 7 of the Endangered Species Act **requires** Federal agencies to "request of the Secretary information whether any species which is listed or proposed to be listed may be present in the area of such proposed action" for any project that is conducted, permitted, funded, or licensed by any Federal agency. A letter from the local office and a species list which fulfills this requirement can **only** be obtained by requesting an official species list from either the Regulatory Review section in IPaC (see directions below) or from the local field office directly.

For project evaluations that require USFWS concurrence/review, please return to the IPaC website and request an official species list by doing the following:

- 1. Draw the project location and click CONTINUE.
- 2. Click DEFINE PROJECT.
- 3. Log in (if directed to do so).
- 4. Provide a name and description for your project.
- 5. Click REQUEST SPECIES LIST.

Listed species¹ are managed by the <u>Endangered Species Program</u> of the U.S. Fish and Wildlife Service.

IPaC: Explore Location

1. Species listed under the Endangered Species Act are threatened or endangered; IPaC also shows species that are candidates, or proposed, for listing. See the <u>listing status</u> page for more information.

The following species are potentially affected by activities in this location:

Birds

NAME **STATUS** Mexican Spotted Owl Strix occidentalis lucida Threatened There is a **final** critical habitat designated for this species. Your location is outside the designated critical habitat. https://ecos.fws.gov/ecp/species/8196 Yellow-billed Cuckoo Coccyzus americanus Threatened There is a proposed critical habitat for this species. Your location is outside the proposed critical habitat. https://ecos.fws.gov/ecp/species/3911

Fishes

NAMF **STATUS**

Headwater Chub Gila nigra

No critical habitat has been designated for this species. https://ecos.fws.gov/ecp/species/1373

Roundtail Chub Gila robus

onsultatio et e No critical habitat has been designated for this species. https://ecos.fws.gov/ecp/species/2782

Proposed Threatened

Proposed Threatened

Reptiles

NAME **STATUS**

Northern Mexican Gartersnake Thamnophis eques megalops

There is a **proposed** <u>critical habitat</u> for this species. Your location is outside the proposed critical habitat. https://ecos.fws.gov/ecp/species/7655

Threatened

Critical habitats

Potential effects to critical habitat(s) in this location must be analyzed along with the endangered species themselves.

THERE ARE NO CRITICAL HABITATS AT THIS LOCATION.

Migratory birds

Certain birds are protected under the Migratory Bird Treaty Act¹ and the Bald and Golden Eagle Protection Act².

Any activity that results in the take (to harass, harm, pursue, hunt, shoot, wound, kill, trap, capture, or collect, or to attempt to engage in any such conduct) of migratory birds or eagles is prohibited unless authorized by the U.S. Fish and Wildlife Service³. There are no provisions for allowing the take of migratory birds that are unintentionally killed or injured.

Any person or organization who plans or conducts activities that may result in the take of migratory birds is responsible for complying with the appropriate regulations and implementing appropriate conservation measures.

- 1. The Migratory Birds Treaty Act of 1918.
- The <u>Bald and Golden Eagle Protection Act</u> of 1940.
- 3. 50 C.F.R. Sec. 10.12 and 16 U.S.C. Sec. 668(a)

Additional information can be found using the following links:

- Birds of Conservation Concern http://www.fws.gov/birds/management/managed-species/
 - birds-of-conservation-concern.php
- Conservation measures for birds-http://www.fws.gov/birds/management/project-assessment-tools-and-guidance/conservation-measures.php
- Year-round bird occurrence data http://www.birdscanada.org/birdmon/default/datasummaries.jsp

The migratory birds species listed below are species of particular conservation concern (e.g. <u>Birds of Conservation Concern</u>) that may be potentially affected by activities in this location. It is not a list of every bird species you may find in this location, nor a guarantee that all of the bird species on this list will be found on or near this location. Although it is important to try to avoid and minimize impacts to all birds, special attention should be made to avoid and minimize impacts to birds of priority concern. To view available data on other bird species that may occur in your project area, please visit the <u>AKN Histogram</u>

<u>Tools</u> and <u>Other Bird Data Resources</u>. To fully determine any potential effects to species, additional site-specific and project-specific information is often required.

NAME	SEASON(S)
Bald Eagle Haliaeetus leucocephalus https://ecos.fws.gov/ecp/species/1626	Wintering
Bell's Vireo Vireo bellii https://ecos.fws.gov/ecp/species/9507	Breeding
Bendire's Thrasher Toxostoma bendirei https://ecos.fws.gov/ecp/species/9435	Breeding
Black-chinned Sparrow Spizella atrogularis https://ecos.fws.gov/ecp/species/9447	Breeding
Brewer's Sparrow Spizella breweri https://ecos.fws.gov/ecp/species/9291	Wintering
Burrowing Owl Athene cunicularia https://ecos.fws.gov/ecp/species/9737	Year-round
Common Black-hawk Buteogallus anthracinus	Breeding
Costa's Hummingbird Calypte costae https://ecos.fws.gov/ecp/species/9470	Breeding
Elf Owl Micrathene whitneyi https://ecos.fws.gov/ecp/species/9085	Breeding
Flammulated Owl Otus flammeolus https://ecos.fws.gov/ecp/species/7728	Breeding
Fox Sparrow Passerella iliaca	Wintering
Gila Woodpecker Melanerpes uropygialis https://ecos.fws.gov/ecp/species/5960	Year-round

Golden Eagle Aquila chrysaetos https://ecos.fws.gov/ecp/species/1680	Year-round
Gray Vireo Vireo vicinior https://ecos.fws.gov/ecp/species/8680	Breeding
Lawrence's Goldfinch Carduelis lawrencei https://ecos.fws.gov/ecp/species/9464	Year-round
Le Conte's Thrasher toxostoma lecontei https://ecos.fws.gov/ecp/species/8969	Year-round
Loggerhead Shrike Lanius ludovicianus https://ecos.fws.gov/ecp/species/8833	Year-round
Lucy's Warbler Vermivora luciae https://ecos.fws.gov/ecp/species/6626	Breeding
Peregrine Falcon Falco peregrinus https://ecos.fws.gov/ecp/species/8831	Year-round
Pinyon Jay Gymnorhinus cyanocephalus https://ecos.fws.gov/ecp/species/9420	Year-round
Prairie Falcon Falco mexicanus https://ecos.fws.gov/ecp/species/4736 Red-faced Warbler Cardellina rubrifrons Rufous-crowned Sparrow Aimophila ruficeps	Year-round
Red-faced Warbler Cardellina rubrifrons	Breeding
Rufous-crowned Sparrow Aimophila ruficeps https://ecos.fws.gov/ecp/species/9718	Year-round
Short-eared Owl Asio flammeus https://ecos.fws.gov/ecp/species/9295	Wintering
Sonoran Yellow Warbler Dendroica petechia ssp. sonorana https://ecos.fws.gov/ecp/species/2893	Breeding

Swainson's Hawk Buteo swainsoni

https://ecos.fws.gov/ecp/species/1098

Breeding

Western Grebe aechmophorus occidentalis

https://ecos.fws.gov/ecp/species/6743

Breeding

Williamson's Sapsucker Sphyrapicus thyroideus

https://ecos.fws.gov/ecp/species/8832

Wintering

Willow Flycatcher Empidonax traillii

https://ecos.fws.gov/ecp/species/3482

Breeding

What does IPaC use to generate the list of migratory bird species potentially occurring in my specified location?

Landbirds:

Migratory birds that are displayed on the IPaC species list are based on ranges in the latest edition of the National Geographic Guide, Birds of North America (6th Edition, 2011 by Jon L. Dunn, and Jonathan Alderfer). Although these ranges are coarse in nature, a number of U.S. Fish and Wildlife Service migratory bird biologists agree that these maps are some of the best range maps to date. These ranges were clipped to a specific Bird Conservation Region (BCR) or USFWS Region/Regions, if it was indicated in the 2008 list of Birds of Conservation Concern (BCC) that a species was a BCC species only in a particular Region/Regions. Additional modifications have been made to some ranges based on more local or refined range information and/or information provided by U.S. Fish and Wildlife Service biologists with species expertise. All migratory birds that show in areas on land in IPaC are those that appear in the 2008 Birds of Conservation Concern report.

Atlantic Seabirds:

Ranges in IPaC for birds off the Atlantic coast are derived from species distribution models developed by the National Oceanic and Atmospheric Association (NOAA) National Centers for Coastal Ocean Science (NCCOS) using the best available seabird survey data for the offshore Atlantic Coastal region to date. NOAANCCOS assisted USFWS in developing seasonal species ranges from their models for specific use in IPaC. Some of these birds are not BCC species but were of interest for inclusion because they may occur in high abundance off the coast at different times throughout the year, which potentially makes them more susceptible to certain types of development and activities taking place in that area. For more refined details about the abundance and richness of bird species within your project area off the Atlantic Coast, see the Northeast Ocean Data Portal. The Portal also offers data and information about other types of taxa that may be helpful in your project review.

About the NOAANCCOS models: the models were developed as part of the NOAANCCOS project: Integrative Statistical Modeling and Predictive Mapping of Marine Bird Distributions and Abundance on the Atlantic Outer Continental Shelf. The models resulting from this project are being used in a number of decision-support/mapping products in order to help guide decision-making on activities off the Atlantic Coast with the goal of reducing impacts to migratory birds. One such product is the Northeast Ocean Data Portal, which can be used to explore details about the relative occurrence and abundance

IPaC: Explore Location

of bird species in a particular area off the Atlantic Coast.

All migratory bird range maps within IPaC are continuously being updated as new and better information becomes available.

Can I get additional information about the levels of occurrence in my project area of specific birds or groups of birds listed in IPaC?

Landbirds:

The Avian Knowledge Network (AKN) provides a tool currently called the "Histogram Tool", which draws from the data within the AKN (latest, survey, point count, citizen science datasets) to create a view of relative abundance of species within a particular location over the course of the year. The results of the tool depict the frequency of detection of a species in survey events, averaged between multiple datasets within AKN in a particular week of the year. You may access the histogram tools through the Migratory Bird Programs AKN Histogram Tools webpage.

The tool is currently available for 4 regions (California, Northeast U.S., Southeast U.S. and Midwest), which encompasses the following 32 states: Alabama, Arkansas, California, Connecticut, Delaware, Florida, Georgia, Illinois, Indiana, Iowa, Kentucky, Louisiana, Maine, Maryland, Massachusetts, Michigan, Minnesota, Mississippi, Missouri, New Hampshire, New Jersey, New York, North, Carolina, Ohio, Pennsylvania, Rhode Island, South Carolina, Tennessee, Vermont, Virginia, West Virginia, and Wisconsin.

In the near future, there are plans to expand this tool nationwide within the AKN, and allow the graphs produced to appear with the list of trust resources generated by IPaC, providing you with an additional level of detail about the level of occurrence of the species of particular concern potentially occurring in your project area throughout the course of the year.

Atlantic Seabirds:

For additional details about the relative occurrence and abundance of both individual bird species and groups of bird species within your project area off the Atlantic Coast, please visit the Northeast Ocean Data Portal. The Portal also offers data and information about other taxa besides birds that may be helpful to you in your project review. Alternately, you may download the bird model results files underlying the portal maps through the NOAANCCOS Integrative Statistical Modeling and Predictive Mapping of Marine Bird Distributions and Abundance on the Atlantic Outer Continental Shelf project Facilities Consum



Wildlife refuges and fish hatcheries

REFUGE AND FISH HATCHERY INFORMATION IS NOT AVAILABLE AT THIS TIME

3/29/2017 4:50 PM 8 of 10

IPaC: Explore Location

Wetlands in the National Wetlands Inventory

Impacts to <u>NWI wetlands</u> and other aquatic habitats may be subject to regulation under Section 404 of the Clean Water Act, or other State/Federal statutes.

For more information please contact the Regulatory Program of the local <u>U.S. Army Corps</u> of <u>Engineers District</u>.

THERE ARE NO KNOWN WETLANDS AT THIS LOCATION.

Data limitations

The Service's objective of mapping wetlands and deepwater habitats is to produce reconnaissance level information on the location, type and size of these resources. The maps are prepared from the analysis of high altitude imagery. Wetlands are identified based on vegetation, visible hydrology and geography. A margin of error is inherent in the use of imagery; thus, detailed on-the-ground inspection of any particular site may result in revision of the wetland boundaries or classification established through image analysis.

The accuracy of image interpretation depends on the quality of the imagery, the experience of the image analysts, the amount and quality of the collateral data and the amount of ground truth verification work conducted. Metadata should be consulted to determine the date of the source imagery used and any mapping problems.

Wetlands or other mapped features may have changed since the date of the imagery or field work. There may be occasional differences in polygon boundaries or classifications between the information depicted on the map and the actual conditions on site.

ion

Data exclusions

Certain wetland habitats are excluded from the National mapping program because of the limitations of aerial imagery as the primary data source used to detect wetlands. These habitats include seagrasses or submerged aquatic vegetation that are found in the intertidal and subtidal zones of estuaries and nearshore coastal waters. Some deepwater reef communities (coral or tuberficid worm reefs) have also been excluded from the inventory. These habitats, because of their depth, go undetected by aerial imagery.

Data precautions

Federal, state, and local regulatory agencies with jurisdiction over wetlands may define and describe wetlands in a different manner than that used in this inventory. There is no attempt, in either the design or products of this inventory, to define the limits of proprietary jurisdiction of any Federal, state, or local government or to establish the geographical scope of the regulatory programs of government agencies. Persons intending to engage in activities involving modifications within or adjacent to wetland areas should seek the advice of appropriate federal, state, or local agencies concerning specified agency

regulatory programs and proprietary jurisdictions that may affect such activities.

Not for Not for consultation