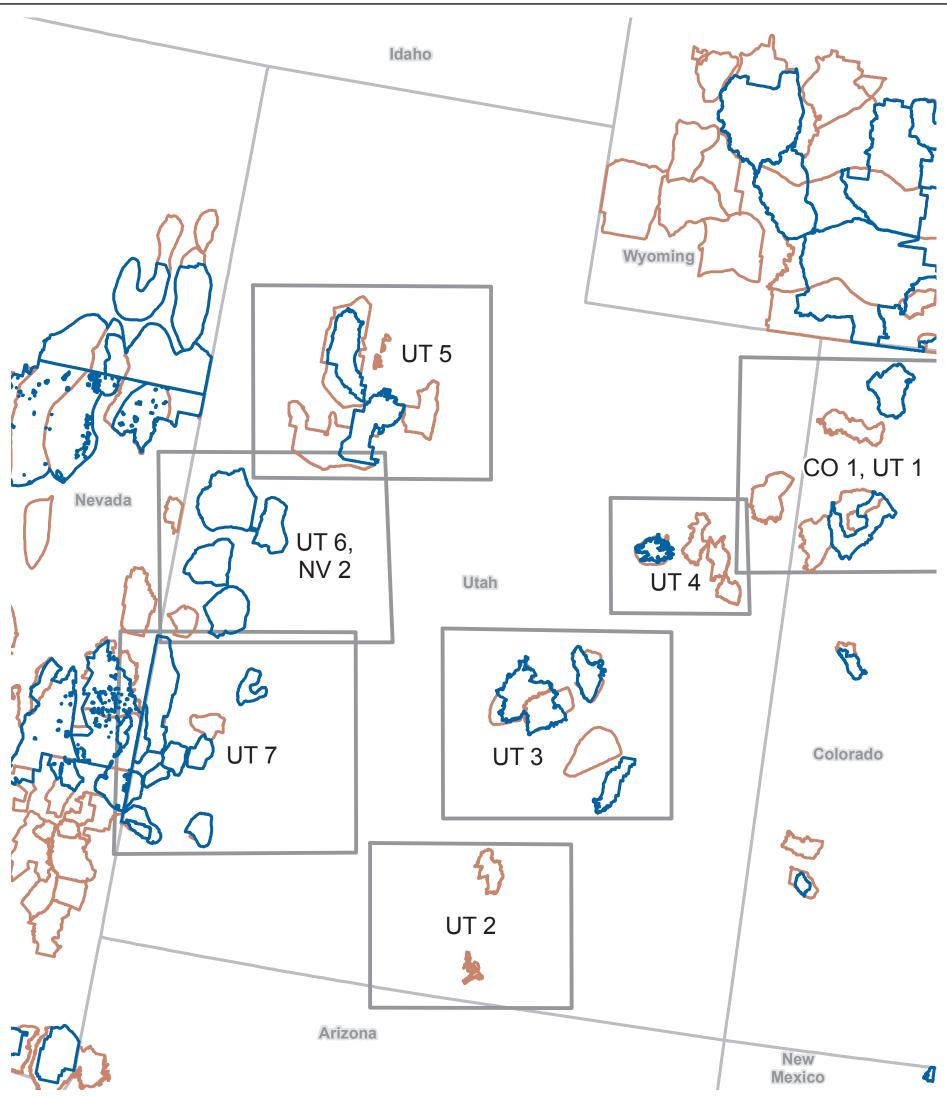
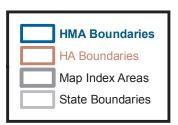
HA and HMA Index Map Utah







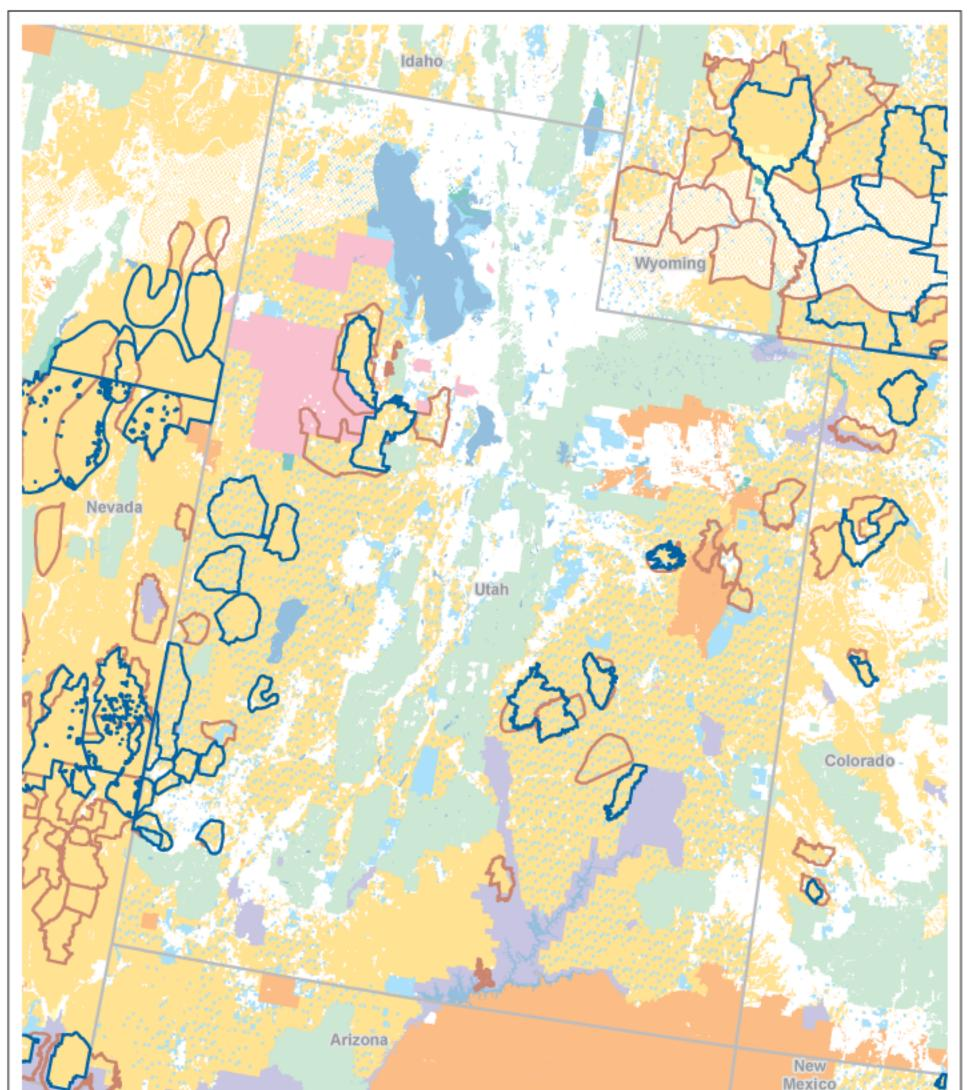


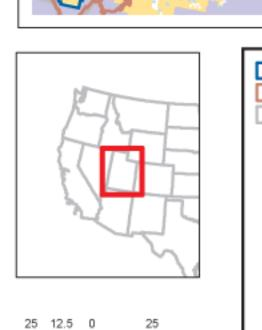
No warranty is made by the Bureau of Land Management as to the accuracy, reliability or completeness of these data for individual use or aggregate use with other data.



April 3, 2011

HA and HMA Overview Map Utah





Miles



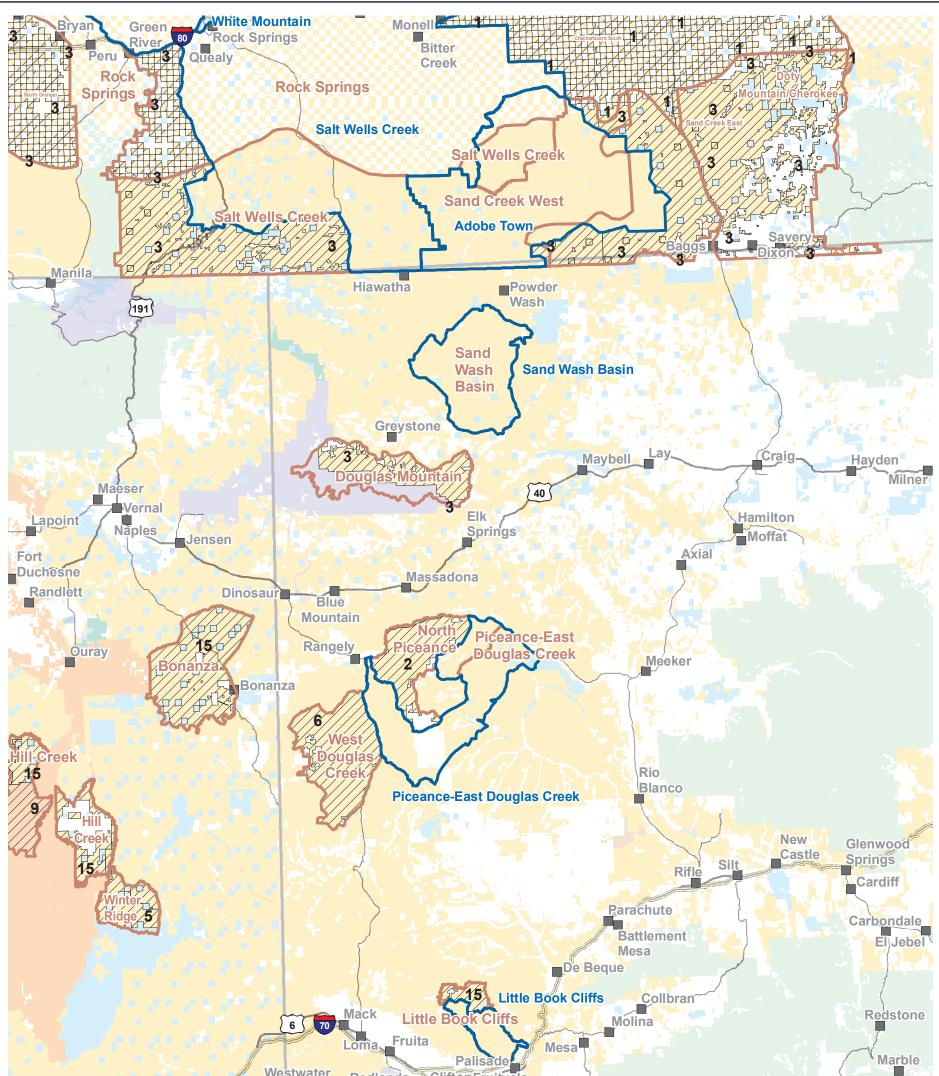




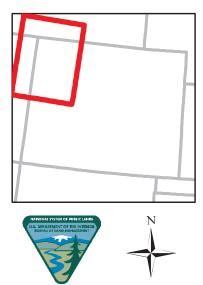
No warranty is made by the Bureau of Land Management as to the accuracy, reliability or completeness of these data for individual use or aggregate use with other data.

Mexico

Herd Areas and Herd Management Areas Colorado, Utah CO Index Map 1, UT Index Map 1




Westwater Redlands Clifton Fruitvale



Miles

10



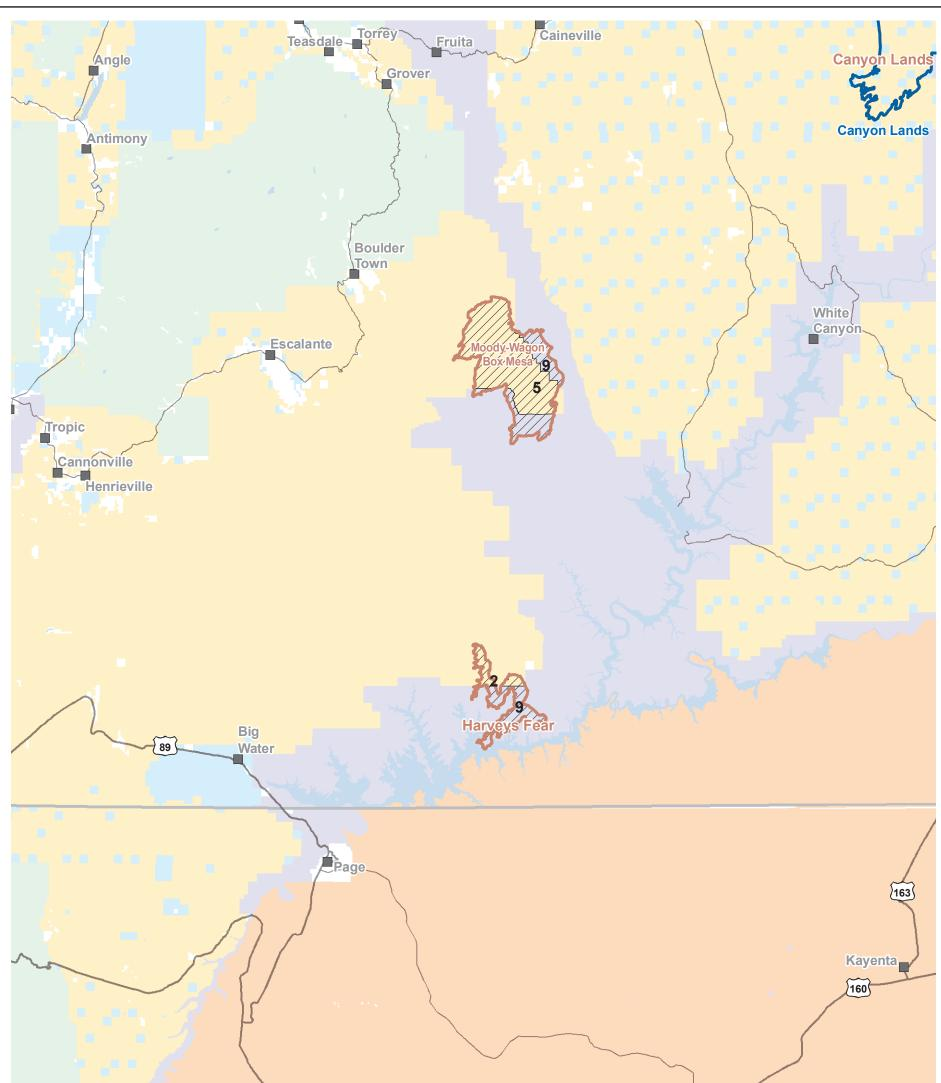
Primary Reasons BLM Acres Are Not Being Managed for Wild Horses or Burros

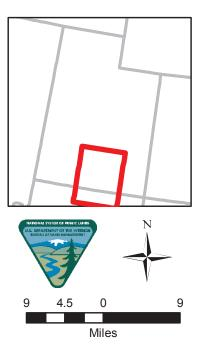
- 1 Land Status-significant portion of HA is not owned or controlled by BLM.
- 2 Water not owned or controlled by BLM and/or not available within the HA.
- 3 Reasons 1 and 2 combined.
- 4 Land exchanges-BLM acreage transferred to private or state ownship.
- 5 Critical habitat absent not controlled (eg. winter range, summer range).
- 6 Not feasible (eg, horses won't stay in HA, multiple fences, etc.)
- 7 Herd size too small.
- 8 Claimed animals-all animals determined to be private property.
 Federal Legislation transferred BLM land to the Forest Service, Park Service, or other
 9 agencies.
- 10 Resource conflicts (eg; T&E species, NCA, wilderness, etc.).
- 11 Court decision.
- 12 Urban expansion.
- 13 Unsuitable habitat (unproductive land inadequate forage).
- 14 Habitat fragmented by fences (highway; pasture/boundary).
- 15 Other reasons (eg. Department of Defense withdrawals, etc.).
- 00 No animals present at time of passage of the Act.

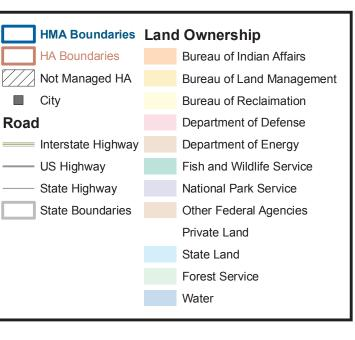
No warranty is made by the Bureau of Land Management as to the accuracy, reliability or completeness of these data for individual use or aggregate use with other data.

May 18, 2011

Herd Areas and Herd Management Areas Utah UT Index Map 2



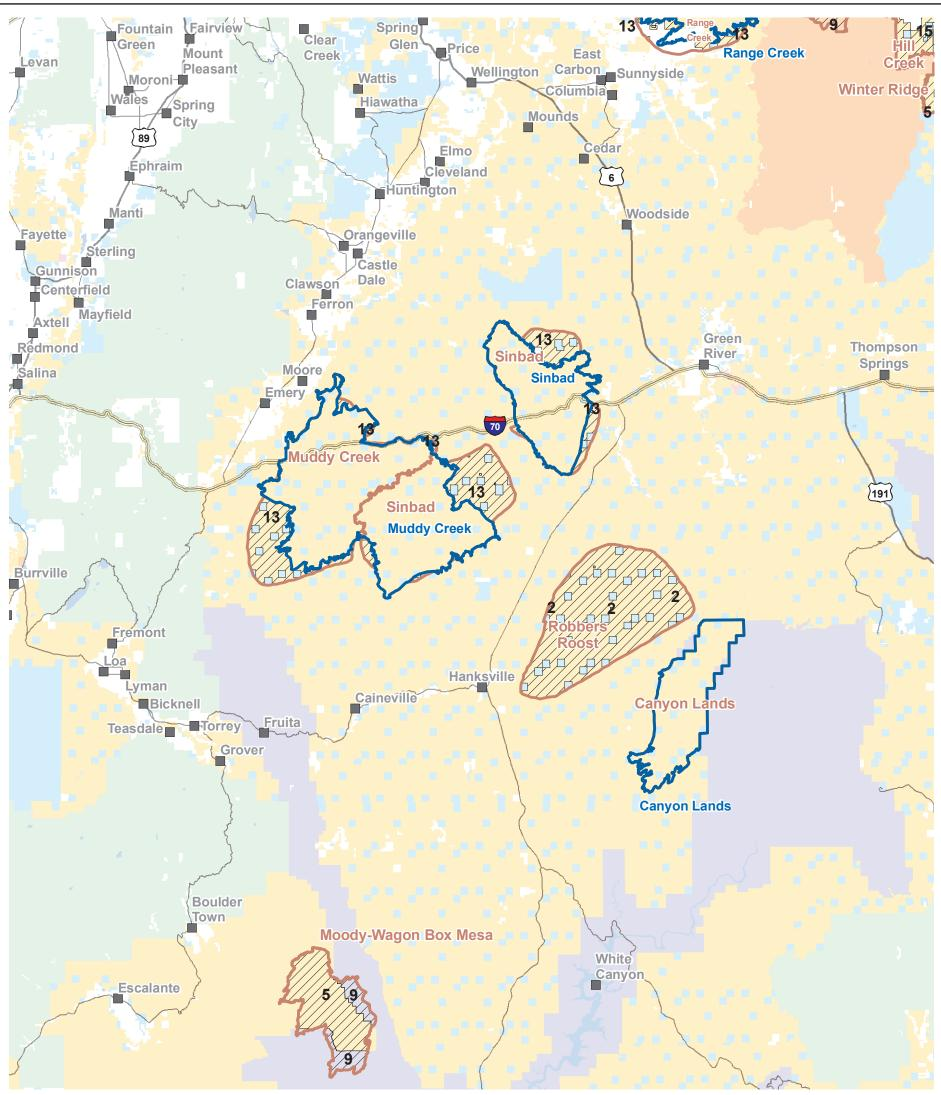





Primary Reasons BLM Acres Are Not Being Managed for Wild Horses or Burros

- 1 Land Status-significant portion of HA is not owned or controlled by BLM.
- 2 Water not owned or controlled by BLM and/or not available within the HA.
- 3 Reasons 1 and 2 combined.
- 4 Land exchanges-BLM acreage transferred to private or state ownship.
- 5 Critical habitat absent not controlled (eg. winter range, summer range).
- 6 Not feasible (eg, horses won't stay in HA, multiple fences, etc.)
- 7 Herd size too small.
- 8 Claimed animals-all animals determined to be private property.
 Federal Legislation transferred BLM land to the Forest Service, Park Service, or other
 9 agencies.
- 10 Resource conflicts (eg; T&E species, NCA, wilderness, etc.).
- 11 Court decision.
- 12 Urban expansion.
- 13 Unsuitable habitat (unproductive land inadequate forage).
- 14 Habitat fragmented by fences (highway; pasture/boundary).
- 15 Other reasons (eg. Department of Defense withdrawals, etc.).
- 00 No animals present at time of passage of the Act.

Herd Areas and Herd Management Areas Utah UT Index Map 3



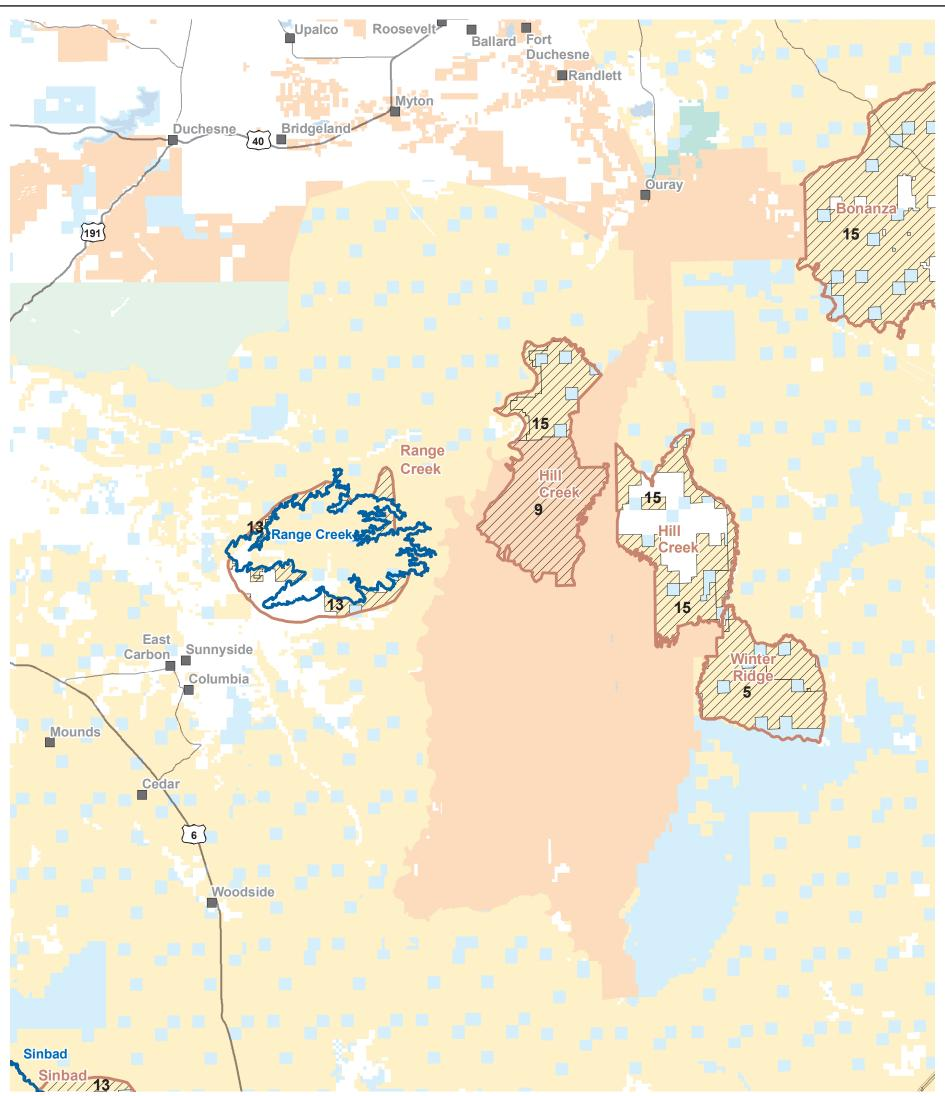


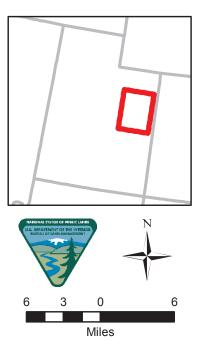
HMA Boundaries	Land	l Ownership
HA Boundaries		Bureau of Indian Affairs
Not Managed HA		Bureau of Land Management
City		Bureau of Reclaimation
Road		Department of Defense
Interstate Highway		Department of Energy
US Highway		Fish and Wildlife Service
—— State Highway		National Park Service
State Boundaries		Other Federal Agencies
		Private Land
		State Land
		Forest Service
		Water

Primary Reasons BLM Acres Are Not Being Managed for Wild Horses or Burros

- 1 Land Status-significant portion of HA is not owned or controlled by BLM.
- 2 Water not owned or controlled by BLM and/or not available within the HA.
- Reasons 1 and 2 combined. 3
- 4 Land exchanges-BLM acreage transferred to private or state ownship.
- 5 Critical habitat absent not controlled (eg. winter range, summer range).
- 6 Not feasible (eg, horses won't stay in HA, multiple fences, etc.)
- 7 Herd size too small.
- 8 Claimed animals-all animals determined to be private property. Federal Legislation - transferred BLM land to the Forest Service, Park Service, or other 9 agencies.
- 10 Resource conflicts (eg; T&E species, NCA, wilderness, etc.).
- 11 Court decision.
- 12 Urban expansion.
- 13 Unsuitable habitat (unproductive land inadequate forage).
- 14 Habitat fragmented by fences (highway; pasture/boundary).
- 15 Other reasons (eg. Department of Defense withdrawals, etc.).
- 00 No animals present at time of passage of the Act.

Herd Areas and Herd Management Areas Utah UT Index Map 4



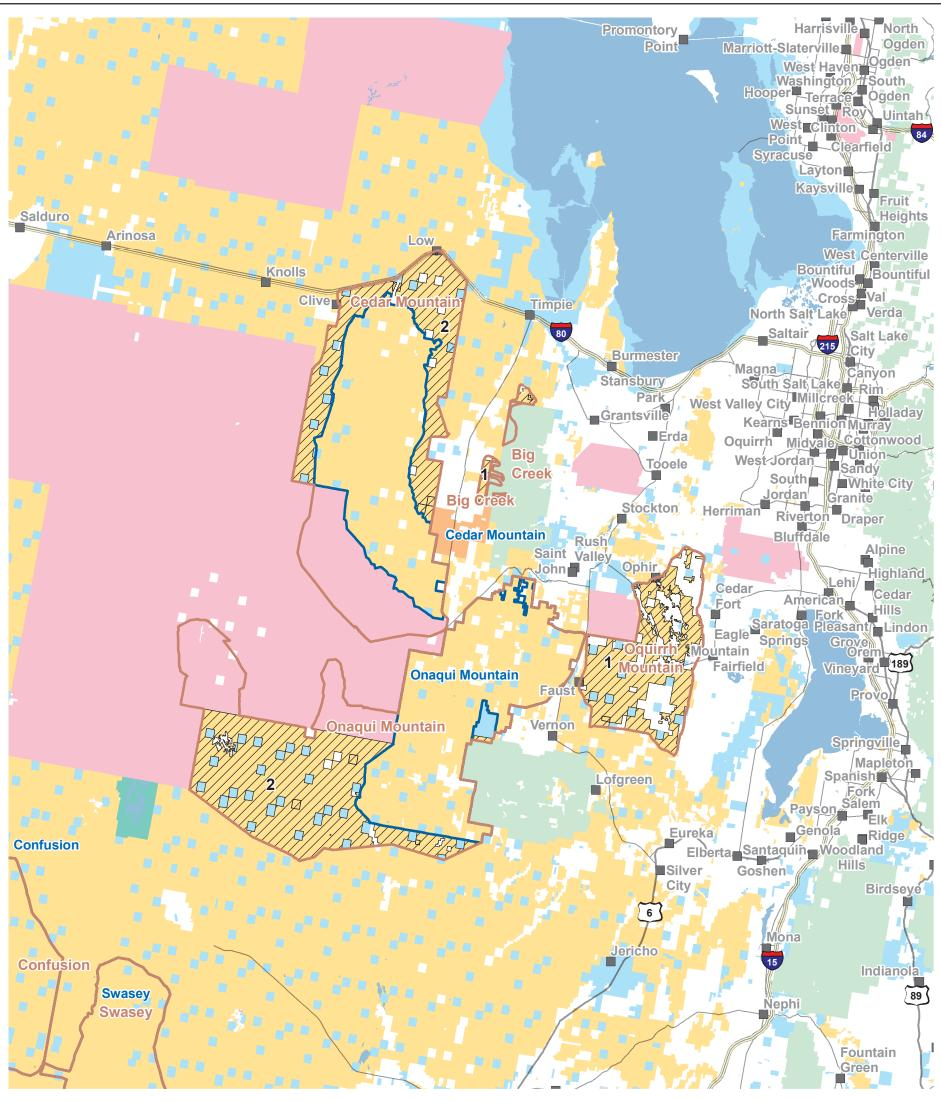


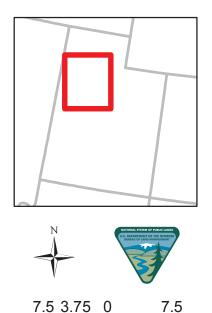
HMA Boundaries	Land	Ownership
HA Boundaries		Bureau of Indian Affairs
Not Managed HA		Bureau of Land Management
City		Bureau of Reclaimation
Road		Department of Defense
Interstate Highway		Department of Energy
US Highway		Fish and Wildlife Service
—— State Highway		National Park Service
State Boundaries		Other Federal Agencies
		Private Land
		State Land
		Forest Service
		Water

Primary Reasons BLM Acres Are Not Being Managed for Wild Horses or Burros

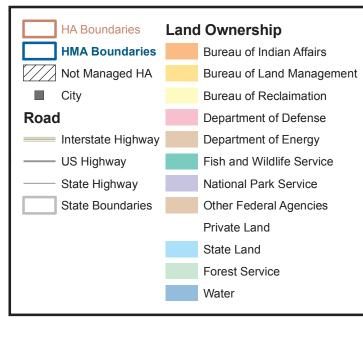
- 1 Land Status-significant portion of HA is not owned or controlled by BLM.
- 2 Water not owned or controlled by BLM and/or not available within the HA.
- 3 Reasons 1 and 2 combined.
- 4 Land exchanges-BLM acreage transferred to private or state ownship.
- 5 Critical habitat absent not controlled (eg. winter range, summer range).
- 6 Not feasible (eg, horses won't stay in HA, multiple fences, etc.)
- 7 Herd size too small.
- 8 Claimed animals-all animals determined to be private property. Federal Legislation - transferred BLM land to the Forest Service, Park Service, or other 9 agencies.
- 10 Resource conflicts (eg; T&E species, NCA, wilderness, etc.).
- 11 Court decision.
- 12 Urban expansion.
- 13 Unsuitable habitat (unproductive land inadequate forage).
- 14 Habitat fragmented by fences (highway; pasture/boundary).
- 15 Other reasons (eg. Department of Defense withdrawals, etc.).
- 00 No animals present at time of passage of the Act.

Herd Areas and Herd Management Areas Utah UT Index Map 5





Miles



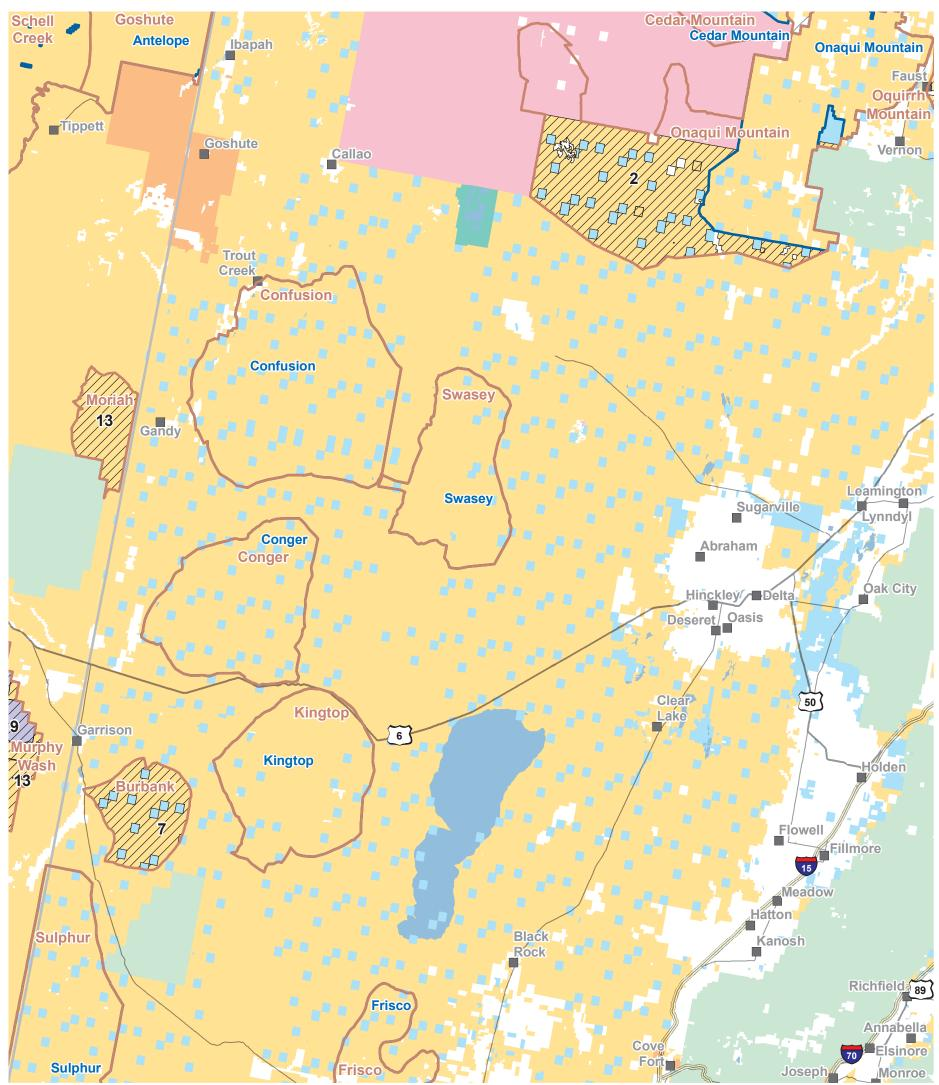
Primary Reasons BLM Acres Are Not Being Managed for Wild Horses or Burros

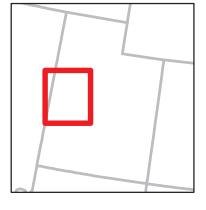
- 1 Land Status-significant portion of HA is not owned or controlled by BLM.
- 2 Water not owned or controlled by BLM and/or not available within the HA.
- 3 Reasons 1 and 2 combined.
- 4 Land exchanges-BLM acreage transferred to private or state ownship.
- 5 Critical habitat absent not controlled (eg. winter range, summer range).
- 6 Not feasible (eg, horses won't stay in HA, multiple fences, etc.)
- 7 Herd size too small
- 8 Claimed animals-all animals determined to be private property. Federal Legislation - transferred BLM land to the Forest Service, Park Service, or other agencies.
 10 Resource conflicts - (eg; T&E species, NCA, wilderness, etc.).
- 11 Court decision.
- 12 Urban expansion.
- 13 Unsuitable habitat (unproductive land inadequate forage).
- 14 Habitat fragmented by fences (highway; pasture/boundary).
- 15 Other reasons (eg. Department of Defense withdrawals, etc.).
- 00 No animals present at time of passage of the Act.

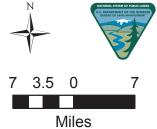
No warranty is made by the Bureau of Land Management as to the accuracy, reliability or completeness of these data for individual use or aggregate use with other data.

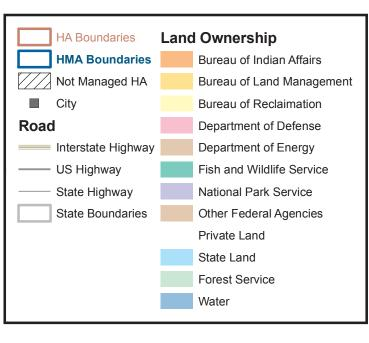
July 18, 2011

Herd Areas and Herd Management Areas Utah, Nevada UT Index Map 6, NV Index Map 2









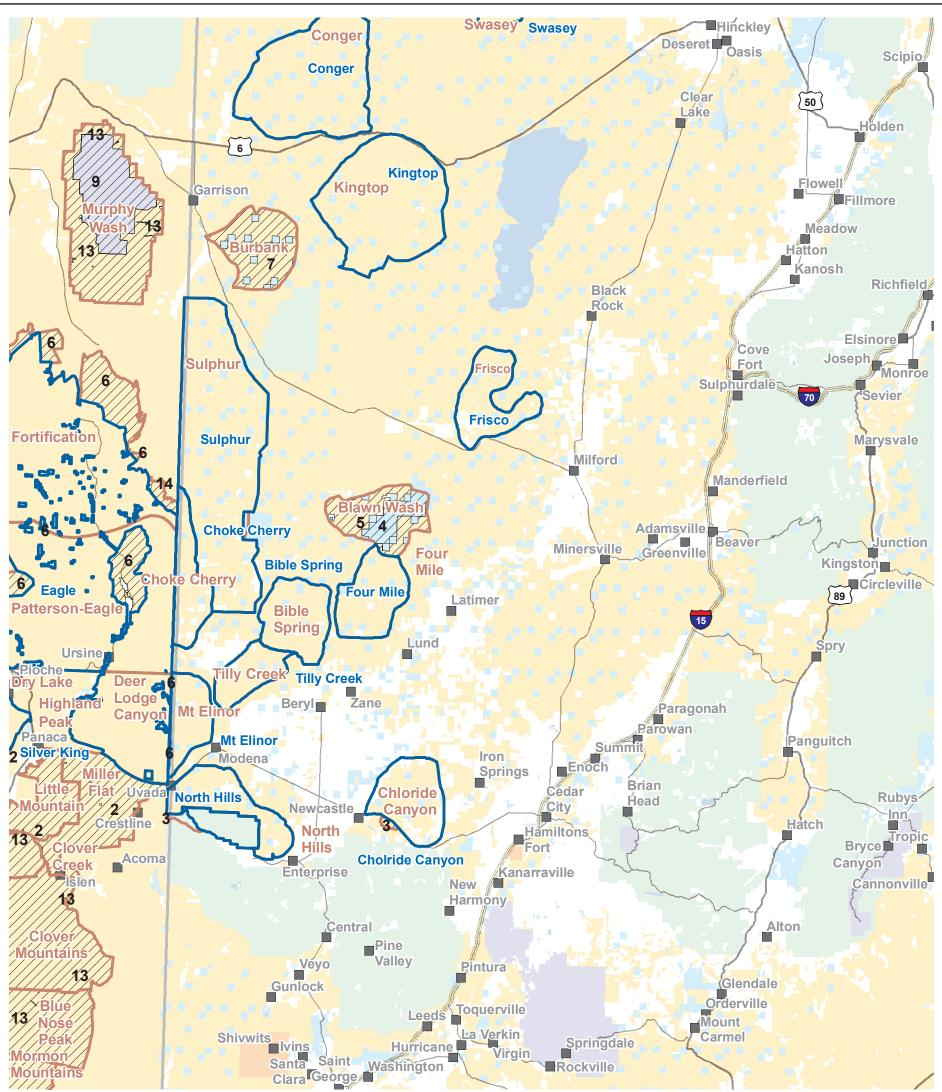
Primary Reasons BLM Acres Are Not Being Managed for Wild Horses or Burros

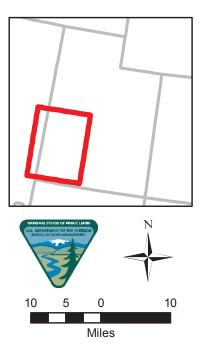
- 1 Land Status-significant portion of HA is not owned or controlled by BLM.
- 2 Water not owned or controlled by BLM and/or not available within the HA.
- 3 Reasons 1 and 2 combined.
- 4 Land exchanges-BLM acreage transferred to private or state ownship.
- 5 Critical habitat absent not controlled (eg. winter range, summer range).
- 6 Not feasible (eg, horses won't stay in HA, multiple fences, etc.)
- Herd size too small 7
- Claimed animals-all animals determined to be private property. Federal Legislation transferred BLM land to the Forest Service, Park Service, or other 8 9 agencies. 10 Resource conflicts - (eg; T&E species, NCA, wilderness, etc.).
- 11 Court decision
- 12 Urban expansion
- 13 Unsuitable habitat (unproductive land inadequate forage).
- 14 Habitat fragmented by fences (highway; pasture/boundary).
- 15 Other reasons (eg. Department of Defense withdrawals, etc.).
- 00 No animals present at time of passage of the Act.


No warranty is made by the Bureau of Land Management as to the accuracy, reliability or completeness of these data for individual use or aggregate use with other data.

July 18, 2011

Herd Areas and Herd Management Areas Utah UT Index Map 7







Primary Reasons BLM Acres Are Not Being Managed for Wild Horses or Burros

- 1 Land Status-significant portion of HA is not owned or controlled by BLM.
- 2 Water not owned or controlled by BLM and/or not available within the HA.
- Reasons 1 and 2 combined. 3
- 4 Land exchanges-BLM acreage transferred to private or state ownship.
- 5 Critical habitat absent not controlled (eg. winter range, summer range).
- 6 Not feasible (eg, horses won't stay in HA, multiple fences, etc.)
- 7 Herd size too small.
- Claimed animals-all animals determined to be private property. 8 Federal Legislation - transferred BLM land to the Forest Service, Park Service, or other 9 agencies.
- 10 Resource conflicts (eg; T&E species, NCA, wilderness, etc.).
- 11 Court decision.
- 12 Urban expansion.
- 13 Unsuitable habitat (unproductive land inadequate forage).
- 14 Habitat fragmented by fences (highway; pasture/boundary).
- 15 Other reasons (eg. Department of Defense withdrawals, etc.).
- 00 No animals present at time of passage of the Act.