

Become a Junior Ranger!

What is a Junior Ranger?

A junior ranger explores the environment around them.

A junior ranger cares for plants, animals, and the land.

A junior ranger encourages others to care for the land and its inhabitants.

How to earn your badge:

Complete six or more of the activities in this book at the Agua Fria National Monument or at a local park. To receive your junior ranger badge and signed certificate...

...bring or mail your completed booklet (or a copy) to:

Black Canyon Heritage Park 33955 S. Old Black Canyon Hwy Black Canyon City, AZ 85324

OR

BLM Phoenix District 2020 E. Bell Road Phoenix, AZ 85022



Agua Fria National Monument

Our President designated this special place in 2000 to conserve and protect its natural (plants, animals, and water) and cultural (archaeology and history) resources for future generations. Agua Fria, translated from Spanish "cold water," is the name of the national monument and the river that runs through it.



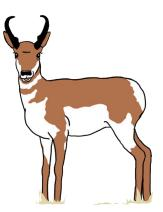
The Agua Fria National Monument is 70,900 acres (111 square miles) in size, which is about four times the size of Manhattan Island in New York. At first glance, the desert landscape of the monument seems an endless display of sunbaked mesas. The silence is broken only by wings of a hawk as it rides the air currents scanning the desert below for its next meal. If you look closely, an intimate, living and vibrant landscape appears. Canyons, towering mesas, rolling plains, and lush river and stream habitats reveal themselves as one passes through this land.


The monument's water sources include rivers, streams, creeks and pools, which provide habitat for fish, amphibians, reptiles, birds, and larger wildlife species such as pronghorn, coyote, javelina, and deer.

The careful observer can see pueblos and petroglyph rock markings throughout the monument, silent reminders of the native people who once lived in this unique landscape and of modern American Indian Tribes that regard these sites as a vital part of their lives today.

We invite you to get outdoors and explore the Agua Fria National Monument. Pack water and food and enjoy a hike. Look for interesting plants and wildlife. Look for archaeological remains—if you're lucky you may discover a precious prehistoric petroglyph or rock wall remains of a pueblo. Listen for birds and

buzzing insects. Learn about the history of the area. When you learn about the Agua Fria, you will want to conserve and protect this special place too.





A World of **Animals**

The Agua Fria National Monument is home to several species adapted to their environment. Draw a line from the animal to the phrase that matches it.

When in flight, this animal looks like a vulture.



Western **Yellow-billed Cuckoo** This animal uses its long tail for balance.

Specialized scales at the end of its tail warn others of its venmous bite.




Javelina

Inhabits deep pools of water.



Built for speed, this animal prefers grasslands where it can easily outrun its predators.

Uses its disk-like nose to dig up roots.



Pronghorn Antelope



Gila Chub



Zone-tailed Hawk

This venomous animal spends most of its time underground where it survives off fat stored in its tail.

Mountain Lion

Gila Monster



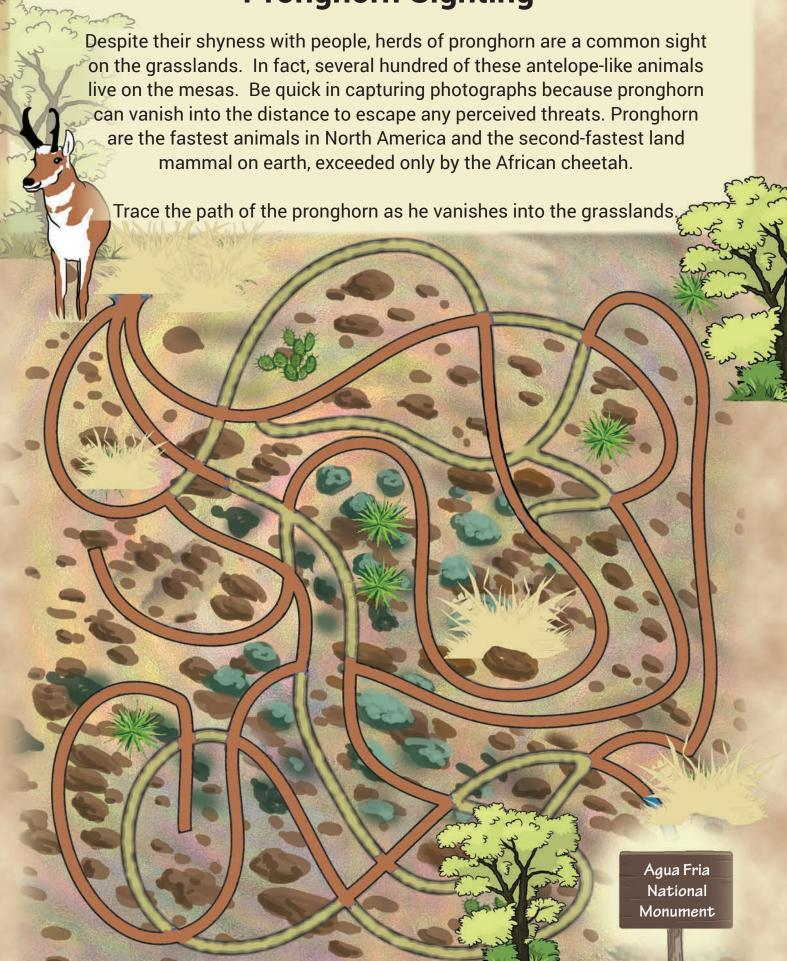
Often calls before storms and is nicknamed "storm crow."


Monument Bingo

When you are driving or hiking in the Agua Fria National Monument there are lots of things you may see including archaeological remains of the ancient people who once lived here and the plants and animals that lived here with them. You may see other people enjoying the monument, or a park ranger. See if you can find four in a row and win a game of Agua Fria National Monument Bingo!

Agave	Hawk	BLM Information Sign	Petroglyph or Rock Art
Cactus	Lizard	Road Number Sign	Agua Fria River
Antelope	Vulture	Home State License Plate	Park Ranger
Prehistoric Ruin	Barbed Wire Fence	Quail	Roadrunner







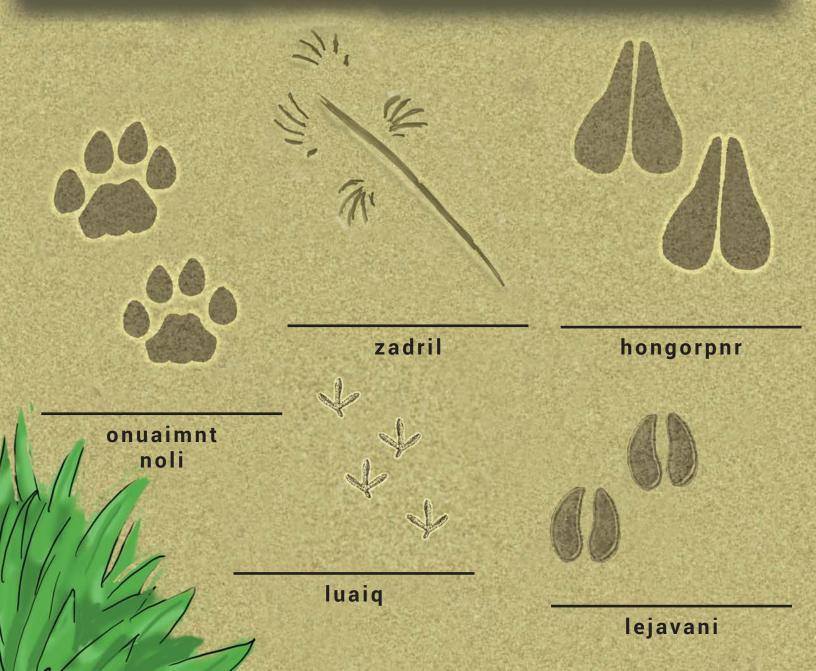
ANIMALTRACKS

It is easy to find animal tracks in the Agua Fria National Monument, in your yard, or in the city park. Find some tracks and try to figure out what kind of animal it was and what it was doing.

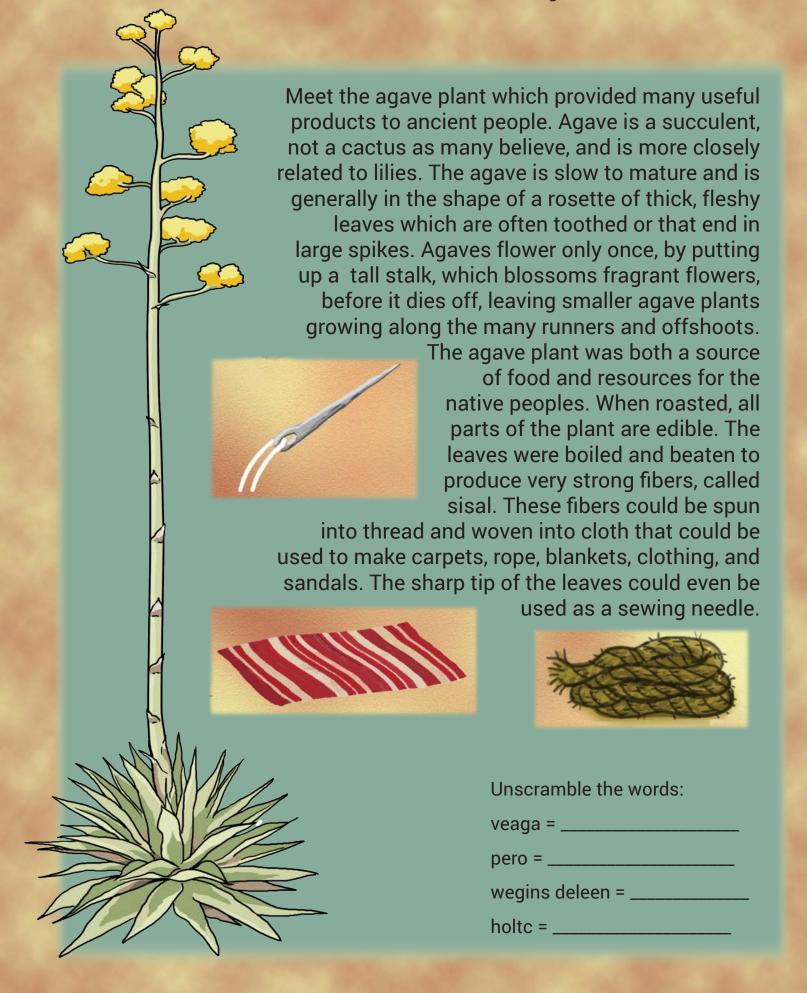


Tracking Tips

- 1. Walk slowly and quietly if you are lucky you may see the animal.
- 2. Tracks are easier to see in the mud.
- 3. Many animals come out only at night so look for tracks early in the morning.




From One Plant - Many Uses



Perry Mesa

Around the year 1100 A.D. many of the people that lived in central Arizona moved their families into the higher lands of Perry Mesa and Black Mesa. The community that existed in these areas from 1250 to 1450 A.D. is what archaeologists call the Perry Mesa Tradition.

These prehistoric people built hundreds of multi-room pueblos. At one point it is estimated that over 3,000 people lived in the area. Each village had stone pueblos that could have more than one hundred rooms. That's more than some apartment complexes today!




Tradition


The Perry Mesa people farmed using terraces. They grew a number of familiar ancient southwestern staples, such as maize, beans and squash, and made rock piles to grow agave. They would also hunt animals in the area such as big horn sheep, deer, and smaller game like rabbits and birds.

Besides the hundreds of villages, the people also left hundreds of rock art sites illustrating their lives. The Perry Mesa people also traded with other groups in the southwest for pottery and other goods.

By 1500 the people of Perry Mesa were no longer living in the area. What they left behind, can tell us much about the lives of these fascinating people.



DRAW A LINE CONNECTING A PERSON'S NEED TO HOW IT IS SOLVED TODAY AND HOW IT WAS SOLVED IN ANCIENT TIMES.




Wildlife

of the Agua Fria National Monument

Find the name of the Agua Fria National Monument animals pictured on these two pages in the word search below. The twelve words can be found horizontally, vertically, diagonally or backwards.

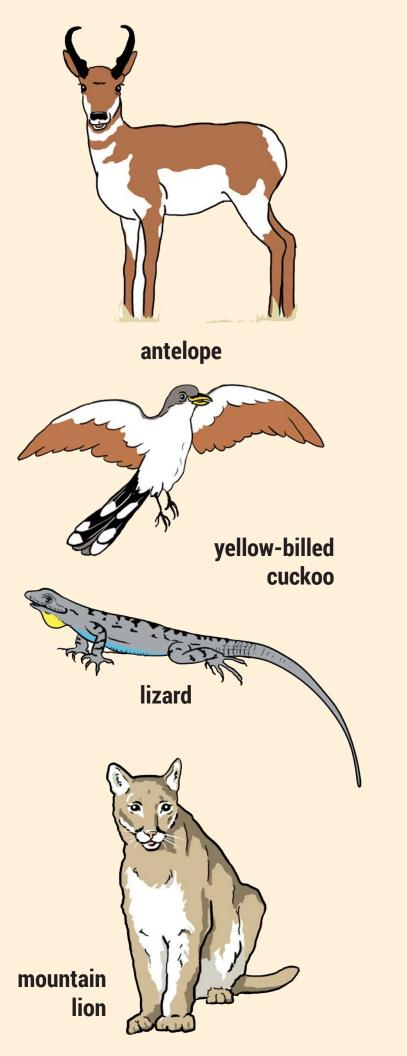
		r	f	d	r		n		e		а	f	h	d		u		:			n	v	V		t	r			n
g	0	<u> </u>	'	u		a	р	0	E	'	а			u	S	u	0	J	g	0	n	V	V	g	ι	r	0	-	n
i	у	b	n	m	у	е			0	W	b	i			е	d	С	u	С	k	0	0	g	d	t		С	u	S
	q	f	W	u	у	Z	m	b	Z	j	d	f	s	у	t	g	i	I	a	m	0	n	S	t	e	r	r	у	s
a	٧	b	m	e	r	w	q	d	h	r	-	j	a	s	d	f	j	k	ı	b	٧	Х	Ι	f	W	е	р	0	u
С	n	٧	f	q	f	s	u	j	k	Ι	a	r	e	n	m	С	h	j	f	d	S	a	0	g	k	р	u	i	i
h	b	i	С	u	r	t	у	Х	Z	m	j	t	у	p	0	t	f	s	1	0	h	d	n	f	i	n	С	e	у
u	d	Ι	i	a	С	0	f	٧	s	0	j	s	t	е	h	0	g	s	n	w	u	0	g	d	٧	0	r	n	С
b	Х	n	b	i	f	k	i	р	d	٧	0	у	٧	-	d	h	0	h	d	m	٧	S	f	е	j	r	n	r	t
i	k	j	f	I	ı	t	٧	k	е	Ι	b	n	a	g	е	r	t	u	f	u	j	k	i	Ι	٧	Х	е	0	р
Z	j	h	g	d	q	e	t	u	i	0	I	k	n	j	g	S	d	S	h	1	g	С	n	r	1	f	0	d	e
b	f	h	Ι	0	٧	m	d	Z	j	d	0	n	i	d	k	r	n	i	r	е	t	k	d	Ι	f	b	d	r	h
d	r	С	S	b	t	h	a	у	m		r	k	1	h	0	u	0	a	g	d	h	0	а	d	С	Х	t	b	m
t	0	f	g	-	m	r	С	n	j	0	f	r	е	k	0	٧	r	i	k	е	k	-	С	b	f	k	р	f	С
q	у	j	k	I	d	0	I	n	g	d	h	j	٧	t	f	b	j	I	0	е	g	f	е	٧	f	h	k	k	I
у	а	n	t	е	Ī	0	р	е	n	m	f	r	a	f	Х	0	р	j	t	r	f	е	0	n	m	С	f	d	t
r	h	i	Ι	i	n	m	u	g	s	g	t	у	j	t	h	j	k	n	0	i	I	n	i	а	t	n	u	0	m

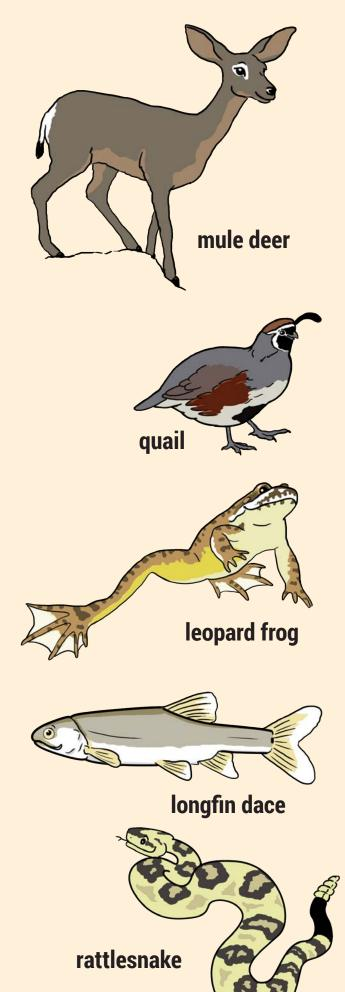




Gila monster







How to Visit an Archaeological Site

The archaeological remains that are found within the monument can never be replaced. Once they are taken or damaged they are gone forever. Enjoy looking at these treasures but be respectful and leave everything as you find it for others to enjoy. Remember these simple rules for visiting archaeological sites:

- 1. Pick up and look at artifacts on the ground but return them to where you found them.
- 2. Do not touch rock art. Photograph or sketch the images instead.
- 3. Do not walk on walls. The walls can fall causing permanent damage to the site, or to you!
- 4. Do not post the locations of the sites on the internet. This can lead to damage, theft or vandalism.
- 5. Read and follow instructions on informational signs.
- 6. Do not move or stack artifacts, leave them where you find them.

Take only	, leave ₋	where
you find them for others to enjoy.		



ARTIFACTS

Hello Archaeologist!


One of the ways that archaeologists learn about how ancient people lived is to study what they left behind. Artifacts are the remains of objects that people made and used in their lives and were either left behind when they moved away or were thrown in the trash, called **middens** by archaeologists. By studying what the ancient people left behind, archaeologists try to piece together the story of how people may have lived long ago.

What do you think someone from the future could learn about your family from what you throw away or would leave behind? Take a look at what your family throws away in a week and what you might leave behind if you had to move and could not take anything with you except what you must have to survive. Make a list of those things and then pretend you are finding these things in the future and you don't know anything about your family or the times you lived in.

Write a report about your family and how they lived from what you have on your list.




The ancient people who lived on Perry Mesa, within what is now the Agua Fria National Monument, left images on the rocks called petroglyphs, or rock art. Petroglyphs were made by pecking on the stone with other stones or stone tools. Archaeologists study petroglyphs to try to understand the meaning or the reason they were made. No one knows for certain why petroglyphs were made or what they mean.






They may have been pictures from stories or myths. Some present day American Indian people have said they pertain to gods or other characters known from histories, myths, and other oral traditions. Some petroglyphs look like they were related to hunting. Some may have been for marking time or a special place. Look at these petroglyphs and write in the space next to them what you think the petroglyph may have meant or what message the ancient people were trying to say with it. Remember, no one knows for sure, so use your imagination.

Or, draw a petroglyph you saw at the Monument!



native fish

The Agua Fria River and its tributaries are rare flowing rivers which endangered fish depend on. The riparian (rivers and streams) ecosystems sustained by year-round water support populations of endangered fish species like the Gila chub, Desert pupfish and Gila topminnow as well as other native fish.



More Places to Play and Learn!

on the NATIONAL LANDSCAPE CONSERVATION SYSTEM



Cover landscape, scenes, articles and animals - Rachel Ivanyi Coloring pages - Yellow-billed Cuckoo - Rachel Ivanyi Junior Ranger images: Mark Swan

