## 17(b) Easement Maps

Using BLM's Land Minerals and Realty application (LMaR)



## 17(b) Easement Management

Easement management, including easement mapping, marking and relocation, is discretionary and subject to availability of funds, personnel and management objectives.

The Department of the Interior policy is to transfer the on the ground administration of an easement to another federal or state entity whose lands are accessed by that easement.

The BLM's priority is to manage those easements which access long term BLM managed lands.

Generally, BLM will conduct management activities on a case-by-case basis according to the following criteria:

- Easements accessing lands that are permanently managed by BLM;
- Easements receiving high use;
- Action is required as part of an activity or implementation plan;
- Landowner supports the activity;
- Action will mitigate environmental damage to the easement or BLM managed lands;
- Action will meet other policy objectives.

However, there may be instances where we complete minimal activities on easements accessing other publicly owned lands such as lands or waters owned by the State of Alaska or it's political subdivisions.

# Finding a 17(b) Easement on BLM's Spatial Data Management System (SDMS)

https://sdms.ak.blm.gov/sdms/



### SDMS ALASKA

HOME

**ACRES** 

MAP INTERFACE

CONVEYANCE DOCUMENTS

MASTER TITLE PLATS

SURVEY PLATS

**ANCSA 17(B) EASEMENTS** 

ALASKA PUBLIC LAWS

**DOWNLOAD DATA** 

**TOOLS AND UTILITIES** 

FAQ

**FEEDBACK** 

### SPATIAL DATA MANAGEMENT SYSTEM

Welcome to the Bureau of Land Management's Spatial Data Management System (SDMS). This website provides access to online BLM-Alaska land record documents, reports, and an interactive web map application.

### Alaska Case Reporting Enterprise System (ACRES)

The ACRES reports contain BLM Alaska case information. Reports include native, state and private land conveyance cases, as well as, leases, permits, federal mining claims, easements and more.

### Lands, Minerals, and Realty (LMaR) Interactive Map

The Lands, Minerals, and Realty interactive map provides access to multiple geospatial layers including: mining claims, mining plans, conveyed lands, selected lands, withdrawals, easements and more. Layers within the map provide direct hyperlinks to case information, master title plats, historical indexes, survey information, and mining information.

### Conveyance Documents

Scanned images of BLM Alaska land conveyance documents including: Patents, Tentative Agreements and Interim Conveyances issued since 1965.

### **Master Title Plats**

Scanned images of BLM Alaska MTPs. These maps portray the Bureau's record of current federal land ownership and land status.

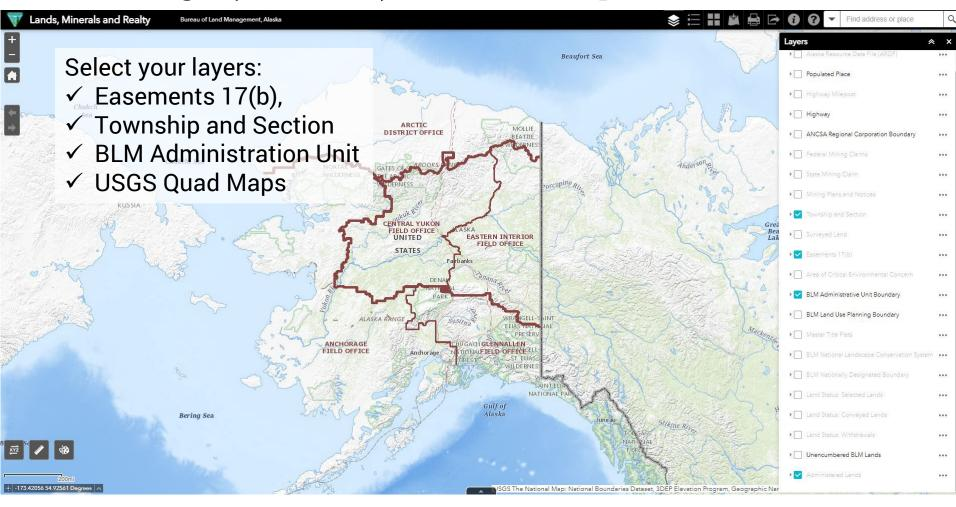
### **Survey Plats**

Scanned images of Cadastral land survey plats and field notes.

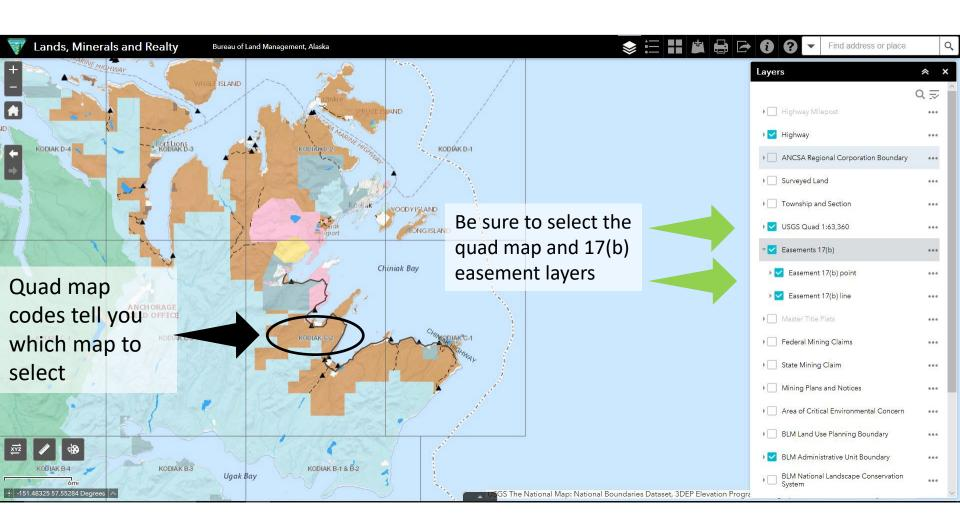
### ANCSA 17(b) Easement Maps

Scanned images of federal sements across native lands, presented on USGS quadrangles.

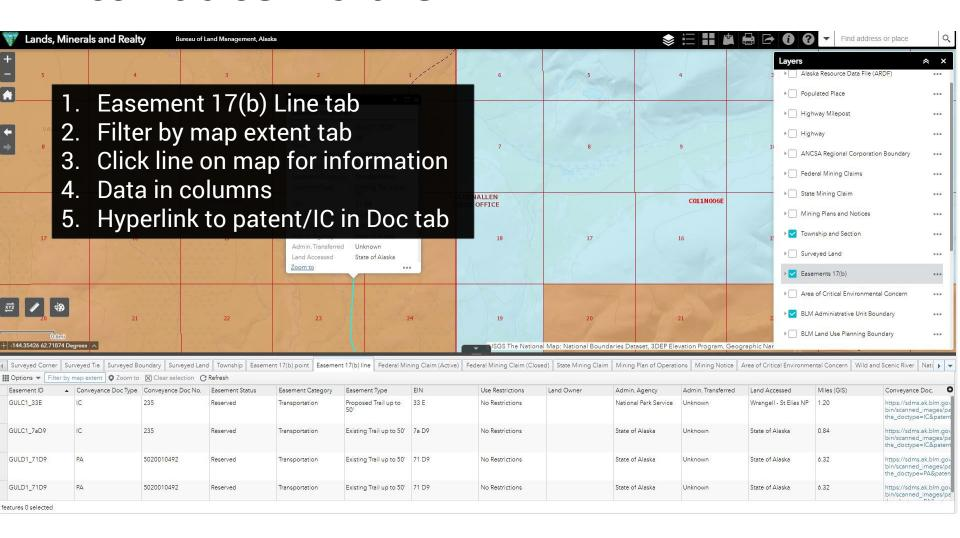
# Using the Lands Minerals and Realty (LMaR) web map



## Verifying easements found on LMaR



### **Attribute Table**



## **Questions?**

