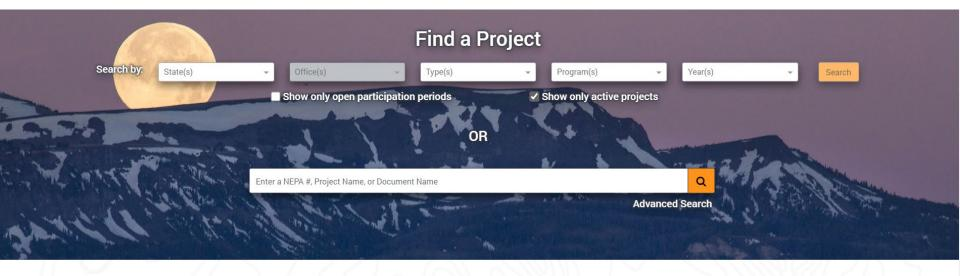


BLM Alaska Project Updates

BLM National NEPA Register: https://eplanning.blm.gov/eplanning-ui/home



Welcome!

Welcome to the Bureau of Land Management National NEPA Register. The National NEPA Register allows online review and comment of BLM planning and implementation projects. This site also simplifies document searches by enabling searches by geographic location, project resource type, project year, and other specific fields.

Projects from Calendar Year 2015 forward will be available on the map search feature. Older documents may be found with a text search. Please contact your local BLM office if you cannot find a document.

🥝 Links	Planning	🏴 Find a BLM Office
BLM NEPA	Cooperating Agency Info	BLM Web Page
DOI Web Page	Council on Environmental Quality	Federal Register Notices

Kevin Pendergast November 17, 2020

Haines RMP Amendment

Planning Area: Approx. 920,000 acres

BLM-managed Lands: Approx. 317,000 acres

North & South Blocks

State of

Bureau of Land Management

Alaska Native Allotmen

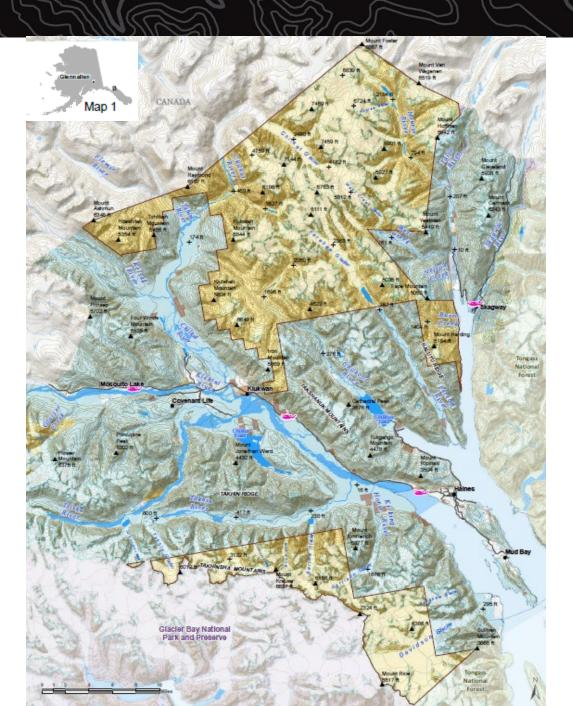
Alaska Native Corporation

Local Government

Water

National Park Service

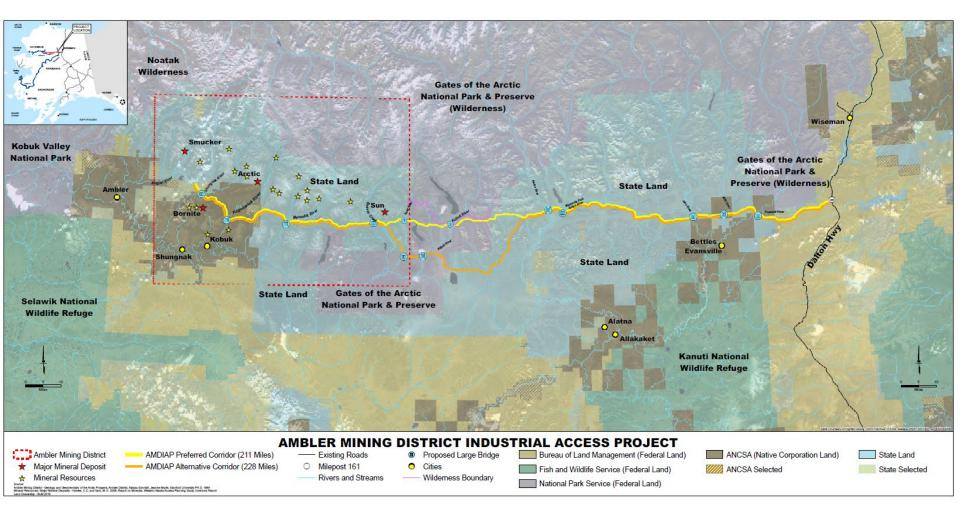
+ Low point



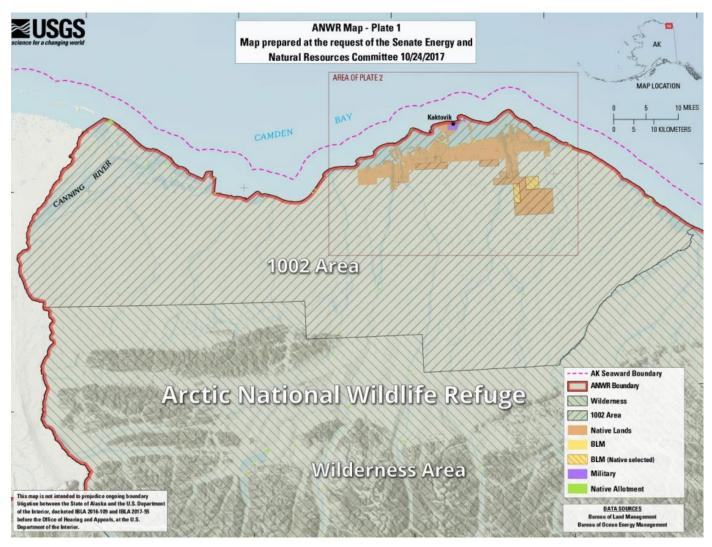
Ambler Road EIS

Project Area: 211-mile roadway

BLM-managed Lands: Approx. 26 miles (first section of Road off the Dalton Highway)



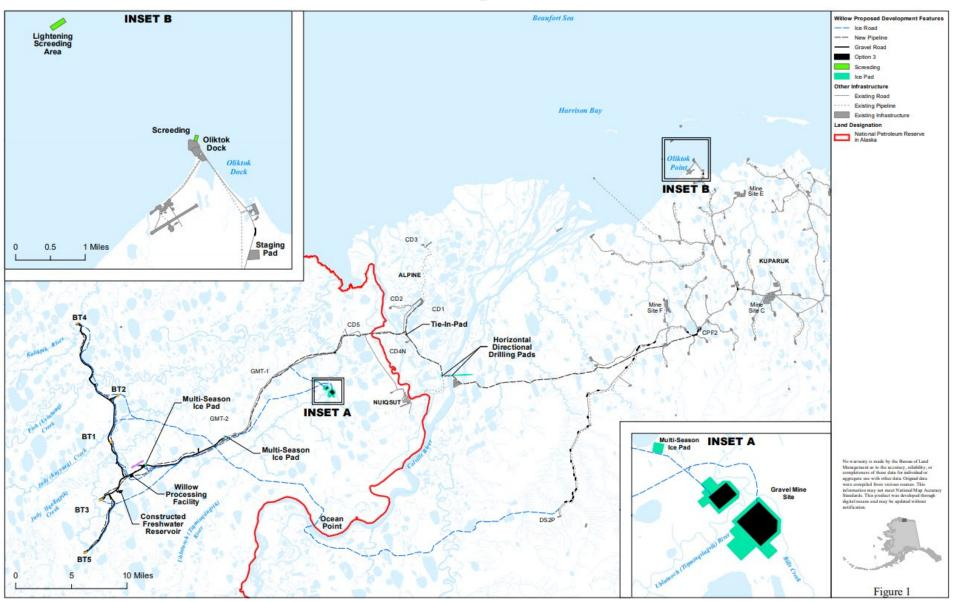
Coastal Plain Leasing EIS



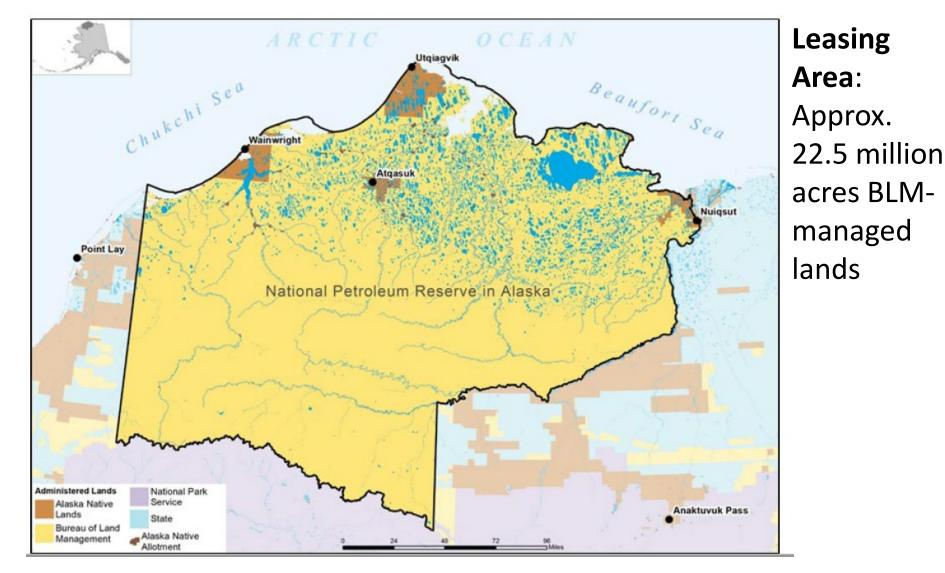
Leasing Area: Approx. 1.56 Million acres



Willow Master Development Plan



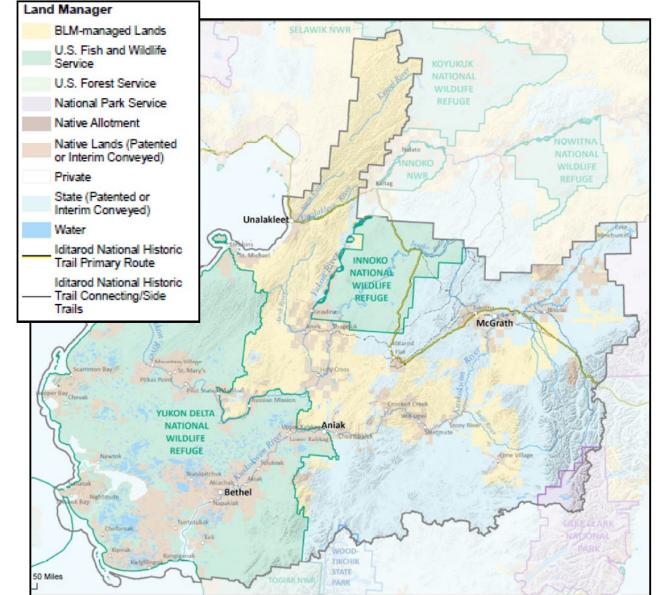
National Petroleum Reserve in Alaska



Bering Sea – Western Interior RMP

Planning Area: Approx. 62.3 Million acres

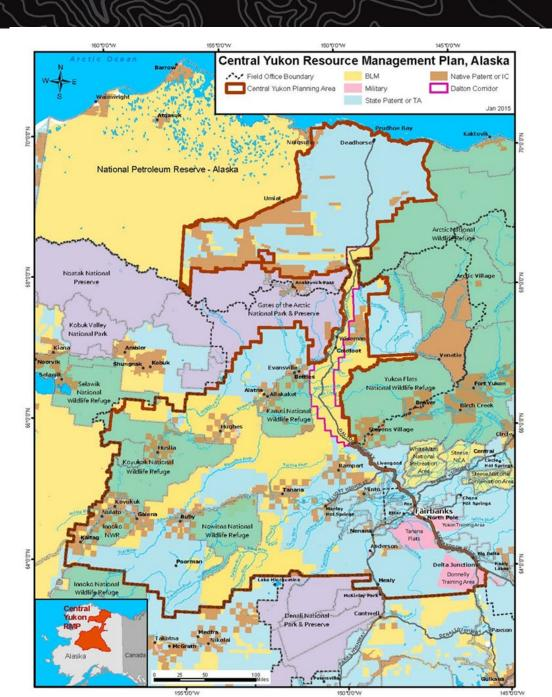
BLM-managed Lands: Approx. 13.5 Million acres



Central Yukon RMP

Planning Area: Approx. 57 Million acres

BLM-managed Lands: Approx. 13.1 Million acres



East Alaska RMP Amendment

East Alaska RMP Amendment Thompson Pass Area - Land Administration U.S. DEPARTMENT OF THE INTERIOR | BUREAU OF LAND MANAGEMENT | ALASKA| GLENNALLEN FIELD OFFICE 26 34 RICHARDSONLIN C0085002W CON98003W 002W Thompson Pass Area 12 0.5 16 14 13 Miles Administered Lands State Selection -Land Exchange Area Disclaimer: Nowarranty is made by the Bureau of Land Management as to the accuracy, reliability, or completeness of Surface Bureau of Land these data for individual or aggregate use Fairbanks Service Layer Credits: USGS The National Map: National Boundaries Dataset, 30 EF Bevadion Program, Geographic Names Information System, National Hydrography Dataset, National Land Cover Database, National Structures Dataset, and National Transportation Dataset, USGS (Global Ecosystems, U.S.) these data for individual or aggregate use with other data. Original data were compiled from various sources. This information may not meet National Map Acouracy Standards. This product was developed through digital means and may be updated without notification. The information displayed on this map should be used for exable displayeds. For Management Anchorage State Selection - Oil Section . & Gas reserves State Census Bureau TIGER/Line data; USES Road Data; Natural Earth Data; U.S. Juneau Township Department of State Humanitarian Information Unit; and NDAA National Centers for Environmental Information, U.S. Coastal Relief Model. Data refreshed May. 2020. Native Selected be used for graphic display only. For official land status information, refer to Native Lands Cadastral Survey plats, Master Title Plats, and land status case-files. Map X

Print date: 9/28/202



Questions ?