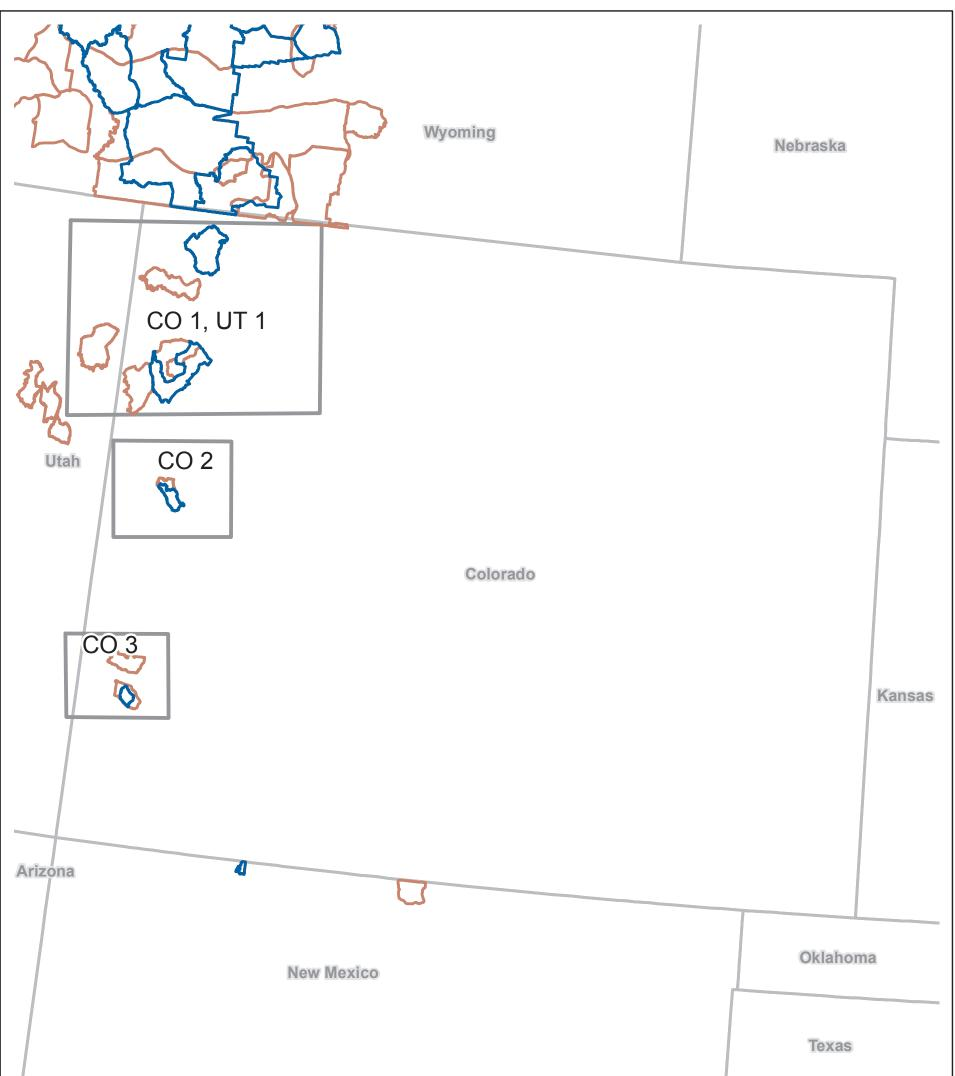
HA and HMA Index Map Colorado







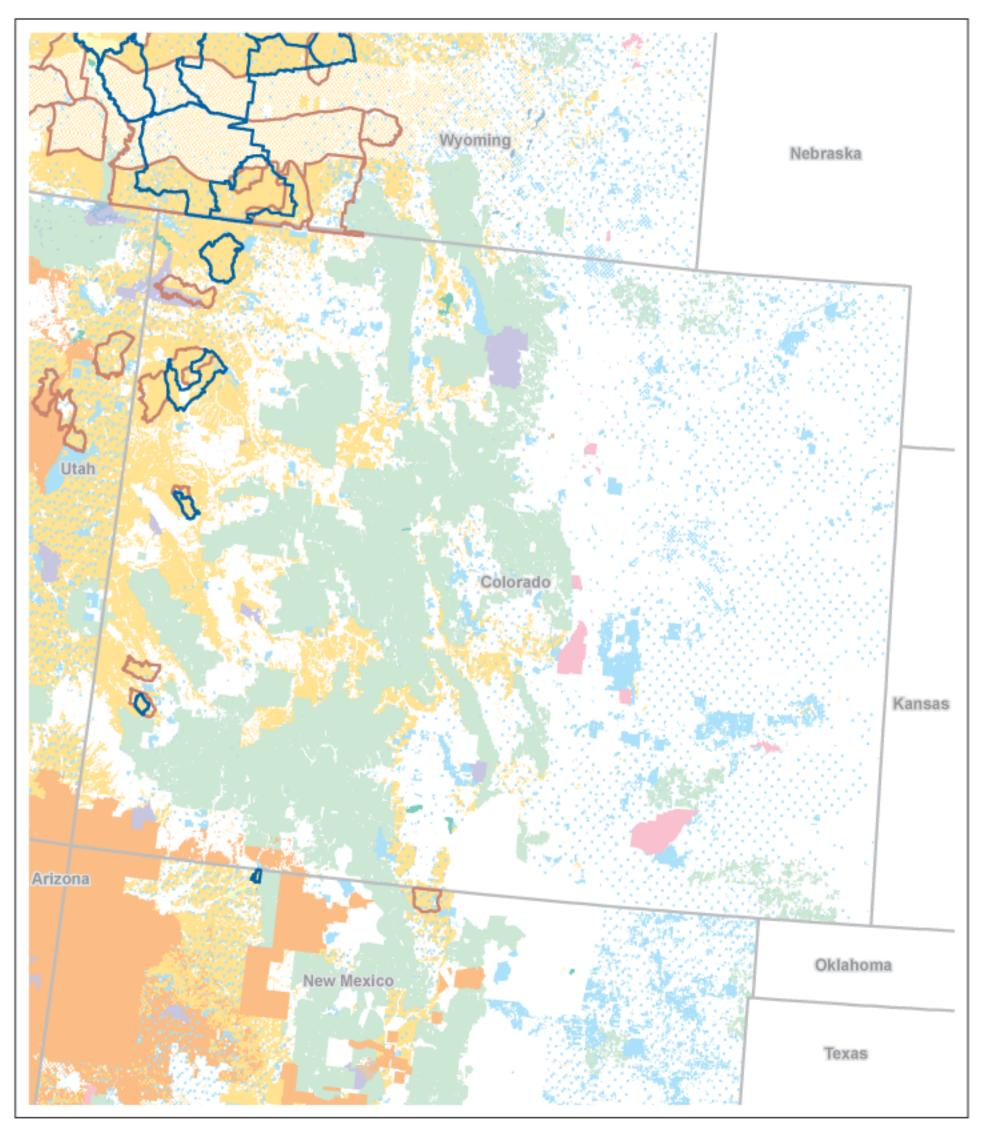


No warranty is made by the Bureau of Land Management as to the accuracy, reliability or completeness of these data for individual use or aggregate use with other data.




April 3, 2011

HA and HMA Overview Map Colorado





Miles

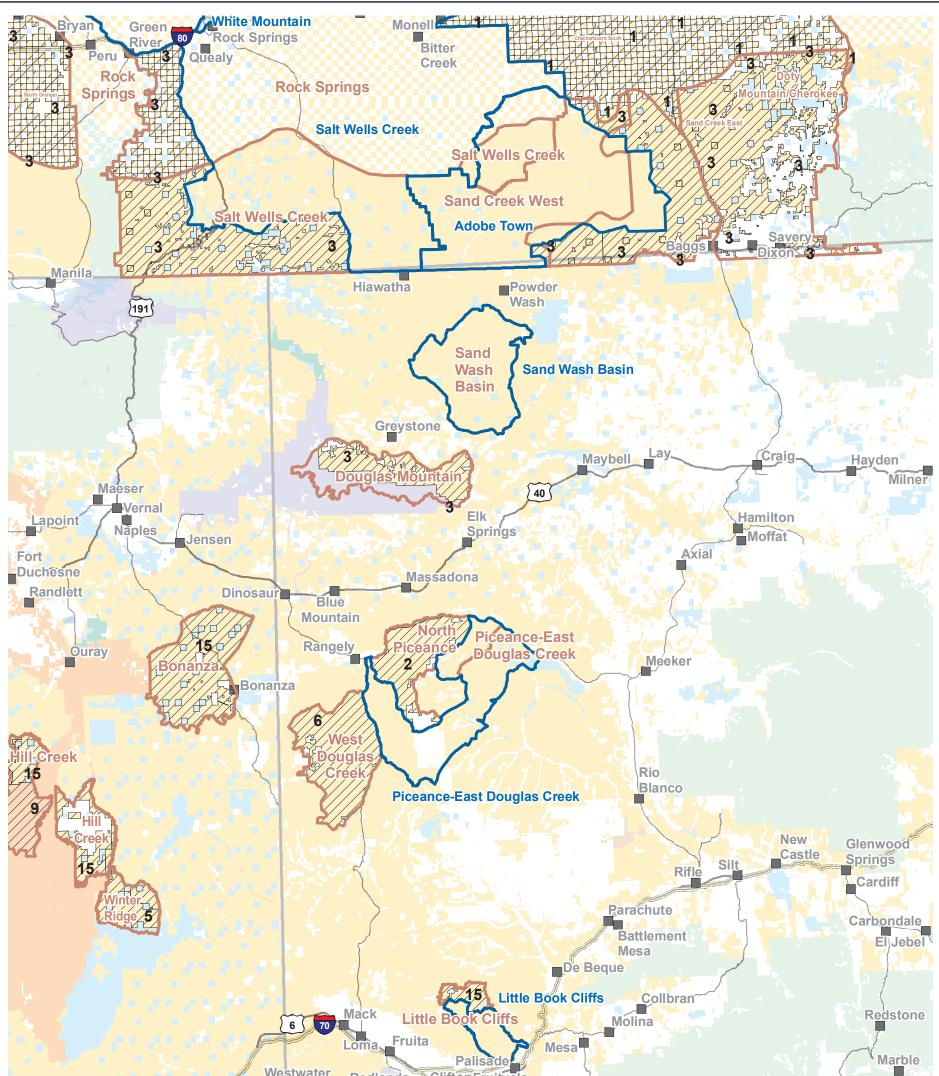




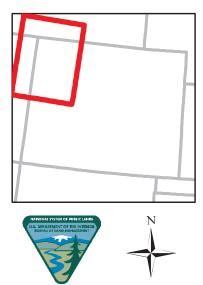
÷

No warranty is made by the Bureau of Land Management as to the accuracy, reliability or completeness of these data for individual use or aggregate use with other data.

Herd Areas and Herd Management Areas Colorado, Utah CO Index Map 1, UT Index Map 1




Westwater Redlands Clifton Fruitvale



Miles

10



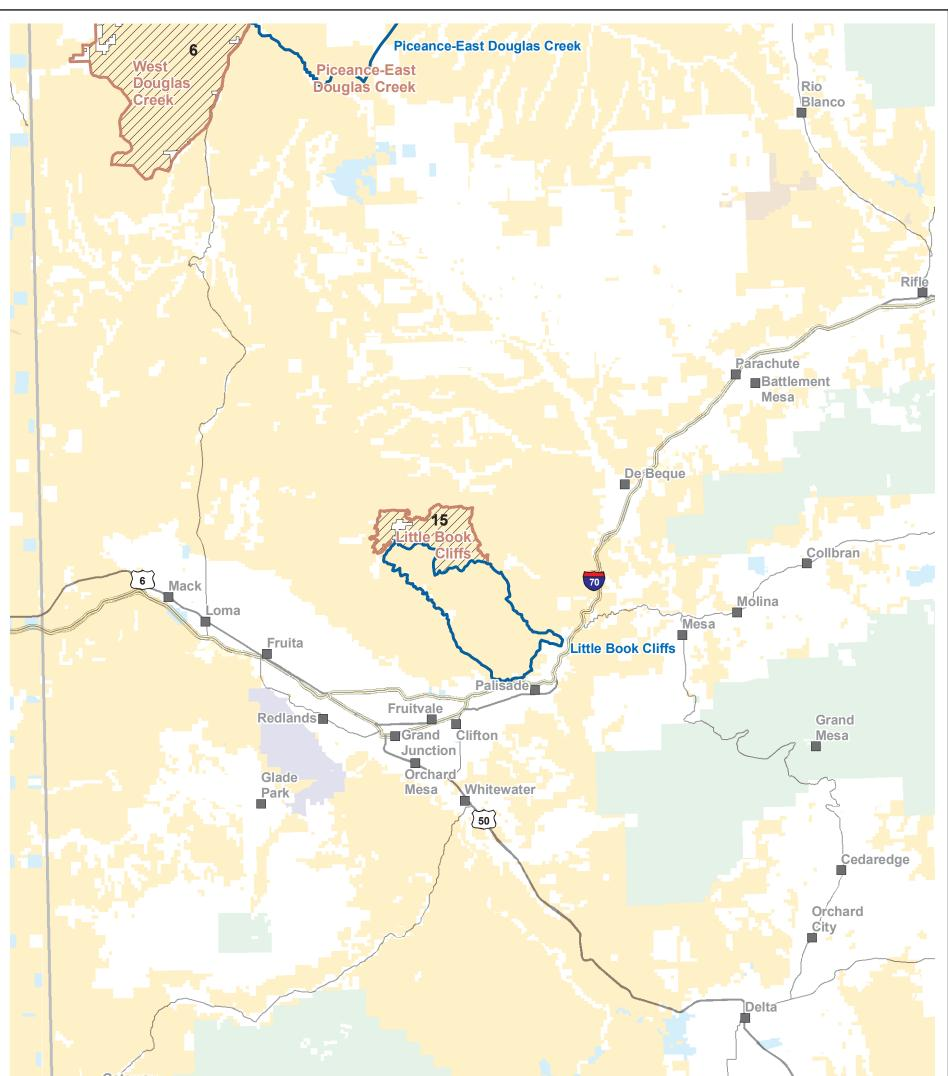
Primary Reasons BLM Acres Are Not Being Managed for Wild Horses or Burros

- 1 Land Status-significant portion of HA is not owned or controlled by BLM.
- 2 Water not owned or controlled by BLM and/or not available within the HA.
- 3 Reasons 1 and 2 combined.
- 4 Land exchanges-BLM acreage transferred to private or state ownship.
- 5 Critical habitat absent not controlled (eg. winter range, summer range).
- 6 Not feasible (eg, horses won't stay in HA, multiple fences, etc.)
- 7 Herd size too small.
- 8 Claimed animals-all animals determined to be private property.
 Federal Legislation transferred BLM land to the Forest Service, Park Service, or other
 9 agencies.
- 10 Resource conflicts (eg; T&E species, NCA, wilderness, etc.).
- 11 Court decision.
- 12 Urban expansion.
- 13 Unsuitable habitat (unproductive land inadequate forage).
- 14 Habitat fragmented by fences (highway; pasture/boundary).
- 15 Other reasons (eg. Department of Defense withdrawals, etc.).
- 00 No animals present at time of passage of the Act.

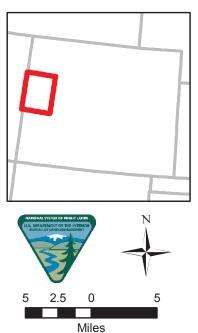
No warranty is made by the Bureau of Land Management as to the accuracy, reliability or completeness of these data for individual use or aggregate use with other data.

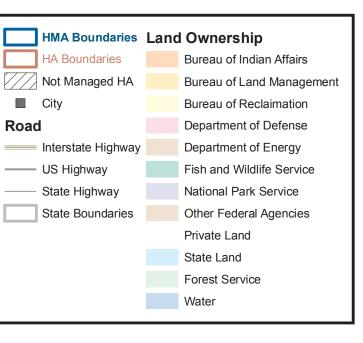
May 18, 2011

Herd Areas and Herd Management Areas Colorado CO Index Map 2



Gateway





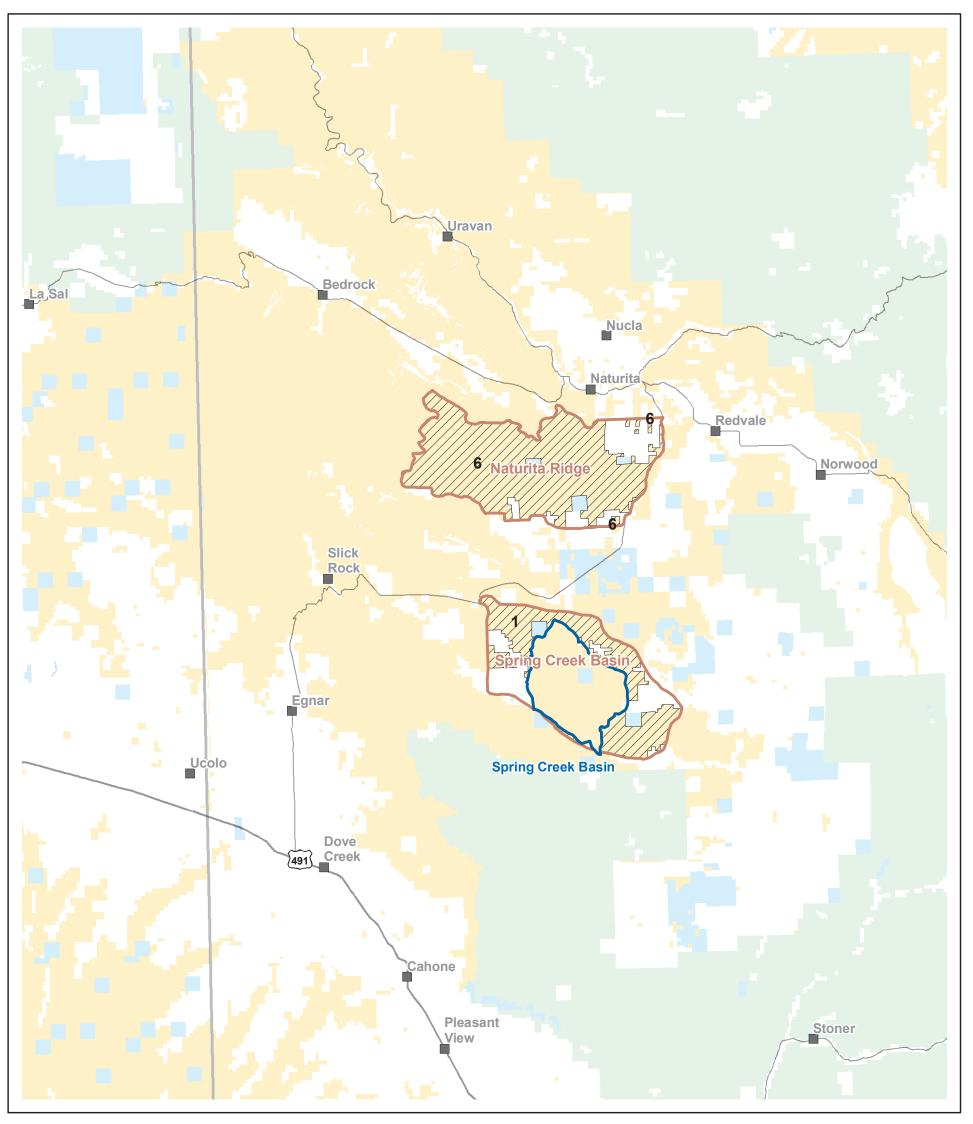
Primary Reasons BLM Acres Are Not Being Managed for Wild Horses or Burros

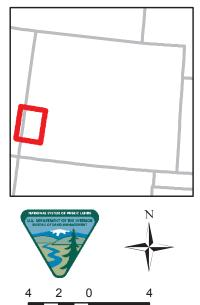
- 1 Land Status-significant portion of HA is not owned or controlled by BLM.
- 2 Water not owned or controlled by BLM and/or not available within the HA.
- 3 Reasons 1 and 2 combined.
- 4 Land exchanges-BLM acreage transferred to private or state ownship.
- 5 Critical habitat absent not controlled (eg. winter range, summer range).
- 6 Not feasible (eg, horses won't stay in HA, multiple fences, etc.)
- 7 Herd size too small.
- 8 Claimed animals-all animals determined to be private property.
 Federal Legislation transferred BLM land to the Forest Service, Park Service, or other
 9 agencies.
- 10 Resource conflicts (eg; T&E species, NCA, wilderness, etc.).
- 11 Court decision.
- 12 Urban expansion.
- 13 Unsuitable habitat (unproductive land inadequate forage).
- 14 Habitat fragmented by fences (highway; pasture/boundary).
- 15 Other reasons (eg. Department of Defense withdrawals, etc.).
- 00 No animals present at time of passage of the Act.

No warranty is made by the Bureau of Land Management as to the accuracy, reliability or completeness of these data for individual use or aggregate use with other data.


Herd Areas and Herd Management Areas Colorado

CO Index Map 3





Miles



Primary Reasons BLM Acres Are Not Being Managed for Wild Horses or Burros

- 1 Land Status-significant portion of HA is not owned or controlled by BLM.
- Water not owned or controlled by BLM and/or not available within the HA. 2
- 3 Reasons 1 and 2 combined.
- 4 Land exchanges-BLM acreage transferred to private or state ownship.
- 5 Critical habitat absent not controlled (eg. winter range, summer range).
- 6 Not feasible (eg, horses won't stay in HA, multiple fences, etc.)
- 7 Herd size too small.
- 8 Claimed animals-all animals determined to be private property. Federal Legislation - transferred BLM land to the Forest Service, Park Service, or other 9 agencies.
- 10 Resource conflicts (eg; T&E species, NCA, wilderness, etc.).
- 11 Court decision.
- 12 Urban expansion.
- 13 Unsuitable habitat (unproductive land inadequate forage).
- 14 Habitat fragmented by fences (highway; pasture/boundary).
- 15 Other reasons (eg. Department of Defense withdrawals, etc.).
- 00 No animals present at time of passage of the Act.

No warranty is made by the Bureau of Land Management as to the accuracy, reliability or completeness of these data for individual use or aggregate use with other data.

May 18, 2011