

November 2013 Lease Sale

Counties

### Surface Land Ownership

National Grasslands

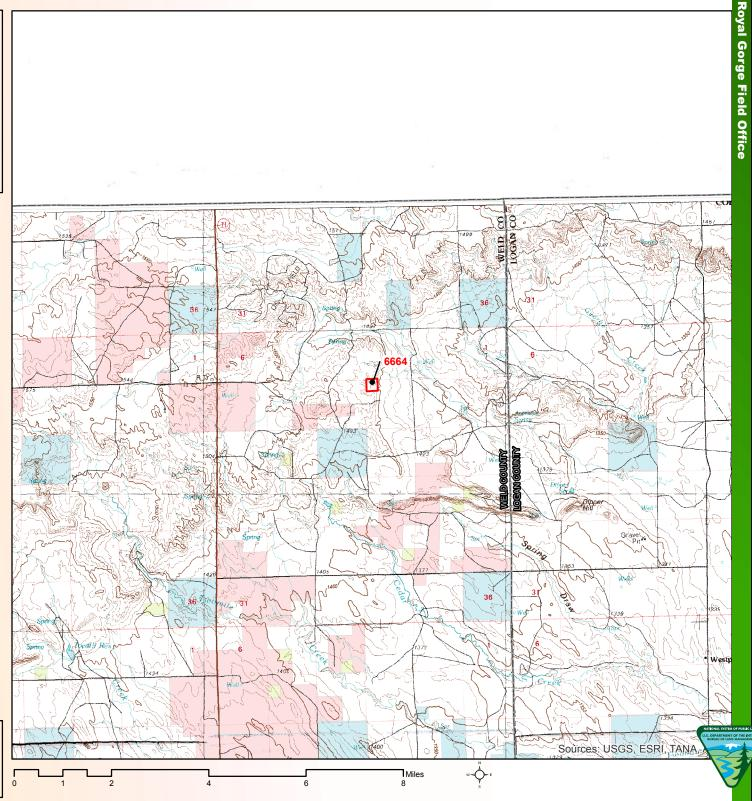
Private

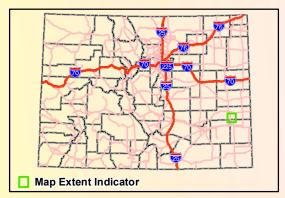
State

Bankhead-Jones Land Use Lands

# Weld Group 1

NOTE TO MAP USERS: No warrantee is made by the Bureau of Land Management as to the accuracy, reliability, or completeness of the data layers shown on this map. The official lands records of the data providers should be checked for current status on any specific tract of land.





November 2013 Lease Sale

Counties

### Surface Land Ownership

Bureau of Land Management

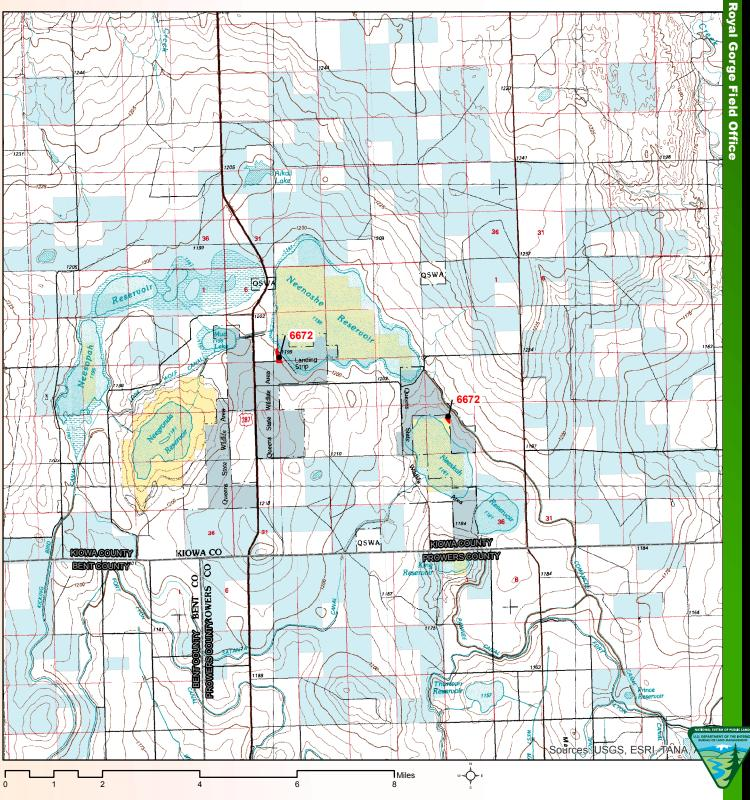
Private

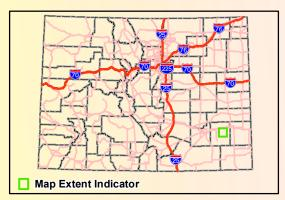
State

State, County, City; Areas

# Kiowa Group 1

NOTE TO MAP USERS: No warrantee is made by the Bureau of Land Management as to the accuracy, reliability, or completeness of the data layers shown on this map. The official lands records of the data providers should be checked for current status on any specific tract of land.





November 2013 Lease Sale

Counties

### Surface Land Ownership

Bureau of Land Management

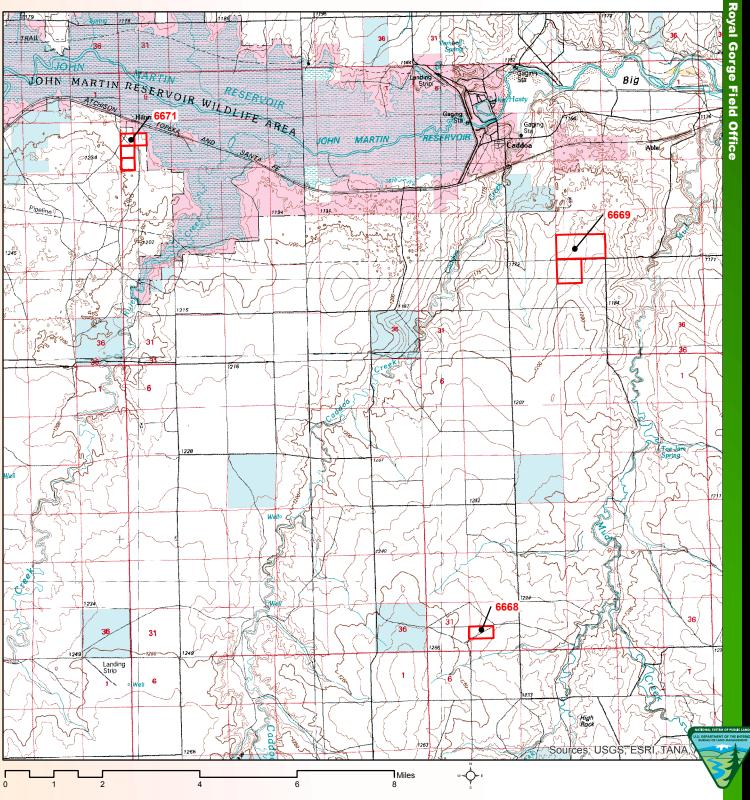
Military Reservation

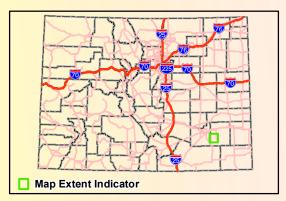
Private

State

# **Bent Group 1**

NOTE TO MAP USERS: No warrantee is made by the Bureau of Land Management as to the accuracy, reliability, or completeness of the data layers shown on this map. The official lands records of the data providers should be checked for current status on any specific tract of land.





November 2013 Lease Sale

Counties

### Surface Land Ownership

**Bureau of Land Management** 

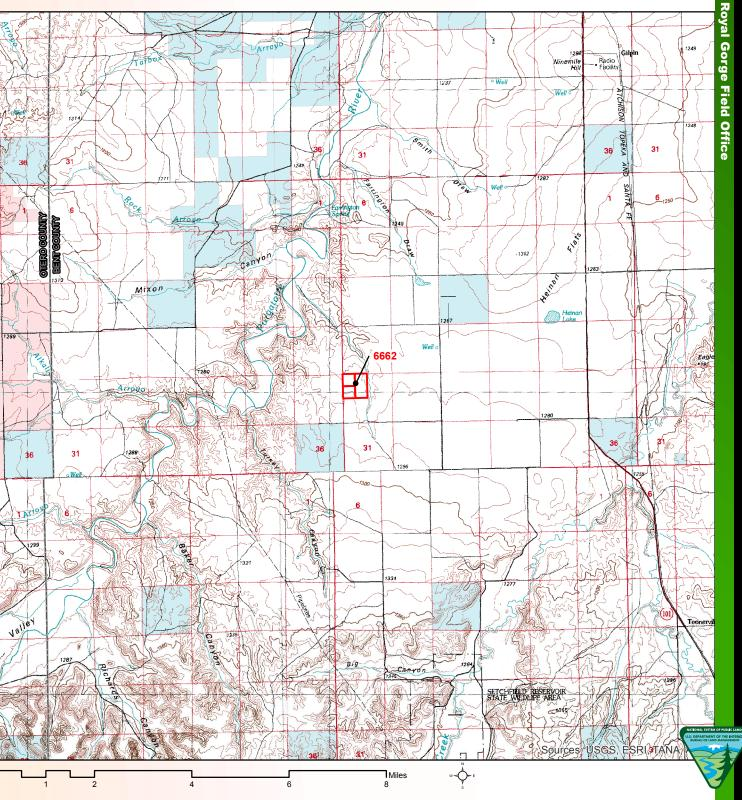
Private

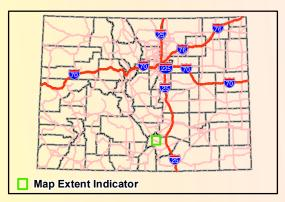
State

Bankhead-Jones Land Use Lands

# **Bent Group 2**

NOTE TO MAP USERS: No warrantee is made by the Bureau of Land Management as to the accuracy, reliability, or completeness of the data layers shown on this map. The official lands records of the data providers should be checked for current status on any specific tract of land.





November 2013 Lease Sale

Counties

### Surface Land Ownership

**Bureau of Land Management** 

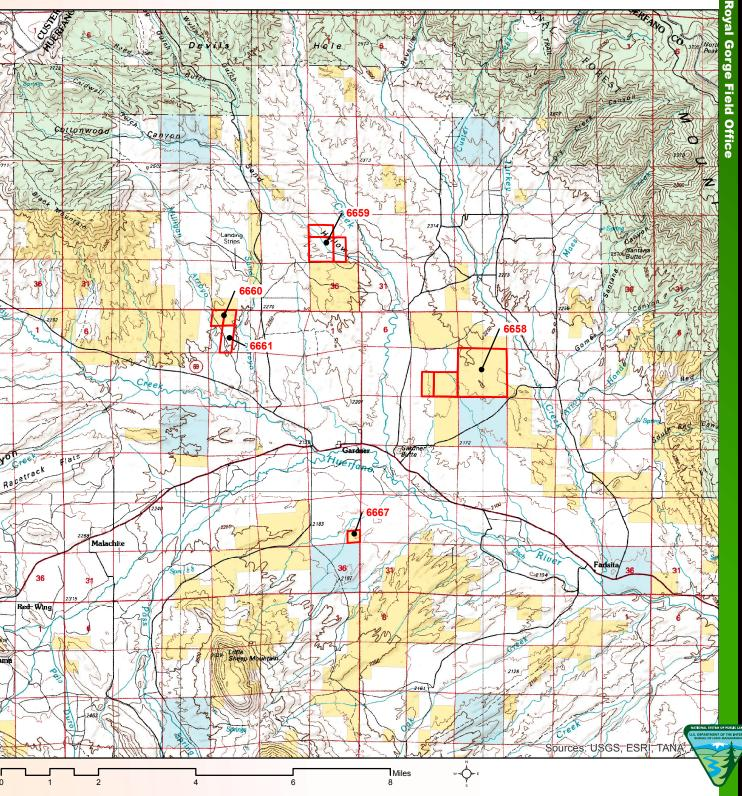
Private

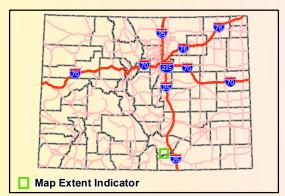
State

**US Forest Service** 

# **Huerfano Group 1**

NOTE TO MAP USERS: No warrantee is made by the Bureau of Land Management as to the accuracy, reliability, or completeness of the data layers shown on this map. The official lands records of the data providers should be checked for current status on any specific tract of land.





November 2013 Lease Sale

Counties

#### Surface Land Ownership

Bureau of Land Management

Private

State

US Forest Service

# **Huerfano Group 2**

NOTE TO MAP USERS: No warrantee is made by the Bureau of Land Management as to the accuracy, reliability, or completeness of the data layers shown on this map. The official lands records of the data providers should be checked for current status on any specific tract of land.

