FORM 1

DOCUMENTATION OF BLM WILDERNESS INVENTORY FINDINGS ON RECORD:

1. Is there existing BLM wilderness inventory information on all or part of this area?

No \underline{X} (Go to Form 2) Yes_ (if more than one unit is within the area, list the names/numbers of those units.):

- a) Inventory Source: Wilderness Inventory Oregon and Washington 1980
- b) Inventory Unit Name(s)/Number(s):
- c) Map Name(s)/Number(s): Navigational Chart 18421
- d) BLM District(s)/Field Office(s):_Spokane, Wenatchee, San Juan Islands Field Station

2. BLM Inventory Findings on Record:

Existing inventory information regarding wilderness characteristics (if more than one BLM inventory unit is associated with the area, list each unit and answer each question individually for each inventory unit):

Existing inventory information regarding wilderness characteristics¹:

Inventory Source: _ Wilderness Inventory Oregon and Washington 1980

Unit#/ Name	Size (historic acres)	Natural Condition? Y/N	Outstanding Solitude? Y/N	Outstanding Primitive & Unconfined Recreation? Y/N	Supplemental Values? Y/N
	-				

FORM 2

Use additional pages as necessary

DOCUMENTATION OF CURRENT WILDERNESS INVENTORY CONDITIONS

a. Unit Number/Name:

13-77, Unnamed Rocks, Carter Point, Lummi Island

(1) Is the unit of sufficient size?

Yes X

No

Island Rock Rocks

[State the BLM acreage of the unit. Describe the boundaries of the unit (roads, property lines, etc.) If the area meets one of the exceptions to the size criterion, check "Yes" and describe the exception. If more than one inventory unit is involved, list the acreage in each and evaluate each unit/subunit separately. Complete the analysis for (1), (2), (3),(4) and (5) for each unit or sub-unit. If you check "No" above, check "N/A" (Not Applicable) in the remaining boxes below, and you need not provide additional evaluation for the unit or subunit. Use additional space as necessary.]

DESCRIPTION OF CURRENT CONDITIONS: (Include land ownership, location, topography, vegetation features and summary of major human uses/activities).

Ownership: BLM ownership

<u>Location:</u> T36N, R01E, Section 017, and T36N, R02E, Section 06, N4838' 23.76", W122 36' 29.07"

Topography: Unnamed Rocks, (Carter Point) are a series of large to medium rock with a total acreage of less than 1/2 acre. Rocks are exposed at higher tide events.

<u>Vegetation Features:</u> Rocks support a variety of lichens.

Major human uses/ activities: Recreational boating both motorized and non-motorized does occur in the area. Wildlife viewing is excellent in this area for seabirds, marine mammals and other species. Photography is excellent in this area. Sea Kayaking is also excellent in this area. Unnamed Rocks, (Carter Point) are located with 5- 100 feet of Carter Point, headlands, BLM, Lummi Island.

Other items: There are also several USFW San Juan Marine National Wildlife Refuge Wilderness Islands nearby within 2 miles. There is a nearby WADFW Marine mammal marine haul out site, #370.

(2) Is the unit in a natural condition?

Yes X

No

N/A

Description: Unnamed Rocks (Carter Point) all appear natural and are in a natural condition.

(3) Does the unit (or the remainder of the unit if a portion has been excluded due to unnaturalness and the remainder is of sufficient size) have outstanding opportunities for solitude?

Yes X No

N/A

Description: Outstanding opportunities for solitude can be found on the rocks. There are no developments within the immediate area which dominate the landscape. Unnamed Rocks (Carter Point) are supported by the immense backdrop of Carter Point, headlands, BLM lands which are primitive and undeveloped.

(4) Does the unit (or the remainder of the unit if a portion has been excluded due to unnaturalness and the remainder is of sufficient size) have outstanding opportunities for primitive and unconfined recreation?

Yes X

No

N/A

Description: Recreational opportunities are outstanding. Recreational boating both motorized and non-motorized does occur in the area. Wildlife viewing is excellent in this area for seabirds, marine mammals and other species and is outstanding. Photography is excellent in this area and is outstanding. Sea Kayaking is also excellent in this area and is outstanding. Camping and hiking opportunities are outstanding on adjoining low tides events Carter Point headlands, BLM.

(5) Does the unit have supplemental values?

Yes X

No

N/A

Description: Supplemental values for these rocks include a dynamic marine ecological system. The geology of these rocks are part of a unique formation regarding Washington State. Other identified values for these rocks are scientific and scenic. There are also several USFW San Juan Marine National Wildlife Refuge Wilderness Islands nearby within 2 miles. There is a WADFW Marine mammal haul out site #404, nearby. Bald Eagles perching on Carter Point headlands were present during inventory.

Summary of Findings and Conclusion

Unit Name and Number: 13-77, Unnamed Rocks, Carter Point, Lummi Island

Summary

Results of Analysis:

1. Does the area meet any of the size requirements? Yes X No

2. Does the area appear to be natural? Yes X No

3. Does the area offer outstanding opportunities for solitude or a primitive and unconfined type of recreation?

Yes X

No

NA

4. Does the area have supplemental values? Yes X No NA

Conclusion

Check One:

X The area—or a portion of the area—has wilderness character.

The area does not have wilderness character.

Prepared by:

Team Members:

Jerry Magee, Wilderness/ NLCS Lead, 10.22.09

Bob Wick, P&C, CO Coastal National Monument, Northern Coordinator, 10.22.09

Nick Teague, Outdoor Recreation Planner, 10.22.09

Kirsten Anderson, AmeriCorps Volunteer, 10.22.09

(Names, Titles, Date)

Approved by:

Field Manager

Date

This form documents information that constitutes an inventory finding on wilderness characteristics. It does not represent a formal land use allocation or a final agency decision subject to administrative remedies under either 43 CFR parts 4 or 1610.5-2.

H-6300-1-WILDERNESS INVENTORY MAINTENANCE IN BLM OREGON/WASHINGTON


APPENDIX D – PHOTO LOG (modify form as needed)

Photographer(s): _ WA Department of Ecology, Bob Wick


Inventory Area Name & No.: 13-77, Unnamed Rocks, Carter Point, Lummi Island

Date	Frame #	Camera Direction	Description	GPS/UTM Location	Township	Range	Sec.
06.28.2006	04427	Oblique,	Carter Point, Lummi	N4838' 23.76",	T36N	R1E	Sec.06
		W	Island, Cater Point Rocks	W122 36' 29.07"	T36N	R2E	Sec.06
06.28.2006	04550	Oblique,	Carter Point, Lummi	N4838' 23.76",	T36N	R1E	Sec.06
		ENE	Island, Cater Point Rocks	W122 36' 29.07"	T36N	R2E	Sec.06
10.222009	2307	NW	Carter Point, Lummi	N4838' 23.76",	T36N	R1E	Sec.06
			Island, Cater Point Rocks	W122 36' 29.07"	T36N	R2E	Sec.06
10.222009	2310	ENE	Carter Point, Lummi	N4838' 23.76",	T36N	R1E	Sec.06
			Island, Cater Point Rocks	W122 36' 29.07"	T36N	R2E	Sec.06
10.222009	2322	W	Carter Point, Lummi	N4838' 23.76",	T36N	R1E	Sec.06
			Island, Cater Point Rocks	W122 36' 29.07"	T36N	R2E	Sec.06
10.22.,2009	2335	WSW	Carter Point, Lummi	N4838' 23.76",	T36N	R1E	Sec.06
			Island, Cater Point Rocks	W122 36' 29.07"	T36N	R2E	Sec.06
							<u> </u>


7/3/2007



	06.28.2006	04427	Oblique,	Carter Point, Lummi	NI49291 22 76"	T36N	R1E	Sec.06
-	00.28.2000	04427	Oblique,	Carter Form, Lumini	,			Sec.00
			WNW	Island, Cater Point	W122 36' 29.07"	T36N	R2E	Sec.06
1				Rocks				



06.28.2006	04550	Oblique,	Carter Point, Lummi	N4838' 23.76",	T36N	R1E	Sec.06
a a		ENE	Island, Cater Point	W122 36' 29.07"	T36N	R2E	Sec.06
			Rocks				



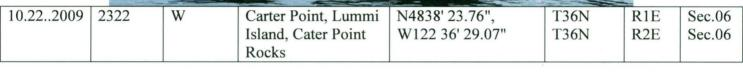
16,

10.222009	2307	NW	Carter Point, Lummi	N4838' 23.76",	T36N	R1E	Sec.06
			Island, Cater Point	W122 36' 29.07"	T36N	R2E	Sec.06
			Rocks		9		



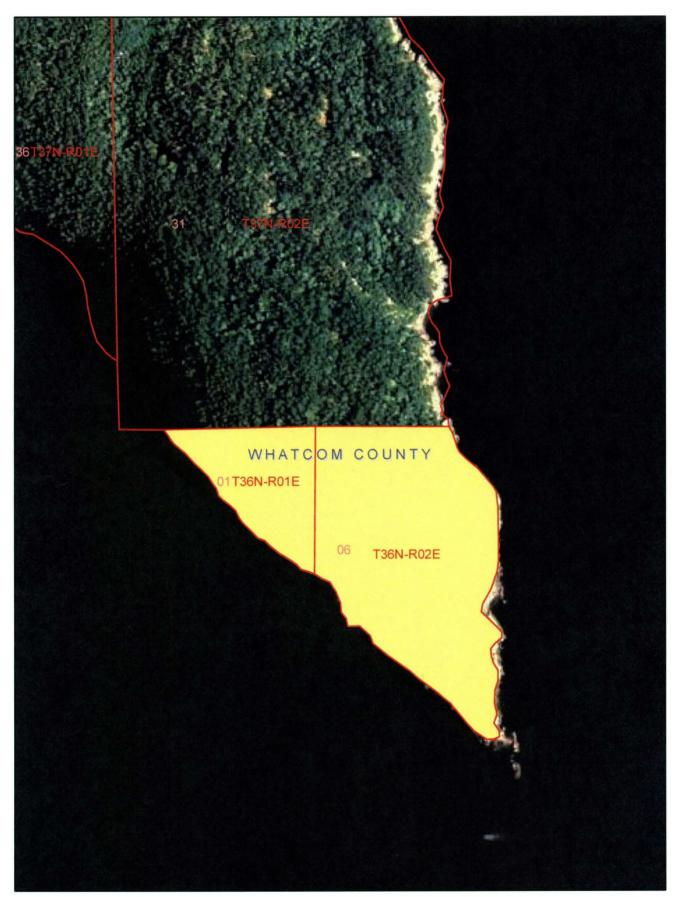
10.222009	2310	ENE	Carter Point, Lummi	N4838' 23.76",	T36N	R1E	Sec.06
			Island, Cater Point	W122 36' 29.07"	T36N	R2E	Sec.06
			Rocks			1	







10.222009	2335	WSW	Carter Point, Lummi	N4838' 23.76",	T36N	R1E	Sec.06
			Island, Cater Point	W122 36' 29.07"	T36N	R2E	Sec.06
			Rocks				



 $13-77,\,Unnamed\,Rocks,\,Carter\,Point,\,Lummi\,Island,\,T36N,\,R01E,\,Section\,017,\,and\,T36N,\,R02E,\,Section\,06,\,N48\,38'\,23.76'',\,W122\,36'\,29.07''$