Year_2009_ Inventory Unit Number/Name: 13-93, Unnamed Rocks, (Eliza Rocks W, E, N)

FORM 1

5.2

DOCUMENTATION OF BLM WILDERNESS INVENTORY FINDINGS ON RECORD:

1. Is there existing BLM wilderness inventory information on all or part of this area?

No X (Go to Form 2) Yes (if more than one unit is within the area, list the names/numbers of those units.):

a) Inventory Source: Wilderness Inventory Oregon and Washington 1980

b) Inventory Unit Name(s)/Number(s):

c) Map Name(s)/Number(s):_Navigational Chart 18421

d) BLM District(s)/Field Office(s):_Spokane, Wenatchee, San Juan Islands Field Station

2. BLM Inventory Findings on Record:

Existing inventory information regarding wilderness characteristics (if more than one BLM inventory unit is associated with the area, list each unit and answer each question individually for each inventory unit):

Existing inventory information regarding wilderness characteristics¹: Inventory Source: _ Wilderness Inventory Oregon and Washington 1980

Unit#/ Name	Size (historic acres)	Natural Condition? Y/N	Outstanding Solitude? Y/N	Outstanding Primitive & Unconfined Recreation? Y/N	Supplemental Values? Y/N

<u>FORM 2</u> Use additional pages as necessary

DOCUMENTATION OF CURRENT WILDERNESS INVENTORY CONDITIONS

a. Unit Number/Name: 13-93, Unnamed Rocks, (Eliza Rocks W, E, N)

No

(1) Is the unit of sufficient size?

Yes X

Island Rock Rocks

[State the BLM acreage of the unit. Describe the boundaries of the unit (roads, property lines, etc.) If the area meets one of the exceptions to the size criterion, check "Yes" and describe the exception. If more than one inventory unit is involved, list the acreage in each and evaluate each unit/subunit separately. Complete the analysis for (1), (2), (3),(4) and (5) for each unit or sub-unit. If you check "No" above, check "N/A" (Not Applicable) in the remaining boxes below, and you need not provide additional evaluation for the unit or subunit. Use additional space as necessary.]

DESCRIPTION OF CURRENT CONDITIONS: (Include land ownership, location, topography, vegetation features and summary of major human uses/activities).

Ownership: BLM ownership.

Location: West Rocks: N48 38' 57.74", W122 35' 32.32" East Rocks: N48 38' 48.15", W122 34' 42.09", North Rocks: N48 39' 39.36", W122 35' 14.14",

<u>Topography:</u> Unnamed Rocks (Eliza Rocks, West, East and North) are a grouping of medium sized rocks totaling less than 1 acre in size. The Rocks are predominately low lying and flat.

<u>Vegetation Features:</u> Unnamed Rocks supports a variety of lichens and seaweeds.

<u>Major human uses/ activities:</u> Recreational boating both motorized and nonmotorized does occur in the area. Wildlife viewing is excellent in this area for seabirds, marine mammals and other species. Sea Kayaking is also excellent in this area. Unnamed Rocks are located just offshore, approximately 20- 100', from Eliza Island on the west, east and north shore. The grouping of north and west rocks are connected to Eliza Island during low tide events.

<u>Other items:</u> Access is best using small non motorized human powered water craft due to numerous submerged rocks in the area and shoreline of Eliza Island. Best access is during low tide. There is WADFW Marine mammal haul out site nearby, site #276.

(2) Is the unit in a natural condition? Yes X No N/A

Description: Unnamed Rocks appear natural and are in a natural condition.

(3) Does the unit (or the remainder of the unit if a portion has been excluded due to unnaturalness and the remainder is of sufficient size) have outstanding opportunities for solitude?

Yes X (north rocks) No X (west and east rocks) N/A

Description: Unnamed north Rocks do provide outstanding opportunities for solitude. The undeveloped north shoreline of Eliza Island along with the broad Hale Passage and Bellingham Bay dominates the landscape and provides outstanding opportunities for solitude. Unnamed west and east Rocks do not provide outstanding opportunities for solitude. The developed shorelines of Eliza Island dominates the immediate landscape and does not provide outstanding opportunities for solitude

(4) Does the unit (or the remainder of the unit if a portion has been excluded due to unnaturalness and the remainder is of sufficient size) have outstanding opportunities for primitive and unconfined recreation?

Yes No X N/A

Description: Motorized and non-motorized boating occurs in the area and is excellent. Outstanding opportunities for primitive and unconfined recreation cannot be found on these unnamed rocks. Sea kayaking, tide pooling, wildlife viewing, and photography are excellent however the small size of the rocks do not provide opportunities for primitive and unconfined recreation. The smaller Rocks are predominately submerged during higher tide events.

(5) Does the unit have supplemental values?

Yes X No N/A

Description: Supplemental values for these Unnamed Rocks include a dynamic marine ecological system. The geology of these Rocks are part of a unique formation regarding Washington State. Other identified values for these Rocks are wildlife, scientific, scenic and cultural.

Summary of Findings and Conclusion

Unit Name and Number: 13-93, Unnamed Rocks, (Eliza Rocks W, E, N)

Summary Results of Analysis:		1	
1. Does the area meet any of the size requirements?	Yes X	No	
2. Does the area appear to be natural?	Yes X	No	
 3. Does the area offer outstanding opportunities for unconfined type of recreation? (west and east rocks) NA 	solitude or Yes X (noi	-	No X
4. Does the area have supplemental values? X (west and east rocks)	Yes X	No	NA
Conclusion Check One:			
X The area—or a portion of the area—has wilderner ***Eliza North rocks	ss character		
X The area does not have wilderness character. ***Eliza west and east rocks			
Prepared by: Team Members:			
Nick Teague, Outdoor Recreation Planner, 02.04.10 Carla Chalker, Lopez Island Conservation Corps, Volunteer (Names, Titles, Date)	, 02.04.10		
Approved by: And The Markle	9/2011	2	

Enda J. Cales - Markle 9/25/12 Date

Field Manager

This form documents information that constitutes an inventory finding on wilderness characteristics. It does not represent a formal land use allocation or a final agency decision subject to administrative remedies under either 43 CFR parts 4 or 1610.5-2.

H-6300-1-WILDERNESS INVENTORY MAINTENANCE IN BLM OREGON/WASHINGTON

APPENDIX D – PHOTO LOG (modify form as needed)


Photographer(s): _WA Department of Ecology


;

Inventory Area Name & No.: _13-93, Unnamed Rocks, (Eliza Rocks W, E, N)

Date	Frame #	Camera Direction	Description	GPS/UTM Location	Township	Range	Sec.
06.28.2006	04555	Oblique, N	South shore of Eliza Island, small grouping of rocks, 2 each	East Rocks: N48 38' 48.15", W122 34' 42.09",	T36N	R2E	Sec.5
06.28.2006	04556	Oblique, NNW	South shore of Eliza Island, small grouping of rocks, 2 each	East Rocks: N48 38' 48.15", W122 34' 42.09	T36N	R2E	Sec.5
06.28.2006	04557	Oblique, NW	South shore of Eliza Island, small grouping of rocks, 2 each	East Rocks: N48 38' 48.15", W122 34' 42.09",	T36N	R2E	Sec.5
6.28.2006	04564	Oblique, W	North shore of Eliza Island, small grouping of rocks, 2 each	North Rocks: N48 39' 39.36", W122 35' 14.14"	T36N	R2E	Sec.5
06.28.2006	04565	Oblique, SE	North shore of Eliza Island, small grouping of rocks, 2 each	North Rocks: N48 39' 39.36", W122 35' 14.14"	T36N	R2E	Sec.5
06.28.2006	04565	Oblique, SE	North shore of Eliza Island, small grouping of rocks, 2 each	North Rocks: N48 39' 39.36", W122 35' 14.14"	T36N	R2E	Sec.5
06.28.2006	04574	Oblique, ESE	West shore of Eliza Island, small grouping of rocks, 2 each	West Rocks: N48 38' 57.74", W122 35' 32.32"	T36N	R2E	Sec.5
06.28.2006	04575	Oblique, N	West shore of Eliza Island, small grouping of rocks, 2 each	West Rocks: N48 38' 57.74", W122 35' 32.32"	T36N	R2E	Sec.5

/2007





06.28.2006	04556	Oblique, NNW	South shore of Eliza Island, small	East Rocks: N48 38' 48.15", W122 34'	T36N	R2E	Sec.5
			grouping of rocks, 2 each	42.09"			


06.28.2006	04557	Oblique, NW	Southeast shore of Eliza Island, small	East Rocks: N48 38' 48.15", W122 34'	T36N	R2E	1

each		06.28.2006	04557	NW	Southeast shore of Eliza Island, small grouping of rocks, 2 each	East Rocks: N48 38' 48.15", W122 34' 42.09"	136N	R2E	Sec.5
------	--	------------	-------	----	---	---	------	-----	-------



06.28.2006	04564	Oblique,	North shore of Eliza	North Rocks: N48	T36N	R2E	Sec.5
		W	Island, small	39' 39.36", W122 35'			
			grouping of rocks, 2	14.14"			
			each				

			6/28/2006 3:				
06.28.2006	04565	Oblique, SE	North shore of Eliza Island, small grouping of rocks, 2	North Rocks: N48 39' 39.36", W122 35' 14.14"	T36N	R2E	Sec.5

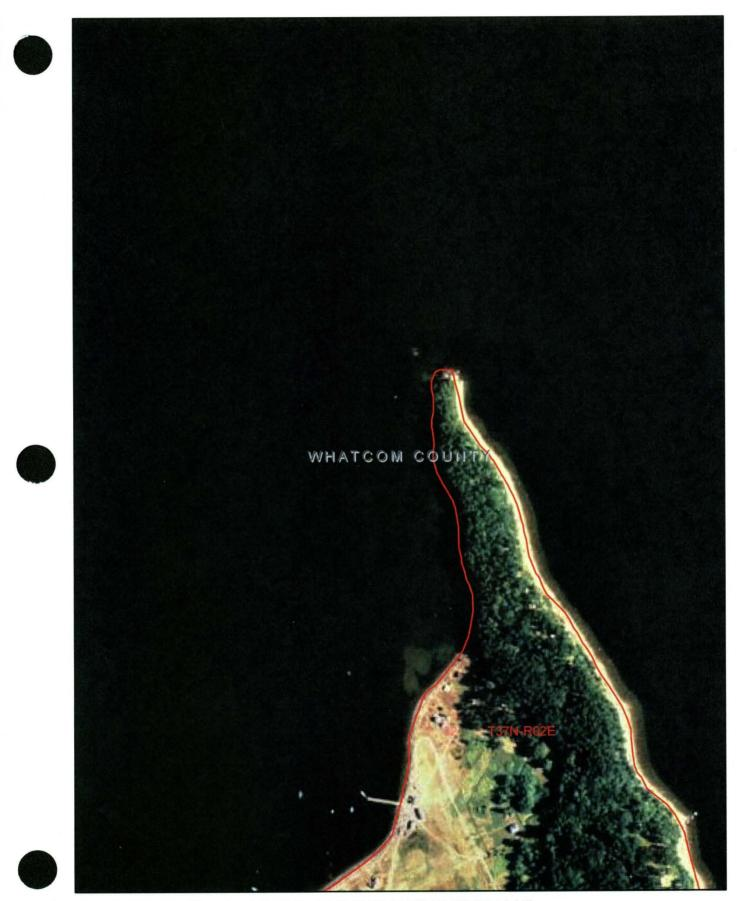


each

				OD PM			
06.28.2006	04575	Oblique, N	West shore of Eliza Island, small grouping of rocks, 2	West Rocks: N48 38' 57.74", W122 35' 32.32"	T36N	R2E	Sec.5







13-93, Unnamed Rocks, Eliza Island, North Rocks, N 48 39' 39.36", W 122 35' 14.14"