

### 2008 John Day Basin Wilderness Character Evaluation Form

 $\label{lem:wilderness} \begin{tabular}{ll} Wilderness Character Evaluation For: & OR-054-018/Clarno South Inventory \\ Unit \end{tabular}$ 

a) Inve	_	<u>N/A</u>			
c) Map	Name(s)/Num	ne(s)/Number(s): ber(s):N/A eld Office(s):	****		
		Natural	Outstanding	Outstanding	Supplemental
Jnit#/ Name	Size (historic acres)	Condition? Y/N	Solitude? Y/N	Primitive & Unconfined Recreation?	Values? Y/N
	(historic	Condition?	Solitude?	Unconfined Recreation?	Values?

Unit#/ Name	Size (acres)	Natural Condition? Y/N/NA	Outstanding Solitude? Y/N/NA	Outstanding Primitive & Unconfined Recreation? Y/N/NA	Supplemental Values? Y/N/NA
OR-05-018 Clarno South	3,993	N/A	N/A	N/A	N/A

Check One:
$\underline{X}$ Area reviewed lacks sufficient size and does not meet one of the exceptions for small size.
The area-or a portion of the area-has wilderness character.
The area does not have wilderness character.
(1) Describe current conditions: (Include boundary features, land ownership, size, location, copography, vegetation features and summary of major human uses/activities).
The inventory unit is located in Wasco County, Oregon, south of State Route 218, adjacent to the community of Clarno. The unit is bordered on the north by a paved highway, State Route 218, and on all other sides by private lands. At 3,993 acres in size, the Clarno South unit lacks sufficient size to be considered as wilderness, and does not meet one of the exceptions for small size.
<b>Location of Unit</b> : Portions or all of public lands in T 7 S., R 18 E. section 36; T 7 S., R 19 E., Section 31; T 8 S., R 18 E., Sections 1, 12, and 13; T 8 S., R 19 E., Sections 4, 5, 6, 7, 8, 9, 17, 18, 20.
(2) Is the unit in a natural condition?  Yes No NA_X  Describe:
(3) Does the unit have outstanding opportunities for solitude?  Yes No NA _X  Description:
(4) Does the unit have outstanding opportunities for primitive and unconfined recreation?  Yes No NAX  Description:
(5) Does the unit have supplemental values?  Yes No NAX  Description:

Prepared by:

<u>Team Members:</u> (Names, Titles, Date)

Initial Review Aug. 14, 2007 by: Heidi Mottl (Recreation/Wilderness), Teal Purrington (NEPA/Planning), Dorothy Thomas (GIS), Anna Smith (Hydrology), Mike Tietmeyer (Range), Dan Tippy (Assistant Field Manager), Rick Demmer (Riparian), Monte Kuk (Wildlife), Robert Vidourek (Forestry), Mike Williams (Planning), Berry Phelps (Recreation), Craig Obermiller (Range), John Morris (Fish), Dana Cork (Transportation), Christina M. Welch (Field Manager), Don Tschida (Fire), Gavin Hoban (GIS), John Zancanella (Cultural), JoAnne Armson (Plants).

Realty/Mineral Records researched by Timothy Finger, BLM Wilderness Specialist on detail from Richland, UT, October, 2008.

Approved by:

Oct. 31, 200

Date

This form documents information that constitutes an inventory finding on wilderness characteristics. It does not represent a formal land use allocation or a final agency decision subject to administrative remedies under either 43 CFR parts 4 or 1610.5-2.

### PURPOSE:

This addendum provides signatory authority across gaps in supervisory oversight in the preparation process.

### **DISCUSSION:**

Further study has been conducted to validate the findings approved by the original signator, Christina Welch. As the new Field Manger for the Resource Area and Ms. Welch's replacement I have been briefed by the specialists assigned on the contents and underlying rationale for the findings contained in this document. I approve these findings with my signature below.

**APPROVED BY:** 

SIGNATURE SIGNATURE

Thursday, July 08, 2010

### REFERENCES

### 1. Realty program

a. Master title Plats

T 7 S., R 18 E.

T 7 S., R 19 E.

T 8 S., R 18 E.

T 8 S., R 19 E.

- b. Case Files OR 01923, OR 015772
- c. Executive Order (07/2/1910)
- d. BLM LR 2000 Record.
- e. Case File OR 49206 land exchange

### 2. Mineral Program

Public Law 167 (July 23, 1955). Restriction of use of Unpatented Mining Claims.

43 CFR 3710

BLM Oil and gas Leases.

### 3. GIS Program

USGS National Map project

BLM GIS data

BLM Lower John Day River public lands map, June 1991

Google Earth Commercial Mapping System

### The BLM has identified the following man-made features:

A road forms a portion of the northern boundary (OR 01923). This is not within the unit.

Portions of the unit have been leased for potential oil and gas development.

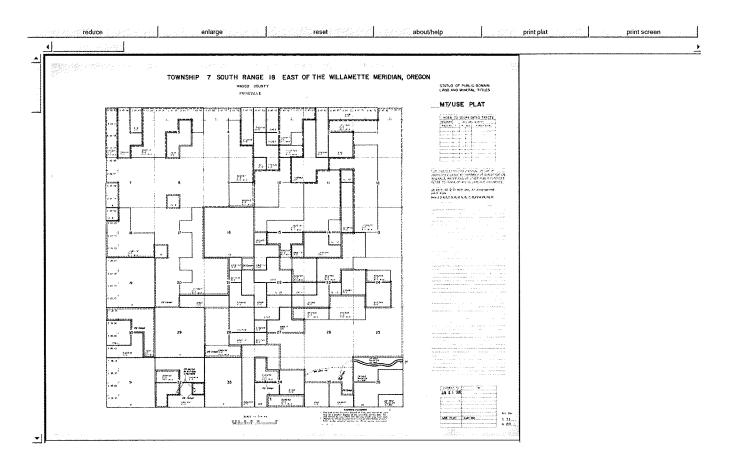
There is an Executive Order (07/2/1910) establishing a 40 acre portion of the unit as a potential power site reserve.

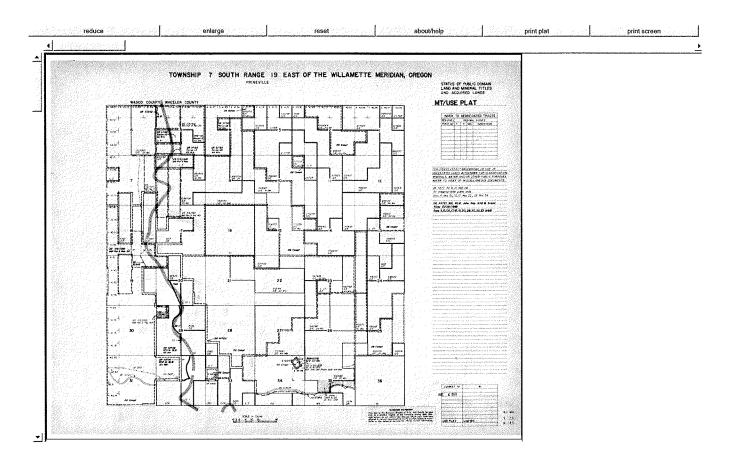
There is a ROW (OR 015772) which crosses a portion of the unit.

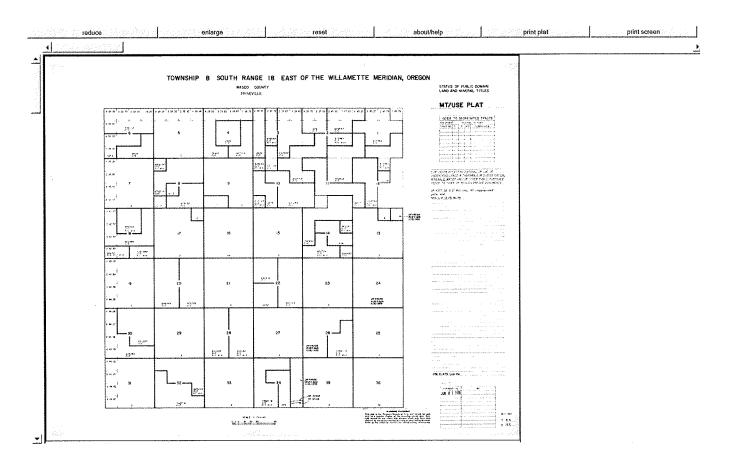
### **Team Comments – 8/14/07:**

**Phelps** –Area is irregularly shaped, not a wilderness in previous wilderness.

**Tippy** - State Parks is proposing a trail system in conjunction with a land acquisition.

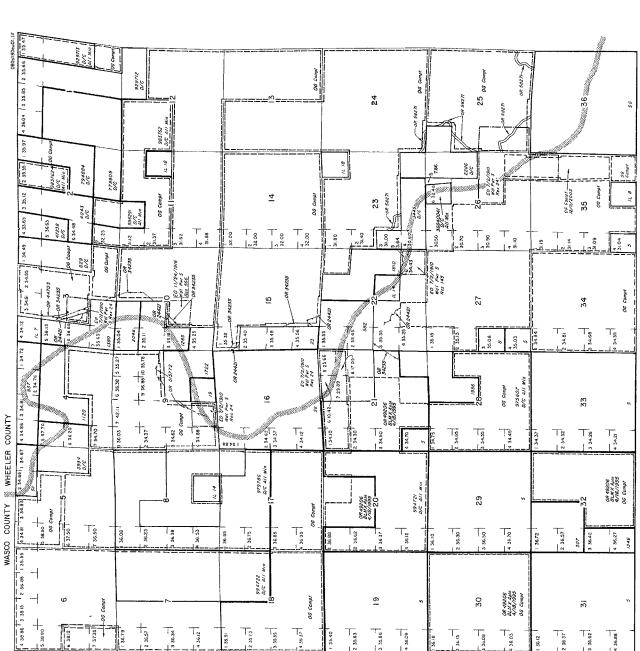






## OF THE WILLAMETTE MERIDIAN, OREGON RANGE 19 EAST 8 SOUTH TOWNSHIP

PRINEVILLE DISTRICT



STATUS OF PUBLIC DOMAIN LAND AND MINERAL TITLES

## MT/USE PLAT

INDEX TO SEGREGATED TRACTS RESWACT TRACT NO 1 R SEC SUDWISION	TO BE ADDRESS AFFECTION BROWNER OF A SECURIOR BROWNER A SECURIOR BROWNER OF A SECURIOR BROWNER OF A SECURIOR BROWNER A SECURIOR BROWNER OF A SECURIOR BROWNER A SECUR	0P 4472) Will BLM JAIN DOY WILL B Steins Brest 19,728/1988 Seet S, 4,5,9,10,15,16,22,23,25,26,35,30 Mag
---	--	---

	Marian account of the service of the
CONVERT JPEG: 04/27/2001	BY. H. GISCH
LAST UPDATE: 04/06/2006	BY: D. LEAVENWORTH
POSTED TO PUBLIC RECORDS. 05/15/2006	2006
SURVEYED TOWNSHIP	
SURVEYED COORDINATE SOURCE	
GCDB NAD 83 CURRENT TO	N/A
IMAGE SOURCE.	SCANNED ORIGINAL MTP
PROJECTION	N/A
COORDINATE ELEVATION	N/A
SOURCE FOR METES & BOUNDS:	N/A

	LAST UPDATE: 04/06/2006 BY: D. LE	H.
	POSTED TO PUBLIC RECORDS: 05/15/2006	
A	SURVEYED TOWNSHIP	
	SURVEYED COORDINATE SOURCE	
	GCDB NAD 83 CURRENT TO N/	N/A
	IMAGE SOURCE. SC	SCAN
	PROJECTION N/	Á
	COORDINATE ELEVATION N/	N/4
	SOURCE FOR METES & BOUNDS: N/	ΑŅ
	NOTES	
	USE PLAT. Lobs Min	

Run Time: 11:56 AM

# UNITED STATES DEPARTMENT OF THE INTERIOR BUREAU OF LAND MANAGEMENT MINING CLAIM GEOGRAPHIC REPORT LIST OF MINING CLAIMS BY SECTION

Run Date:

06/04/2010 Page 1 of 2

### 33 0070S 0180E 036 MER TWP RNG SEC

<u>Serial Num</u> ORMC142511 ORMC145869	MER TW 33 00708	ORMC165685	ORMC165685	ORMC165685	ORMC165685	ORMC165668	ORMC165668	ORMC165668	ORMC165668	ORMC165291	ORMC165290	ORMC165289	ORMC152663	ORMC145096	ORMC145096	ORMC144236	ORMC144235	ORMC142486	ORMC142486	ORMC142485	ORMC142485	ORMC142484	<u>Serial Num</u> ORMC142484
Quad NVV	MER TWP RNG SEC 33 0070S 0190E 031	NE NE	Z <sub>m</sub>	NE	NE	WW	NW	NW	WW	NE	NE	NE	NE	NW	WW	NE	NE NW	NW	WW	NE	NE	NE	Quad NE
Claim Name/Number SB #28 SB #45		SFC 83	SFC 83	SFC 83	SFC 83	SFC 66	SFC 66	SFC 66	SFC 66	SFC #60	SFC #59	SFC #58	SB#1	SB #44	SB #44	JD #25	JD #24	SB #3	SB #3	SB #2	SB #2	SB #1	Claim Name/Number SB #1
<u>Claimant(s)</u> HEMMER JOHN K HEMMER JOHN K		PERTTU RAUNO	PERTTU JAN	BROWN JANIECE	BROWN DAVID	PERTTU RAUNO	PERTTU JAN	BROWN JANIECE	BROWN DAVID	SOREFOOT CREEK MINING COMPANY	SOREFOOT CREEK MINING COMPANY	SOREFOOT CREEK MINING COMPANY	HEMMER JOHN K	SUMISEKI USA INC	RALLS BEVERLEY K	RALLS RUSSELL J	RALLS RUSSELL J	SUMISEKI USA INC	RALLS BEVERLEY K	SUMISEKI USA INC	RALLS BEVERLEY K	RALLS RUSSELL J	Claimant(s) RALLS BEVERLEY K
Case         Case           Lead File         Type         Status           ORMC142484         384201         ACTIVE           ORMC145869         384201         ACTIVE		ORMC165663 384201 CLOSED	ORMC165232 384201 CLOSED	ORMC165232 384201 CLOSED	ORMC165232 384201 CLOSED	ORMC152663 384201 ACTIVE	384201 CLOSED	384201 CLOSED	ORMC144229 384101 CLOSED	ORMC144229 384101 CLOSED	ORMC142484 384201 CLOSED	Case Lead File Type Status ORMC142484 384201 CLOSED											
Loc Dt Last A: 06/07/1992 03/20/1993		12/08/2009	12/08/2009	12/08/2009	12/08/2009	12/07/2009	12/07/2009	12/07/2009	12/07/2009	08/07/2009	08/07/2009	08/07/2009	03/05/1997	09/11/1992	09/11/1992	07/11/1992	07/10/1992	06/05/1992	06/05/1992	06/05/1992	06/05/1992	06/05/1992	Loc Dt Last As 06/05/1992
Last Assessment 2010 2010		2010	2010	2010	2010	2010	2010	2010	2010	2010	2010	2010	2010	1994	1994	0000	0000	1994	1994	1994	1994	1997	Last Assessment 1997

NO WARRANTY IS MADE BY BLM FOR USE OF THE DATA FOR PURPOSES NOT INTENDED BY BLM

### 11:56 AM

# UNITED STATES DEPARTMENT OF THE INTERIO BUREAU OF LAND MANAGEMENT MINING CLAIM GEOGRAPHIC REPORT LIST OF MINING CLAIMS BY SECTION

Run Date:

06/04/2010 Page 2 of 2

				Case		
Serial Num	Quad	Claim Name/Number	Claimant(s)	Lead File Type Status	Loc Dt Las	Last Assessment
ORMC145871	NE	SB #47	HEMMER JOHN K	ORMC145869 384201 ACTIVE	03/20/1993	2010
ORMC145872	NE NW	SB #48	HEMMER JOHN K	ORMC145869 384201 ACTIVE	03/20/1993	2010
ORMC165281	NET .	SFC #50	SOREFOOT CREEK MINING COMPANY	ORMC165232 384201 ACTIVE	08/07/2009	2010
ORMC165282	NE	SFC #51	SOREFOOT CREEK MINING COMPANY	ORMC165232 384201 ACTIVE	08/07/2009	2010
ORMC165283	NE	SFC #52	SOREFOOT CREEK MINING COMPANY	ORMC165232 384201 ACTIVE	08/07/2009	2010
ORMC165284	WW	SFC #53	SOREFOOT CREEK MINING COMPANY	ORMC165232 384201 ACTIVE	08/07/2009	2010
ORMC165285	WW	SFC #54	SOREFOOT CREEK MINING COMPANY	ORMC165232 384201 ACTIVE	08/07/2009	2010
ORMC165286	WW	SFC #55	SOREFOOT CREEK MINING COMPANY	ORMC165232 384201 ACTIVE	08/07/2009	2010
ORMC165287	WW	SFC #56	SOREFOOT CREEK MINING COMPANY	ORMC165232 384201 ACTIVE	08/07/2009	2010
ORMC165288	WN	SFC #57	SOREFOOT CREEK MINING COMPANY	ORMC165232 384201 ACTIVE	08/07/2009	2010
ORMC165665	NE	SFC 63	BROWN DAVID	ORMC165663 384201 ACTIVE	12/07/2009	2010
ORMC165665	NE	SFC 63	BROWN JANIECE	ORMC165663 384201 ACTIVE	12/07/2009	2010
ORMC165665	NE	SFC 63	PERTTU JAN	ORMC165663 384201 ACTIVE	12/07/2009	2010
ORMC165665	NE	SFC 63	PERTTU RAUNO	ORMC165663 384201 ACTIVE	12/07/2009	2010
ORMC165666	WN	SFC 64	BROWN DAVID	ORMC165663 384201 ACTIVE	12/07/2009	2010
ORMC165666	WW	SFC 64	BROWN JANIECE	ORMC165663 384201 ACTIVE	12/07/2009	2010
ORMC165666	NN	SFC 64	PERTTU JAN	ORMC165663 384201 ACTIVE	12/07/2009	2010
ORMC165666	WW	SFC 64	PERTTU RAUNO	ORMC165663 384201 ACTIVE	12/07/2009	2010

