

WILDWOOD RECREATION SITE

The Bureau of Land Management
Northwest Oregon District



WELCOME TO WILDWOOD RECREATION SITE!

Welcome to BLM's Wildwood Recreation Site! Nestled at the base of Mount Hood, the Salmon Wild and Scenic River flows through Wildwood in the heart of one of Oregon's most iconic regions. This 560-acre forested park features the innovative Cascade Streamwatch and Wetland Boardwalk interpretive trails. Wildwood also provides outstanding facilities for day-use recreation such as covered shelters, outdoor kitchens, scenic picnic sites, ball fields and a playground. The park is ideal for large groups and those looking to learn more about the fascinating watersheds of the Cascade Range.



KNOW BEFORE YOU GO

- ✓ **OPEN HOURS:** Wildwood is open from sunrise to sunset from the first weekend in April to mid-November.
- ✓ **FEES:** \$5 for cars, \$10 for buses (10-20 passengers), and \$20 for buses (20+ passengers).
- ✓ **GROUP PICNIC SHELTERS:** offer outdoor picnic kitchens, athletic fields and other recreation activities. For reservations go to recreation.gov or call 1-877-444-6777.
- ✓ **ACCESSIBILITY:** Enjoy 2.5 miles of universally accessible paved trails. Bikes Allowed on trails except on the Wetland Boardwalk.

DIRECTIONS

From Portland travel 40 miles east on US Hwy 26. Wildwood is located on the south side of Hwy 26 near mile marker 39.

CONTACT INFO



1717 Fabry Rd SE
Salem, OR 97306
503-375-5646
BLM_OR_NO_Mail@blm.gov

















POINT OF INTEREST

The Sandy Ridge Trail offers some of the best downhill mountain biking in the Pacific Northwest!



WILDWOOD RECREATION SITE

LEGEND

-  Barrier-Free Restrooms
-  Fish Viewing Chamber
-  Interpretive Trail
-  Information (Topographic Relief Model - Mt. Hood Watersheds)
-  Picnic Shelter (reserve Only)
-  Picnic Gazebo
-  Amphitheater
-  Picnic Kitchen (reserve Only)
-  Cascade Streamwatch Trail (barrier-free)
-  Paved Road or Path (barrier-free)
-  Wetlands Trail (barrier-free)
-  Hiking Trail
-  Foot Bridge
-  ★1.5 mi★ Trail Distance Between Stars
-  BLM
-  Private or Other

M00-00-21

To Mount Hood
RV Village

Trail to
Salmon River

0.5 mile loop

1.5 miles

0.3 miles

Family Picnic Area

Salmon River

Trailhead Area

River

Sixes

Creek

Boulder Ridge Trail to USFS
Salmon-Huckleberry
Wilderness

Park
Headquarters

Playground

Baseball
Diamond

Mountain
View

Old Mill
Nature Trail

**Group
Picnic Area**
Pioneer

To Welch's

Barlow Road
Historical
Marker

Fee
Site

