Welcome to the Green River

We hope you enjoy your visit! The Green River offers many opportunities to get out into nature and fish, camp, hike, and watch wildlife. Its beauty may leave you breathless.

Recreation Use Fee

A Flaming Gorge Use Pass is required for anyone accessing the river corridor, or using the day use areas, at Spillway and Little Hole.

Display the pass in your vehicle windshield. You may purchase a pass at the Flaming Gorge Dam Visitor Center, nearby vendors, or Forest Service offices in Manila and Vernal, Utah.

National Passes (Annual, Senior, Access, and Volunteer) are honored in lieu of the Flaming Gorge Use Pass.

Permits are required only for commercial outfitters and guides floating the river.

Important Things To Know:

- Be prepared to take care of yourself—even in an emergency. This is a remote area, with little if any cell phone service. There is a credit card pay phone at the Bridge Hollow Boat Ramp (just west of campsite #16). Rangers are only occasionally present along the river (for example, at the John Jarvie Historic Site, also west of #16).
- Bring water and food to stay hydrated and energized. Purify all drinking water taken from natural sources.
- Dress appropriately for your activities. Know how to use your equipment.
- Be prepared for weather conditions to change at any time—on the land and the water!
- Unsecured abandoned mines may be present near the trails. For your safety, never enter an abandoned mine.

FLOATING AND FISHING THE GREEN RIVER

The Green River below Flaming Gorge Dam is a worldclass, Blue Ribbon trout fishery. Visitors also enjoy floating the river and camping and hiking along its banks. (River sections A through B can typically be loated in a day; River Section C requires at least 2 days.)

Be Prepared. The River Can Be Dangerous.

Without warning, the river can rise up, flow MUCH harder, and knock you off your feet—even close to the noreline! It's easy to lose your balance on slippery rocks and in strong currents. Anyone can be swept downstream, including people experienced on the river.

Use safety equipment correctly, and know what to do if you get swept into the water. (Watch instructional videos, etc.). Only limited safety information is provided here. Your safety is YOUR responsibilit

Boating Equipment

- Boaters must wear PERSONAL FLOTATION DEVICES (PFDs) on the river from Spillway to campsite #12 and from campsite #15 to 100 yards below Taylor Flat Bridge. Wearing a PFD when floating any section of the river is recommended. Inflatable PFDs are not allowed.
- Canoes must have FLOTATION BAGS or similar devices on board equal in size to 1/3 of the canoe's interior.
- Each watercraft should have a spare OAR/PADDLE, BAILING DEVICE, and THROW ROPE (and a selfcontained toilet if camping overnight).
- NOTE: Flotation tubes are not recommended on any river section.

Help stop invasive New Zealand mudsnails in their tracks by scrubbing river gear (including footwear and boats), rinsing items with water (preferably hot), and letting them dry before leaving the area.

Visit here first!

Flow information may be obtained by calling (801) 539-1311 or visiting cbrfc.noaa.gov/rec/rec.php.

Make sure you're legal! A Utah fishing license is required and may be purchased online, at a partner retail store, or at a Utah DWR office. wildlife.utah.gov/fishing-in-utah

Store your fishing license on your phone with the Utah Hunting and Fishing app. *wildlife.utah.gov/mobileapp*

Wading Equipment (recommended)

- POLARIZED SUNGLASSES They help you see what is under the water.
- Tightly cinched WAIST BELT and CHEST BELT over waders They can delay waders from filling with water and pulling you under
- WADING STAFF. Essential for stability and for probing water dept
- WADING BOOTS. They help stabil you on river bott rocks.
- WATER BOTTLE. Staying hydrated helps you mainta focus.

campsites offer a table and fire ring. See additional camping information on back. Registration Some campsites may be reserved in advance at recreation.gov (see map listing); search for Green River Float-In Campsites, UT. Registration for walkin campsites must be made on the first day of use. Register on the Little Hole Camp Registration Board on a first-come, first-served basis.

CAMPING

Campgrounds in river sections B and C provide easy river access while visitors enjoy floating and fishing along the Green River. Additional camping options in the surrounding area may also be available.

- River Section A No camping allowed
- River Section B Camping restricted to listed sites; portable toilets required
- River Section C Camping allowed anywhere on BLM land along the river; portable toilets recommended

All campsites listed in River Section B include a table, fire ring, tent pads, and benches. Some River Section C

Leave No Trace Seven Principles





Plan Ahead Durable Surfaces and Prepare









pose of Waste

Properly

Leave What

You Find



JOHN JARVIE HISTORIC SITE

n 1880 Scotsman John Jarvie settled n the north bank of the Green River nd opened the only general store for miles around. He later became the community's postmaster and operated a ferry across the river. The site boasts a replica of his store, along with an original blacksmith shop and corral, a large stone building, and a replica of a dugout said to have occasionally hidden some of the West's most infamous outlaws.



Irace

Take Only Pictures Leave Only Footprints

TRAILS

Little Hole National **Recreation Trail**

Of the many trails enjoyed near the Green River, the most traveled is the Little Hole National Recreation Trail. The trail meanders beside the Green River from Spillway to Little Hole for 7.2 miles (one way). Hikers will enjoy this trail for fishing access, wildlife watching, and beautiful scenery.



lountain biking is permitted on the Little Hole National Recreation Trail from Labor Day through March 31 only.


No camping, fires, or horse use is permitted along this trail.




Horse-Friendly Trails

Creek Trail.

Horses are not permitted in designated fee campsites (see map listing). Reservations for overnight use of the public horse corrals near John Jarvie Historic Site can be made by calling (435) 885-3307.






Popular horseback riding trails include: Fishermen's Trail, Green River Trail, Home Mountain Trail, and Sears

The U.S. Department of Agriculture (USDA) prohibits discrimination in all its programs and activities on the basis of race, color, national origin, sex, eligion, age, disability, political beliefs, sexual orientation, or marital or amily status. (Not all prohibited bases apply to all programs.) Persons with

Floating the **Green River**

From Flaming Gorge Dam to the Utah/Colorado State Line




U.S. Department of the Interior • Bureau of Land Management U.S. Department of Agriculture • Forest Service



Visitor Information





4WD/High Clearance Recommended

Backcountry Byway (paved, unpaved, 4WD)

Trails

Land Manager

Bureau of Land Management (BLM) 🛑 BLM Wilderness Study Area 🛛 🚺 State Forest Service Fish & Wildlife Service Private

State Wildlife Reserve

rea of Critical Environmental oncern (ACEC)

n ACEC is an area where special management attention is needed protect, and prevent irreparable damage to, important historical, cultura d scenic values, fish, or wildlife resources or other natural systems or ses; or to protect human life and safety from natural hazards.

ver sections B and C on this map are suitable for inclusion in the Natio Wild and Scenic Rivers System; only Congress can designate a Wild and Scenic River. The BLM manages these sections to protect the river's free-lowing nature and associated values.

RIVER SECTION A

ASHLEY NATIONAL FOREST



ROAD CONDITIONS CHANGE RAPIDLY

Wet weather can make some roads impassable for days. Unmaintained, rocky roads may not be passable by low-clearance vehicles in any weather. Stay within your vehicle's limits.

This map is georeferenced.

Before you go, visit avenzamaps.com to download a map to your mobile device that will be accessible without Internet access.

Bureau of Land Management (BLM), Vernal Field Office 170 S. 500 E. Vernal, UT / (435) 781-4400

Flaming Gorge National Recreation Area, Ashley National Forest 25 W. Hwy 43 Manila, UT / (435) 784-3445

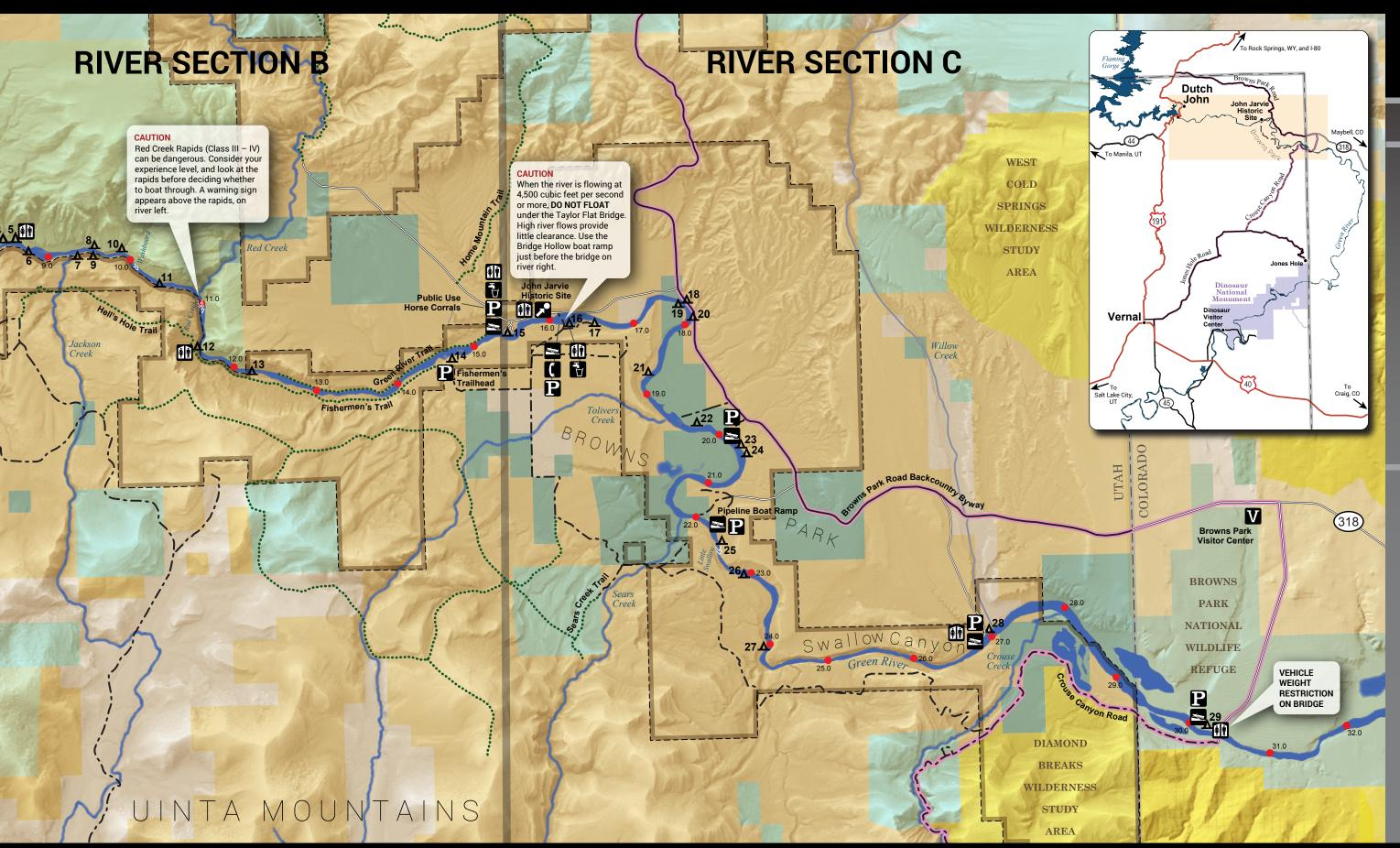
Utah Division of Wildlife Resources (DWR), https://wildlife.utah.gov

DISCLAIMER: This information is provided as a courtesy only. No warranty, expressed or implied, is made regarding the current validity of this information. Neither the BLM nor the U.S. Forest Service is liable for any incidents arising from the use of the information presented here. Each user is solely responsible for his or her own safety. These locations are approximate. Some sites listed in the resource management plan are inaccessible and are not labeled on this map. This map does not set policy. Produced 2019.



NORTH

Certain facilities are accessible at Spillway, Little Hole, John Jarvie Historic Site, and campsites #15, #16, #28, and #29. and campsites #15, #16, #28, and #29.



CAMPSITES along the Green River

River Section A – No camping allowed



 Δ 1. Stonefly I & II (river left), Mile 8.2 Λ \$ Δ 2. Sand (river left), Mile 8.3 Λ * 3. Bootleg (river left), Mile 8.3 🔺 💲 * 4. Cats Paw (river left), Mile 8.5 🔨 💲 * 5. Cottonwood (river left), Mile 8.5 🔨 💲 🚺 Δ 6. Grasshopper I & II (river right), Mile 8.7 Λ Δ 7. Jackson Creek (river right), Mile 9.4 \triangle 5 * 8. Trails End (river left), Mile 9.6 🔨 💲 Δ9. Cicada (river right), Mile 9.6 🔼 💲 * 10. Big Pine I & II (river left), Mile 9.9 🔼 💲 Δ11. Pugmire Pocket (river right), Mile 10.4 📐 💲 Δ12. Red Creek Rapid I & II (river right), Mile 11.5 🔺 💲 航 Δ 13. Tree Tops (river right), Mile 12.2 \frown Δ 14. Fire Flat (river right), Mile 14.8

River Section C – Camping allowed anywhere on BLM land along the river; portable toilets

- † 15. Indian Crossing (river left), Mile 15.4 🔺 💲 🛍 독 P 😽 † 16. Bridge Hollow (aka Taylor Flat Bridge) (river right), Mile 16.2 17. Beaver Dam (river right), Mile 16.6 18. Riverside (river left), Mile 17.8 🗡
- 19. Riverbend (river right), Mile 17.8
- 20. Roadside (river left), Mile 17.9
- 21. Airstrip (river right), Mile 18.8
- 22. Elm Grove (river left), Mile 19.7
- 23. Lone Tree (aka Burned Tree) (river left), Mile 20.2 🔺 🔤
- 24. Island View (river left), Mile 20.4
- 25. Little Swallow (river left), Mile 22.4 📐 🔤
- 26. Big Tree (river right), Mile 22.9 🔨
- 27. Rye Grass (river right), Mile 24.1
- 28. Swallow Canyon (river left), Mile 27.0 📐 🚹 독 P
- 29. Swinging Bridge (river left), Mile 30.3 🛕 🛍 🔤 P