
COLORADO NORTHWEST DISTRICT

LITTLE SNAKE FIELD OFFICE

TRAVEL MANAGEMENT AREA 1 PROPOSED DECISION

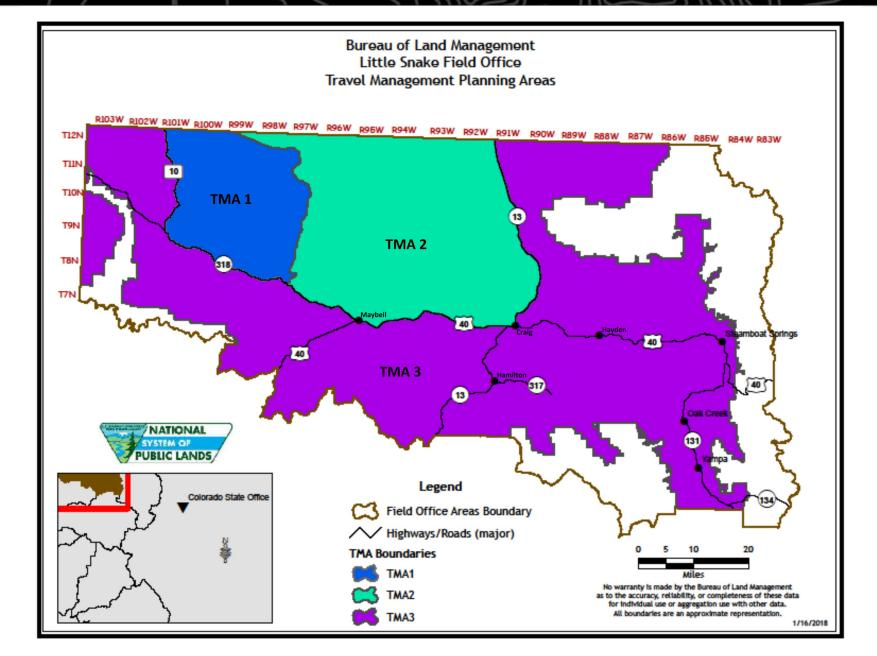




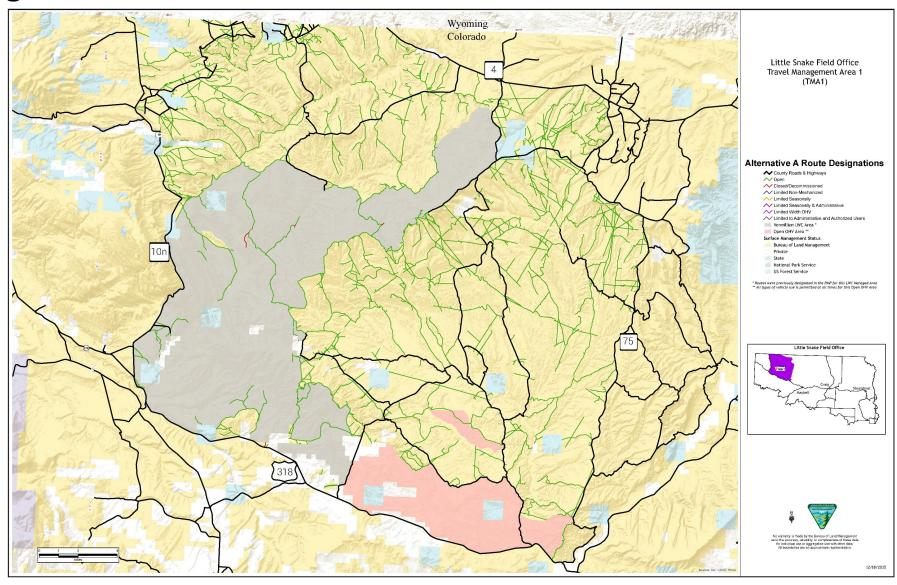
RMP DECISIONS

TRAVEL AND TRANSPORTATION MANAGEMENT

- Directed comprehensive Travel and Transportation Management
 Planning on undesignated routes (RMP-53)
- Limited motorized travel to existing and designated roads and trails (RMP-55)
- Created the Sand Wash OHV Open Area and the three areas managed for wilderness character (RMP-47; RMP-33)



Travel Management Area 1 Inventoried Routes



Travel Management Area 1- Route Inventory Data

Table 2.2-1 Miles of Roads in Alternative A

Type of Road	Number of Segments	Miles
Primitive Road – Open	1543	561.80
Road – Open	79	323.12
Trail – Open	87	35.12
Temporary Road - Open	200	42.59
Closed/Decommissioned	4	1.51
Primitive Road – Limited (Seasonal Closure)	0	0
Primitive Road – Limited to Authorized Users	0	0
Primitive Road – Limited (Seasonal & Authorized)	0	0
Trail – Limited (OHV Width)	0	0
Trail – Limited (Non-Mechanized)	0	0
Total	1913	964.14







Planning Process

- Route Inventory 2012-2017
- Public Review of Route Inventory 2016
- ID Team Route by Route Designations
- Public Review of Route Designations and Scoping Alternatives 2017
- Draft EA Developed 2019
- Public Review of Draft EA
- Final EA, FONSI and DR 2022

Community Engagement

- Assistance agreement with Craig Chamber of Commerce to focus on Recreation Area Management Plans for South Sand Wash and Little Yampa Canyon Special Recreation Management Areas
 - Planning set for 2022 in South Sand Wash
- Development of the Northwest Colorado Outdoor Coalition in junction with CPW's Partnership in the Outdoors Program
- Development of a Memorandum of Understanding between partners in Routt County to assist with oversight and maintenance of the Sarvis Cabin



Craig Chamber of Commerce, Moffat County, and the Bureau of Land Management are kicking off a process to complete a Recreation Area Management Plan and associated Environmental Assessment for the South Sand Wash OHV Area.

The process for the Plan for the South Sand Wash Open OHV Area is one that fully involves the entire community to define measurable and realistic implementation strategies to achieve the vision.

Project Goals

- Enhancing recreation experiences and setting the stage for new recreational amenities such as shelters and staging areas
- Highlighting our renowned natural landscape and protecting and restoring key areas
- Promoting economic development and creating partnerships for funding
- Providing increased wayfinding and interpretation opportunities
- Partnering with community to support a variety of activities and events

Schedule & Input Opportunities

Public Scoping Winter 2022

Draft Alternatives and Outreach Spring 2022

Draft RAMP/EA and Outreach Spring - Summer 2022

> Final Available Late Summer 2022

Project Location





Who's Listening?

Reach out to the project management team:

Whit Patterson, BLM LSFO Outdoor Recreation Planner, wnpatterson@blm.gov

Erin Bibeau, Logan Simpson, Consultant Project Manager, ebibeau@logansimpson.com



Lands with Wilderness Character Inventory Review-

- Table-top exercise February 8th-9th
- Inventories completed initially in 1979 and 2012-2013 identified 55 units as having wilderness character
- Stakeholders, partners and county representatives will observe and provide data

