Mining Claim Packet



Revised on 6/15/2016 10:58 AM

BLM Colorado Mining Claim Packet

1	Notice To Mining Claimant	.5
2	So, You Want To Locate a Mining Claim	.6
3	Mining on Public Land - Frequently Asked Questions	.8
4	County Clerk & Recorder Filing Requirements	.14
5	Mineral Areas in Colorado	.15
6	Access To: Colorado Public Lands	.17
7	Is the Area Open to Mining?	.21
8	Understanding the Master Title Plat	.22
9	BLM Map Order Form	.25
10	Index to BLM 100K Map Series	.26
11	LR2000 Mining Claim Reports	.27
12	General Land Office Records (GLO Records)	.30
13	Township Diagram	.31
14	Land Description Diagram	.32
15	Example - Certificate of Location - Lode Mining Claim	.33
16	Example – Certificate of Location - Placer Mining Claim	.34
17	Amendments and Address Changes	.35
18	Transfers and Relinquishments	.36
19	The Lifecycle of a Mining Claim/Site	.39
20	Annual Requirements to Maintain a Mining Claim/Site	.43
21	Maintenance Fees	.44
22	Maintenance Fee Waiver Certification	.53
23	Example – Maintenance Fee Waiver	.54
24	Annual Assessment Work	.59
25	Example – Affidavit of Assessment Work	.60
26	Notice of Intent to Hold	.65
27	Example – Notice of Intent to Hold (NOI)	.66
28	Filing Requirement Scenarios	.67
29	Code of Federal Regulation Material – Mining Claims/Sites	.69
30	Are You Ready to Dig?	.76
	Classification of Operations – Colorado BLM	

32	Code of Federal Regulation Material - Mining Operations	79
33	BLM Field Office Contact Information	83
34	US Forest Service District Office's	85
35	Federal Regulations On-line	87

Notice To Mining Claimant

The mining laws permit the prospector and miner to make reasonable use of a mining claim as long as the use is incident and necessary to prospecting, mining and processing operations under the 43 CFR 3809 & 3715 regulations. However, an erroneous impression sometimes exists to the effect that the act of staking a mining claim is the shortest route to obtaining Public Land for a home site, weekend retreat, or other similarly unlawful purpose.

The United States has paramount ownership in the land in which it has a duty and right to protect against waste and unauthorized use. A mining claimant has merely a possessory interest in a valid location, for the purpose of mining until his location is canceled.

Any use of the surface for the purpose of mining on an unpatented claim is only allowed by permit. Use of the surface for purposes unrelated to mining is unauthorized and therefore, considered to be in trespass. Whether the claim is valid or invalid, the Bureau will proceed to terminate the unauthorized use and collect any damages from the beginning of the wrongful occupancy.

The unauthorized use of a mining claim can become a very serious problem for the claimant, particularly when a valuable improvement is constructed or placed on an unpatented claim. A person stands to lose all of his/her investment because of such trespass action. In many cases, we have found that unauthorized use began because of the claimant's lack of knowledge of the mining laws. Therefore, we are cautioning owners of mining locations in an effort to prevent any future difficulties and to encourage the proper use of Public Lands.



2 So, You Want To Locate a Mining Claim

- 1. Before you can locate a mining claim or site, you must determine if the lands are in fact open to location and mineral entry. A mining claim cannot be located in areas closed to mineral entry under the authority of specific laws, regulations, and/or Public Land orders. These lands are referred to as withdrawn lands. A mining claim/site cannot be located on private land where the Federal Government does not own the mineral estate. Most of Colorado's land status records are available to the public on the GLO Records website (http://www.glorecords.blm.gov), the microfiche for the records, and staff is available to assist you at the BLM Colorado State Office, Andy Senti Public Information Center. In addition, BLM surface management and surface/mineral management status maps as well as USGS topography maps and US Forest Service maps are available for purchase.
- 2. On lands open to mineral entry, you may prospect and properly locate mining claims and sites. The type of mining claim/site you locate is dependent on the type of mineral you are seeking. If the lands have already been claimed, it is strongly advised that you choose a different location. Mining claims/sites size and descriptions are briefly described below:
 - Placer Claim: Rock not in original place (river sands or gravel); may not exceed 20 acres per individual claimant; maximum size is 160 contiguous acres with at least 8 locators; must be described by aliquot part; if in un-surveyed township must state the quarter section, can be described by a metes & bounds description & must provide a map/sketch describing the location of the claim accurately enough for BLM to locate it on the ground (43 CFR 3832.12 and 3832.21).
 - Lode Claims: Veins, ledges, or other rock in place; not to exceed 1500 ft. by 600 ft.; must state the quarter section and be accompanied by a map/sketch describing the location of the claim by a metes & bounds description accurately enough for BLM to identify the claim on the ground. (43 CFR 3832.21(a)).
 - Mill Site: Non-mineral land not contiguous to vein or lode & used for activities related to mineral development of associated lode or placer, or for independent milling or reduction; not to exceed 5 acres. Description of the location of the site can be by aliquot part or metes & bounds (43 CFR 3832.33).
 - Tunnel Site: Subsurface right-of-way used for access to lode claims or exploration of undiscovered lodes; not to exceed 3000 ft. in length with a radius of 1500 ft. (43 CFR 3832.41).
- 3. When you determine the location is open to mining, the next step is staking the claim. Federal law specifies that claim boundaries must be distinctly and clearly marked and readily identifiable.
- 4. A certificate of location (COL) is necessary to record mining claims/sites. A separate COL is required for each mining claim/site recorded. There is not an official form for the State of Colorado, using a COL form from another state is acceptable. The federal regulations at 43 CFR 3833.11, requires the following information must be provided on a COL:
 - Name and Address of all Locators
 - Date of Location
 - Type of Mining Claim or Mining Site

- Name of Mining Claim/Site
- Location of the Mining Claim/Site Legal Description
- Size of Mining Claim/Site Acreage
- 5. The certificate of location (COL) must be recorded in the county clerk and recorder's office (where the claim is located) and the BLM Colorado State Office.
 - In Colorado, the deadline for recording COL in the county clerk and recorder's office from the date the claim is located is 30 days if it's a placer claim, and 90 days if it's a lode claim.
 - The deadline to file COL with the BLM Colorado State Office, from the date the claim is located is 90 days for all claims and sites.
- 6. The fees to file all new mining claims/sites with the BLM Colorado State Office are:

\$37 Location Fee (refundable)

\$20 Processing Fee (nonrefundable)

\$155 Maintenance Fee (per 20 acres for association placers, see below) (refundable)
Total Fees Required: \$212

Association Placer Claims

\$155 maintenance fee for each 20 acres or portion thereof as shown in the table below:

Acreage in the Claim	Maintenance Fee Payment Due
<= 20 acres	\$155.00
> 20 acres and <= 40 acres	\$310.00
> 40 acres and <= 60 acres	\$465.00
> 60 acres and <= 80 acres	\$620.00
> 80 acres and <= 100 acres	\$775.00
> 100 acres and <= 120 acres	\$930.00
> 120 acres and <= 140 acres	\$1,085.00
> 140 acres and <= 160 acres	\$1,240.00

7. A yearly maintenance fee is required, by the annual deadline, to maintain ownership of the claim.

Additional information can be found in this BLM Colorado Mining Claim Packet, the pamphlet "Mining Claims and Sites on Federal Lands", and by contacting the BLM Colorado State Office Andy Senti Public Lands Information Center, at 303-239-3600 or by email at: co_info@blm.gov.

3 Mining on Public Land - Frequently Asked Questions


1. What rules apply to gold panning?

Answer: Gold panning is allowed on BLM lands without special permits, unless expressly prohibited. Gold panning is considered casual use. Casual use is defined as those activities that cause little or no surface disturbance (43 CFR 3809.5(1&2)).

There may be special rules that apply to certain areas including, but not limited to, the Arkansas River area. Contact the Surface Management Agency's field office with jurisdiction over the area where you intend to gold pan for further guidance before you begin.

2. I want to go rockhounding on Public Land; do I need a mining claim to legally collect?

Answer: No.



BLM Colorado, Rockhounding & Fossil Collecting

Refer to the brochure for additional information and contact the local Federal Surface Management Agency with additional questions.

3. I have a favorite place on Public Land where I dig for minerals, but I don't find many that I take with me. Does this activity still qualify as rockhounding?

Answer: It may qualify as casual use according to BLM regulations. Check with the appropriate Federal Surface Management Agency and the Colorado Division of Reclamation, Mining and Safety for guidance.

4. Does an active mining claim guarantee me rights to extract minerals without a bond?

Answer: No.

Prior to conducting surface-disturbing activities, contact the appropriate Federal Surface Management Agency and the Colorado Division of Reclamation, Mining and Safety to ensure the proper paperwork is filed and the appropriate financial guarantees are secured.

5. Do I need a mining claim to suction dredge on Public Land?

Answer: It depends on the area.



Contact the BLM field office with jurisdiction over the land where the prospective operation will occur **BEFORE** beginning any activity beyond casual use to determine what level of operation your activity is classified.

For example: the BLM Grand Junction Field Office and the Royal Gorge Field Office have designated rules and locations for suction dredging and other mechanical placer operations. A Notice of Intent (NOI) for work in these areas can be obtained by contacting these field offices.

6. Is a patented mining claim private property?

Answer: Yes.

7. Is an unpatented mining claim considered real property?

Answer: Yes.

The discovery of a valuable mineral deposit within the limits of a mining claim located on Public Lands in conformance with state and Federal statutes validates the claim; and the locator acquires an exclusive possessory interest in the mineral deposits within the claim.

Further, the claim is property in the fullest sense of that term; and may be sold, transferred, mortgaged, and inherited without infringing any right or title of the United States...so long as he complies with the provisions of the mining laws [*United States Supreme Court case of Wilbur v. U.S. ex rel Krushnic*, 280 US 306 (1930)].

The owner of an unpatented claim is entitled to mine, remove and sell all valuable mineral deposits within his claim boundaries provided he follows the regulations for Surface Management under 43 CFR 3809, and is entitled to such surface rights necessary for mining operations.

8. Can I file a mining claim to get my own land in the mountains?

Answer: No.

A mining claim on Public Lands is a "possessory mineral interest." This means that a mining claimant has a limited right to the location for mining or milling purposes only. No deed accompanies this right.

If the surface use is not otherwise encumbered, anyone may enter upon a claim on Public Lands for any purposes other than mining locatable minerals.

9. If I file a mining claim can I eventually obtain title (patent) to the land?

Answer: No.

As of October 1, 1994, Congress imposed a moratorium on spending appropriated funds for the acceptance or processing of mineral patent applications that had not yet received First Half Final Certificate (FHFC) or were not in Washington, D.C. for Secretarial review of FHFC on or before September 30, 1994. Until the moratorium is lifted, the BLM will not accept any new applications.

10. Who can locate a mining claim?

Answer: United States Citizens and those who have filed an application for citizenship as well as business entities organized under the laws of any state (43 CFR 3830.3) can locate a mining claim.

The steps to locate a mining claim/site are summarized on our website and within the brochure Mining Claims and Sites on Federal Land.

11. Is the General Mining Law of 1872, as amended still in effect?

Answer: Yes.

The General Mining Law of 1872 as amended regulates mining on Public Land. Budget Acts by Congress, portions of the Federal Land Policy and Management Act of 1976 (FLPMA), as amended, and the Surface Resources Act of 1955 affect this law.

Further, the Federal regulations for unpatented mining claims/sites on Public Land may be found in the Code of Federal Regulations (CFR) under Title 43 "Public Lands," Section 3802, 3809, and 3830.

12. I want to locate a mining claim/site on US Forest Service (USFS) land; do I follow the same procedure to locate?

Answer: Yes.

The regulations and procedures to locate and maintain a mining claim/site on Federal land are the same for BLM and USFS land.

However, the regulations and procedures to begin mining operations are different depending on the Surface Management Agency (BLM or USFS). Contact the appropriate Federal Surface Management Agency and the

Colorado Division of Reclamation, Mining and Safety office prior to conducting surface-disturbing activities on your mining claim.

13. Is there information on the location of unpatented mining claims/sites available on-line?

Answer: Yes.

Current information on unpatented mining claims may be found by searching the LR2000 database, at http://www.blm.gov/lr2000. A query for active or closed mining claims/sites may be run by selecting a report under the title "Public Mining Claim Reports." If you have questions regarding running a LR2000 report, contact the Andy Senti Public Lands Information Center at 303-239-3600, Monday through Friday from 9am to 4pm.

14. Can I determine the exact location of the claim using LR2000?

Answer: No.

The exact location of the claim can be found by locating the claim markers on the ground. Requesting a copy of the certificate of location and map from the official case files kept in the Dockets Library, may be helpful as a guide to locating the claim markers.

All documents within an official mining claim case file may be copied for the public. A fee of \$0.15 per page is assessed for copy work (additional fees for oversize documents). The documents may also be scanned for \$0.15 per page, and emailed to you. Contact the BLM Colorado Dockets Library at 303-239-3615 for more information.

15. How can I get information on mining claims that date back to the early 1800's or 1900's?

Answer: Research the General Land Office Records website or land status records on microfiche in the Andy Senti Public Lands Information Center.

Historic mining claim information may be found online at the General Land Office Records website (www.glorecords.blm.gov) or by contacting the Andy Senti Public Lands Information Center at 303-239-3600.

In order to do an effective search you will need to have some basic information on the mining claim, such as legal description, Mineral Survey number, or the original patent serial number. Records of official surveys as well as original patents are available.

16. Will I need a bond for my mining operation?

Answer: Yes, if the level of activity of your operation is anything other than casual use. In addition, the bond will be determined by the location and activity level of your operation.

Contact the appropriate Federal Surface Management Agency and the Colorado Division of Reclamation, Mining and Safety office prior to conducting surface disturbing activities.

17. How does the BLM classify a mining operation?

The extraction of minerals on BLM land is generally identified by three levels of surface-disturbing activity as well as by any intended commercial use (sales). Please refer to section 31 titled "Classification of Operations – BLM Colorado" and to 43 CFR 3809 for additional information.

18. As the BLM and the USFS are both Federal agencies, are their regulations for mining operations the same?

Answer: No.

The regulations for mineral activity on Federal land are issued by each Federal Surface Management Agency. This means the Federal regulations will be different according to the Federal agency who manages the surface estate.

19. Are there additional State of Colorado regulations for prospecting and mining operations on Federal land?


Answer: Yes.

We recommend you discuss your mining exploration plans with the State of Colorado Division of Reclamation, Mining and Safety prior to any activity.

In addition to state regulations, there may be other agencies with whom you should contact prior to mining, depending on the location and activity you are proposing.

20. What is Sustainable Development?

Answer: The idea that we develop today to meet the needs of the present generation without compromising the ability of future generations to meet their own needs.



Sustainable Development and Your Mining Operations Making it Work for Company, Community, and Society

Sustainable development can be applied to mining operations to be more sustainable socially, environmentally, and economically.

21. Who do I contact if I have questions about my mining operation?

Answer: Contact the BLM field office or USFS ranger district office that has jurisdiction over the location where you propose surface-disturbing activities. In addition, you must contact the State of Colorado Division of Reclamation, Mining and Safety.

22. What is involved in reclamation of a mining claim?

Answer: *Reclamation* is the rehabilitation of mined land in order to mitigate the adverse environmental effects of mining.

Components of reclamation include:

- 1. Isolation, control, or removal of acid-forming, toxic, or deleterious substances;
- 2. Regrading and reshaping to conform with adjacent landforms, facilitate revegetation, control drainage, and minimize erosion:
- 3. Rehabilitation of fisheries or wildlife habitat;
- 4. Placement of growth medium and establishment of self-sustaining revegetation;
- 5. Removal or stabilization of buildings, structures, or other support facilities;
- 6. Plugging of drill holes and closure of underground workings; and
- 7. Providing for post-mining monitoring, maintenance, or treatment.

23. If I file a mining claim/site over a historic mining site, do I have any rights to the abandoned equipment?

Answer: No.

If a Federal unpatented mining claim is located over the remains of a previous mining operation (abandoned mining claim) and the new mining claimant removes damages or uses property left on the abandoned claim, he/she may be subject to civil and criminal liability. Unauthorized removal and/or sale of property abandoned by a prior locator on an unpatented mining claim can constitute a criminal act under 18 USC 641.

24. If the boundaries of private land or a withdrawn area such as a wilderness area are not marked on the ground, am I still responsible for trespassing?

Answer: Yes.

In the State of Colorado, there is no law that land owners must mark the boundary of their land. It is the claimant's responsibility to determine their location in relation to the private property or withdrawn land to avoid trespassing. You are responsible for knowing your location.

4 County Clerk & Recorder Filing Requirements

New Mining Claims & Sites:

The certificate of location (COL) must be recorded in the county clerk and recorder's office (where the claim is located) and the BLM Colorado State Office. The county recording fees will vary by county.

- In Colorado, the deadline for recording certificates of location in the county clerk and recorder's office from the date the claim is located is 30 days if it's a placer claim (C.R.S. 34-43-112), and 90 days if it's a lode claim.
- The deadline to file certificates of location with the BLM Colorado State Office, from the date the claim is located is 90 days for all claims and sites.

Annual Filings:

In addition to filing with the BLM, you must file your Affidavit of Assessment Work (Form 3830-004) or Notice of Intent to Hold with the county recorder's office (C.R.S. 34-43-114).

If you paid the Maintenance Fee in lieu of performing assessment work on the mining claim(s)/site(s), indicate this and the date of payment on the county filing.

Transfers of Interest:

State law governs the transferring of mining claims or sites. A transfer is effective in the manner and on the date provided by state law. In Colorado, instruments affecting title to real property must be properly executed and filed in the county (C.R.S. 38-35-101).

Amendments:

An amended COL must be recorded with the BLM within 90 days after you record the amended COL in the local recording office.

If an amendment is being filed in response to a Notice or Decision issued by the BLM, then you are required to properly file the amended COL within 30 days from the date you receive the Notice or Decision by certified mail. This means the amended COL must be recorded in the local recording office and then with the BLM Colorado State Office within the 30 days granted.

State of Colorado Regulations:

The Colorado Revised Statues are available on-line at the Colorado General Assembly website.

As an owner of Federal unpatented mining claims/sites you are responsible for keeping yourself informed of the changes in the filing requirements and the mining laws. Congress may pass legislation affecting filing requirements and the procedures may change.

5 Mineral Areas in Colorado

Agate – Near Canon City, Fremont County; Manitou Springs, El Paso County; along Roaring Fork near Aspen; and near Pitkin County. Agatized gastropods and pelecypods may be found in the Laney Member of the Green River Formation in Sand Wash Basin, (Royal Gorge FO, Glenwood Springs FO, and Little Snake FO)

Alabaster – Owl Canyon, Larimer County (See Aragonite pseudo-morph)

Amazonite – Near Manitou Springs, El Paso County (Royal Gorge FO)

Amethyst – Along Twelve Mile Creek, Fremont County; Creede & Mineral Counties (Royal Gorge FO)

Aragonite – Pseudo-morphs, Owl Canyon (Royal Gorge FO)

Aquamarine – In pegmatite on Mount Antero, Chaffee County (Royal Gorge FO)

Barite Roses – Tertiary White River Group, in siltstones (Royal Forge FO)

Beryl – Near Ohio City, Gunnison County; Crystal Mountain, Larimer County; in pegmatite on Mount Antero; also mined in Chaffee County; near Wilkerson Pass, Park County (San Juan FO, Royal Gorge FO)

Calcite – See Sand Crystals

Chalcedony – Near Glenwood Springs, Garfield County; near Wagon Wheel Gap, Mineral County (Royal Gorge FO)

Chert – Browns Park Formation, massive chert beds west of Little Snake River. Red chert concretions in the limestone of the Ft. Morgan Formation (Little Snake FO, Royal Gorge FO)

Copper Minerals – Most fissure veins in small amounts in Rocky Mountains, notably San Juan area near Telluride; Battle Mountain, Eagle County; mined in west Montrose County (San Juan FO)

Corundum – Near ghost town of Turret, Chaffee County (Royal Gorge FO)

Garnet – Ruby Mountain and near ghost town of Turret, Chaffee County, and near Canon City, Fremont County

Gemstones - Clear Creek, Conejos, in Jefferson Lake, La Plata, Mineral, Saguache, and San Juan Counties

Gold – Occurs in most fissure veins located in the Colorado Rocky Mountains. (Royal Gorge FO)

Lapis-lazuli – Italian Mountain, Gunnison County (Gunnison FO)

Microcline – Crystal Park, Teller County (Royal Gorge FO)

Opal – Coating calcite crystals. (Royal Gorge FO)

Phenacite – In pegmatites on Mount Antero, Chaffee County; Crystal Park, Teller County (Royal Gorge FO)

Rose Quartz – Along Turkey Creek, Fremont County (Royal Gorge FO)

Sand Crystals – White River Group in siltstone beds (Royal Gorge FO)

Selenite Crystals – Fort Union coals, Shell Creek. Eagle Valley Evaporite, Gypsum (Little Snake RA, Glenwood Springs RA)

Silver – Occurs in Colorado from almost pure metallic or "native silver" to silver salts or chloride of silver. Most metallic deposits, in fissure veins or bedded areas, also contain lead, copper, gold or zinc ores (Western Colorado)

Smoky Quartz – Crystal Park, Teller County (Royal Gorge FO)

Stromatolite Crystals – See Selenite

Topaz – Ruby Mountain, Chaffee County, and near Ohio City, Gunnison County; Cheyenne Canyon, El Paso County; Crystal Park, Teller County (Royal Gorge FO)

Tourmaline – Near Ohio Creek, Gunnison County; Royal Gorge, Fremont County; Crystal Mountain, Larimer County (Royal Gorge FO)

Turquoise – East of Manassa, King Mine, Conejos County; near Villa Grove, Saguache County; 30 miles west of Leadville in the Holy Cross Mining District; 7 miles northeast of Leadville in the St. Kevin District; just below ridge crest between Turquoise Lake and northerly drainage basin; Joise May Mine (Royal Gorge FO)

Zinc Minerals – Most fissure veins in the Rocky Mountains, notably Battle Mountain, Eagle County (Glenwood Springs FO)

6 Access To: Colorado Public Lands

More than one-third of Colorado's land area is owned by the public and available for public use. These Public Lands are managed by several federal and state agencies and local governments. Knowing about access and trespass can avoid problems among users and owners of lands, both public and private, in Colorado. This information is intended to promote public awareness concerning access to Public Lands with minimum interference to adjacent private landowners.

FEDERAL PUBLIC LANDS

The primary federal land management agencies in Colorado are the Bureau of Land Management (BLM), the U.S. Forest Service (USFS) and the National Park Service (NPS). National Parks and Monuments usually charge a fee for entry. America the Beautiful Passes, the National Parks and Federal Recreation Lands Pass series is your ticket to more than 2,000 Federal recreation sites. Each pass covers entrance fees at national parks and national wildlife refuges as well as standard amenity fees (day use fees) at national forests and grasslands, and at lands managed by the BLM, the Bureau of Reclamation, and US Army Corps of Engineers. More information on the America the Beautiful Passes is available online at http://www.nps.gov/planyourvisit/passes or by calling 1-888-ASK USGS (1-888-275-8747). While camping and many forms of recreation are encouraged, hunting and some other outdoor activities are restricted. Contact local NPS offices for specific information.

The BLM manages 8.4 million surface acres and the USFS manages 14.3 million acres in Colorado. These lands are available for a variety of recreational uses; such as hunting, fishing, wildlife viewing, hiking and camping; along with other authorized uses such as livestock grazing, timber harvest and mineral development.

How do I gain access to federal Public Lands?

Legal access to federal land is provided by a system of public and agency roads and trails. Public roads are intended to meet the transportation needs of the public user. Generally, a public road is any federal or state highway or county road administered by the state or county. BLM and USFS roads and trails are maintained for the administration and use of federal lands. Although generally open to the public, agency officials may restrict or control the use of these roads. Restrictions may be imposed for protection of sensitive or critical resources or to meet specific management needs. Land management agencies do not always have legal rights-of-way on all access roads or trails entering federal lands.

Authorized private use of federal land, such as livestock grazing, does not allow the lessee to post or sign the land as being private. The lessee of federal lands cannot deny legal access or charge an access fee for others to use such lands.

STATE TRUST LANDS

The Public Access Program is a lease arrangement between the <u>Colorado Parks and Wildlife</u> and the <u>State Land Board</u> which began in 1993. The Public Access Program allows public access to specific State Trust Lands and has opened up to the public over half a million acres of lands which had no public access previously. Most recently, the State Land Board and the Colorado Parks and Wildlife entered a 7 year lease in 2006 to allow public use of approximately 550,000 acres of State Trust Lands with wildlife values for wildlife-related recreation.

Through this lease agreement, these lands are available to the public for a specified time during the year for hunting, fishing and other wildlife-related activities. The State Trust Lands leased for this program are not open year-round because they are also leased to other users during the year. The lands may have several lease activities occurring on them during the year which includes farming, livestock grazing, mining and logging.

The public is reminded to respect the rights of other users and lessees on State Trust Lands and to abide by state rules so the lands can remain open for future wildlife recreation. State Trust Lands not leased for this program are not open for public access.

Most of these leased State Trust Lands are not accessible by motor vehicle, all-terrain vehicles (ATVs) or snowmobiles, and there are restrictions on camping, parking and off-road driving. Hunters should consult the State Trust Lands brochure for rules and property-specific information. Parcels are open only from September 1 through the end of February, unless otherwise stated in the brochure.

The source for the above information on state trust lands can be found by visiting the Colorado Parks & Wildlife website at www.wildlife.state.co.us; continue by selecting the heading titled land and water, then State Trust Lands.

PRIVATE LANDS

Two-thirds of the land area of the State of Colorado is privately owned. It is unlawful to enter private lands in Colorado without permission of the landowner. Colorado law does not require private lands to be marked, fenced or posted in any manner. Depending on the circumstances, trespass in Colorado may be prosecuted as a misdemeanor or as a felony.

Additionally, the Colorado Revised Statutes state that "it is unlawful for any person to enter upon privately owned land or lands under the control of the State Board of Land Commissioners to take any wildlife by hunting, trapping, or fishing without first obtaining permission from the owner or person in possession of such land." It is your responsibility to know whether you are on private or Public Land.

On non-navigable rivers and streams, the adjacent landowners' jurisdiction extends to the middle of the stream or river. Colorado law does allow floating access on a stream or river as long as no contact is made with the river bottom or shoreline while passing through (over) private lands.

How do I gain access to private lands?

"ASK FIRST" to get access to private lands and please respect the property of others. Responsible visitors or users always respect the land, whether it is private or public, and take care to leave it the way they found it. The landowner has the right to deny access on or across private lands -and- may charge an access or user fee for the use of those private lands.

SIGNS

Colorado law states that "no person may post, sign or indicate in any way that Public Lands within Colorado, not held under exclusive control or lease, are privately owned lands." It is unlawful to close a legal public access route or sign federal Public Lands with the intention of restricting public use. The BLM, USFS or

Colorado Parks & Wildlife should be advised about access problems and the illegal posting of signs on Federal lands. Unless these situations are brought to the attention of agency officials, the problem cannot be corrected.

How do I recognize public access routes?

Major access routes or points of access to federal .Public Lands are usually identified by signs with an agency logo. Most USFS roads and many BLM roads are marked with signs bearing road numbers and white arrows depicting routes open to motorized travel or with signs giving mileage to a geographical location or recreation area. Access routes without signs will require that you have a detailed map showing landownership and roads/trails to identify legal access points.

What recourses are available if access problems arise?

Federal Agencies: Report the incident immediately to the nearest USFS Ranger District office, or BLM field office, with specifics of the incident; particularly the exact location where the incident occurred. An Access Problem Identification Form has been developed for use in reporting incidents of this nature on federal lands. A copy of this form is available at field offices identified in this fact sheet.

State Agencies: The Colorado Parks & Wildlife will investigate state land access related problems and complaints which involve actions that are either illegal or contrary to State Land Board regulations and lease terms. If the problem/complaint can be documented and verified, the parties involved will be contacted and requested to immediately correct the situation. Non-compliance with lease terms and related Board regulations is grounds for lease cancellation. Non-compliance with the Board's public rules (such as off-highway vehicle use), vandalism, or property damage on state lands are grounds for arrest by any duly authorized peace officer and prosecution under pertinent Colorado statutes.

<u>Operation Game Thief</u>: is a Colorado Division of Wildlife program, which pays rewards to citizens who turn in poachers. You can call toll-free within Colorado at 1-877-265-6648. This number is a crime stoppers line strictly for contacting law enforcement personal regarding wildlife violations.

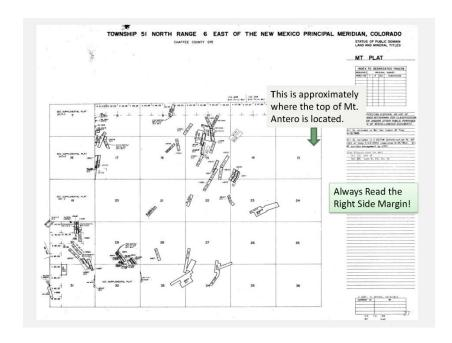
This Page Intentionally Left Blank.

7 Is the Area Open to Mining?

We recommend you research the area and contact the local office BEFORE you prospect/stake/file a mining claim.

The research process can be completed in the following steps:

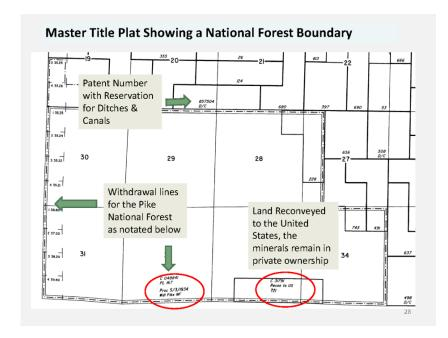
- a) Find an area of interest.
 - a. Commonly used maps are:
 - i. BLM Surface/Mineral maps,
 - ii. US Forest Service maps, &
 - iii. USGS 24k Topographic maps.
 - b. Describe the area using the Public Land Survey System (PLSS)
 - i. GeoCommunicator is a useful tool, but is not an official record and may be outdated.
- b) Determine if there are active mining claims in the area.
 - a. LR2000 MC Geo Report will list claims within each quarter section of a township
 - b. To determine the actual location of a claim, request copies of the COL and map from the case file.
 - c. LR2000 Serial Register Page is an automated record of the history of the claim.
- c) Determine if the area is open to mineral entry.
 - a. Research the Land Status Records available on GLO Records, and at the Andy Senti Public Lands Information Center
 - i. Master Title Plat (MTP)
 - 1. A composite diagram of a township depicting:
 - a. Basic Cadastral Survey information (Mineral Survey's)
 - b. Title transfer information (Patents, Sales, Exchanges, Re-conveyance, Acquisitions, etc.)
 - c. Use authorizations (Withdrawals, Segregations, Leases, Permits, Rights of Way, etc.)
 - d. MTP legend and list of Land Status Records abbreviations online at: http://www.blm.gov/co/st/en/BLM_Resources/public_room.html
 - ii. Use Plat
 - 1. The same as the MTP with designated use leases on the plat
 - iii. Historical Indices (HI's)
 - 1. A chronological history of all land actions in the township
 - 2. Notations on the MTP are listed on the HI with additional detail
 - 3. The HI's begin with the first land action (page 1) and continues through to the present day.
 - b. If the claim is within a power site withdrawal, file pursuant to Public Law 359.



The MTP does not show topography, or land marks, so it's important to use other research material to be ensured you are in the correct area

When researching the MTP, always read the right side margin.

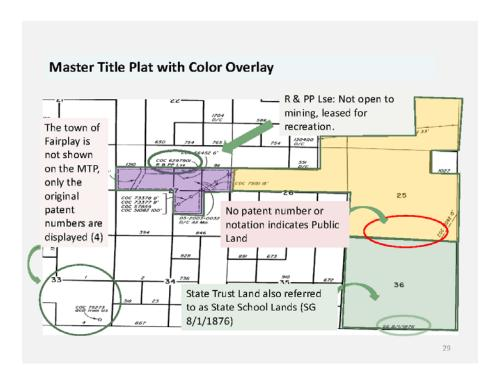
When the entire township is managed by one agency, this will be stated in the right side margin, and no withdrawal line will appear on the MTP.



Notations will generally appear at the bottom of the lands involved and will be in the center.

Abbreviations:

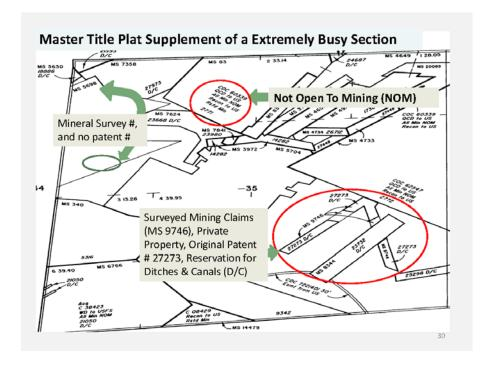
- D/C = a reservation of ditches or canals to US this reservation is an easement for ditches or canals which may be constructed by the US.
- PL 167 = Public Law 167 pertains to administrative jurisdiction by the US over the surface resources on unpatented mining claims and the lands are open to multiple uses.
- Withdrawal line (— —) used for US Forest, National Wildlife Refuges, etc.



This MTP with added overlay highlights the notated areas. Cities and towns are not noted on MTP's this can be confusing.

Abbreviations:

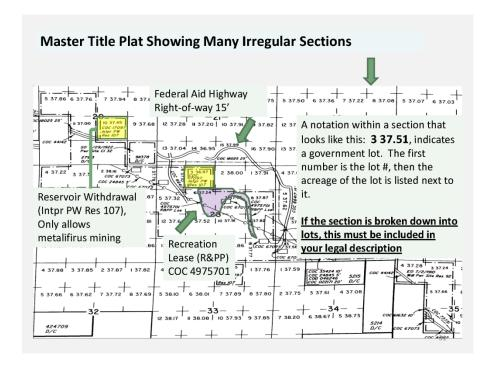
- Withdrawal line (----) used for leases, permits etc.
- R & PP Lse a Recreation and Public Purpose Lease.
- All Min All minerals are reserved to the US, meaning they remain US property.
- SG State school grant lands
- QCD from US is a quit claim deed from the US to convey ownership



An MTP supplemental plat is created in complex areas.

Abbreviations shown here:

- NOM the area is not open to mining claims or not open to mineral entry.
- Recon to US lands reconveyed to the US
- Rstd Min restricted minerals, the US does not own the entire mineral estate
- QCD to US quit claim deed was used to convey the title to the US.
- Mineral Survey numbers (MS 5987)
 outlined on a MTP without a patent #
 never left US ownership, but at one
 time an official Mineral Survey was
 conducted on the area.
- Acq means the land or minerals were acquired for a monetary amount by the US.



A sub-divided section will not survey into equal aliquot parts. Therefore the lands are divided into lots.

A mining claim/site located in a lot must:

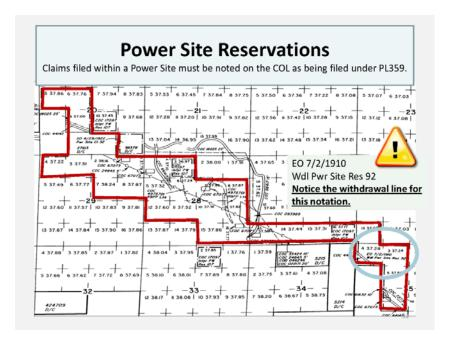
- claim the entire lot,
- Or describe the claim by metes and bounds, including a tie, and include the lot number in the legal description.

A Federal Aid Highway Right-of-Way will appear like a road on the MTP, with a notation of the serial number, and the width of the right-of-way (COC 18025 25'). Use the Historical Index to determine if that road right-of-way is a Federal Aid Highway.

A Federal Aid Highway is not open to mineral entry, and will split a placer claim located over it into two non-contiguous pieces.

Abbreviation:

Res - is a reservoir withdrawal, some are open to metalliferous mining and others are withdrawn from mining.



Mining claims filed within a power site reservation withdrawal have additional filing requirements.

Placer mining claims located here are filed under PL 359 and are restricted from any mining for the first 60 days.

The BLM notifies the local office, as well as the Federal Energy Regulatory Commission (FERC) of new locations. The FERC has 60 days to state the mining claim will substantially interfere with any new power projects planned in the area, and request a hearing.

Abbreviation:

Wdl Pwr Site Res - is a power site reservation withdrawal area, and claims filed here must state on the COL they are filed under PL-359.

BLM Map Order Form

UNITED STATES DEPARTMENT OF THE INTERIOR Bureau of Land Management COLORADO STATE OFFICE 2850 Youngfield St. Lakewood CO 80215

The Bureau of Land Management (BLM) has Surface Management and Surface/Mineral Management map series available for the State of Colorado. These maps are at a scale of 1:100,000 and cover approximately 35 miles North/South and approximately 55 miles East/West. The maps are color coded to show land status (Federal, State, private or other agency). Maps do not show private landowener's names. Oher features on the maps are transportation (roads, trails), topography (elevation, contours), rivers & lakes, towns and other manmade features. The Minerals version is shaded to indicate the status of federal mineral ownership. The maps are folded and are available at any Colorado BLM office for \$4.00 each plus shipping and handling. Maps showing the entire state of Colorado (at 1:500,000 and 1:1,000,000 scale) are also available at the same price. A volume discount applies when purchasing 50 or more maps from a BLM office or BLM internet sites. Discount Price: Mixed titles: 1-49, \$4.00 each, 50 plus \$2.40 each.

If you wish to purchase maps, please complete this order form. Calculate the postage and handling rate according to the scale below. Include proper payment with your order. Map orders will be filed immediately upon receipt of payment. If you wish to change your order to a credit card, please call (303) 239-3600 to place your order.

Name			Daytime Phone ()		
Address						
City			State		Zip	
Name of Map	Surface	Surface/Mineral	Quantity	Price	Total	
				x \$4.00 EA		
				x \$4.00		
				x \$4.00		
				x \$4.00		
				x \$4.00		
				x \$4.00		
				x \$4.00		
				x \$4.00		
				x \$4.00		
	1	2	3			
	\$1.05	\$1.55	\$2.20			
	4	5	6-10			
Postage Rates	\$2.70	\$3.10	\$3.85			
For Maps	11-21	22-28	29-36			
	\$7.15	\$8.05	\$9.85			
	37-43	44-50	51-58			
	\$10.05	\$11.00	\$11.95			
	For Orders of 59	or More – Please C	Call for Rate			

Make check or money order payable to Department of Interior, BLM and return this form with your remittance to the address listed at the top of this form.

11 LR2000 Mining Claim Reports

http://www.blm.gov/lr2000



LR2000 uses pop-ups. You must allow pop-ups from this site (www.blm.gov), temporarily allow pop-ups, or disable your pop-up blocker. (From Internet Explorer menu bar, select Tools, Pop-up Blocker, Pop-up Blocker Settings), LR2000 is case sensitive: **USE UPPERCASE LETTERS.**

To run reports, select "Run Reports" in the left column

MINING CLAIM: GEOGRAPHIC REPORT

Click on: **Pub MC Geo Report**

To run a full township, select **Meridian Township Range *:** Multiple meridians, townships & ranges – no sections.

To run by sections, select **Meridian Township Range Section*:** Multiple meridians, townships & ranges with sections (multiple sections allowed).

Note: for cases in Colorado, you don't need to select "Geo State"; Click "Select Criteria

Click: Set by Admin State: select state, click "Close".

Click: **Set** by **Case Disposition**:

To view both active and abandoned claims, click on ACTIVE, hold down Ctrl Key, and click CLOSED. Click "Close"

Click: Set by Meridian Township Range or Meridian Township Range Section (whichever one you selected will appear).

Select meridian from pull down menu.

Enter township and select direction (North or South)

Enter range and select direction (East or West)

After each MTRS entered, click: Add to MTR List.

When done, click "Select All" to highlight all descriptions, and click "Close"

Click: **Run Report** to process the report; if the criterion is what you want, click "OK"

The report will appear in another window or on another tab for viewing. To view the entire report so you can scroll through the pages easily click on "PDF" icon. The PDF version of the report will appear in a new window. Check the number of pages before printing. To print the report, click the printer icon, then click OK. Close the PDF window.

To view the Banner Page, in the upper left corner where it says LTT/990 CRUN click the down arrow and select Banner Page, then click Go. To print the Banner Page, click the "PDF" icon. After the PDF version of the Banner Page appears, click the printer icon, then click OK. Close the PDF window.

Close the Geographic Report window when you are done.

To select a different report, click "Return to Report Menu"

MINING CLAIM: SERIAL REGISTER PAGE

Click on: Pub MC Serial Register Page

Select one of the following options:

- **Individual Serial Number(s)**: One serial number may be entered at a time; "CMC" must be entered. Example: CMC124536
- **Serial Number Range**: Allows the user to open several serial register pages at a time. Example: 123456,123459 (no space after the comma)

Click "Select Criteria"

For an individual serial number, click "Set" at "Serial Number(s)"

In small window type the serial number

Click the green check mark; you may enter another serial number at this point.

When done, click "Select All" to highlight all the serial numbers.

Click "Run Report", if the criteria is what you want, click "OK".

For serial number range, click "Select Criteria"

Click: Set by Admin State: select state, click "Close".

Enter the first and last serial number (without the prefix "CMC") by entering number and then click on the green check mark.

When done, click "Select All" to highlight all serial numbers, and click "Close"

Click: **Run Report** to process the report; if the criterion is what you want, click "OK"

The report will appear in another window or on another tab for viewing. To view the entire report so you can scroll through the pages easily click on "PDF" icon. The PDF version of the report will appear in a new window. Check the number of pages before printing. To print the serial register page, click the printer icon, then click OK. Close the PDF window.

Close the Serial Register Page window when you are done.

To select a different report, click "Return to Report Menu"

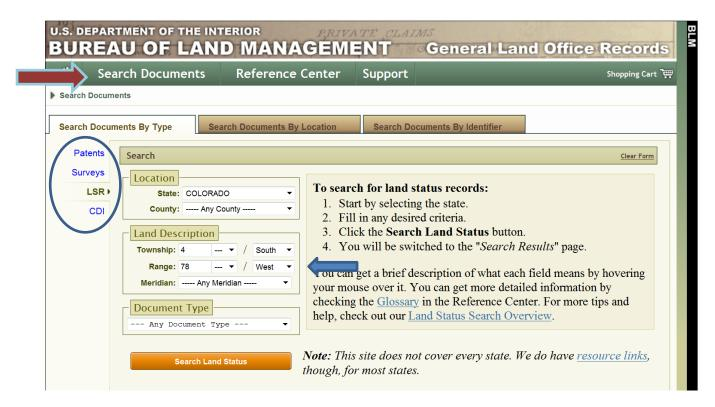
TIPS FOR USING LR2000

- 1. If your result is a blank page or "Total Rows Returned = 0" –This could mean that no data exists, or you made a data entry error of some sort. Check the banner page to be sure your selection criteria was correct (select Banner Page, click "Go"). Try running your report again with wider criteria.
- 2. LR2000 is case sensitive. Make sure you use UPPERCASE letters at all times.
- 3. Be sure to enter zeros for numbers and capital O for letters.
- 4. Be sure to enter serial number correctly (without any leading zeros).
- 5. Click on the "Export to PDF" button to easily view your report and to print it. Be sure to check for the number of pages before you print the report.
- 6. Once you are done with your report, close PDF window, and close the first report window. You can then rerun a report by just changing the selection criteria.
- 7. If you want to run a different report, click on Return to Report Menu.
- 8. To cancel a report that is taking a long time to process, hold down the "Alt" key and "End" key together for at least 30 seconds. You will get a window that states that the query is canceled.
- 9. Select all the optional criteria you might need. You won't have to start all over again if you forget to pick one.
- 10. When you 'Set' your criteria, you don't have to 'Close' each option. Just click 'Set' on the next selection you want and it will automatically close the one before.
- 11. To highlight more than one selection on a pick list: hold down the **Ctrl** key while you click on selections to highlight multiple selections; to highlight a continuous range, click the first selection then hold down the **Shift** key and click the last selection you want.
- 12. If there is more than one report format available (i.e., different outputs or sort orders), you may select different format from the pull down menu, then click 'GO'.
- 13. LR2000 uses pop-ups. You must allow pop-ups from this site (www.blm.gov), temporarily allow pop-ups, or disable your pop-up blocker.

12 General Land Office Records (GLO Records)

http://www.glorecords.blm.gov

Click on: "Search Documents"



LAND STATUS RECORDS

Land status records are used by BLM western state offices to document the ongoing state of a township's federal and private land regarding title, lease, rights, and usage. These documents include Master Title Plats, which are a composite of all federal surveys for a township. Other land status records include use plats, historical indices, and supplemental plats.

Click on: LAND STATUS RECORDS (LSR).

Select your **STATE** (Information will pull up without selecting a county).

In **LAND DESCRIPTION** enter the **township, and range** (Information will pull up without selecting a meridian).

Click on: **SEARCH LAND STATUS**.

Click on: MASTER TITLE PLAT or HISTORICAL INDEX to open it.

Click on: **VIEWER** that works best for you. This will allow you to navigate the plat.

13 Township Diagram

Form 9600-18 (February 1979) (formerly 9180-19)

U.S. DEPARTMENT OF THE INTERIOR BUREAU OF LAND MANAGEMENT

TOWNSHIP DIAGRAM *

`ownship	Range		Meridian	Sta	State		
36 31	32 1	1 3,3 1	34	, 35	1 3,6 ,	1 , 3	
 	-						
1 1			1 1		+++		
						- ¦	
6	5	4	3	2		+	
	; ;	++-			; ;		
2 7 7			10		12		
	1 1					1	
						!	
3 1 18 1	17	16	15	14	13	110	
						- -	
<u> </u>		<u> </u>	i	i	i i	1:	
{ {	-						
24	20 1	21-1	22	23	24-	+	
	¦ -					· 	
						$+\dot{+}$	
						-	
25 30	29	28	27	26	25	30	
36 31	32	33	34	35	36	<u> </u>	
	-		3				
6	5	4	3	i 2 i l	j 1 i	I i e	
*							
			van v				

Table of Land Measurements

SQUARE MEASURE	144 sq. in. = 1 sq. foot 9 sq. feet = 1 sq. yard 30/x sq. yds. = 1 sq. rod 16 sq. rods = 1 sq. chain 1 sq. rod = 272/x sq. ft. 1 sq. ch. = 4356 sq. ft. 1 sq. ch. = 1 acre 160 sq. rods = 1 acre 4840 sq. yds. = 1 acre 4350 sq. ft. = 1 acre 640 acres = 1 sq. mile 1 sq. mile = 1 section 36 sq. miles = 1 Twp. 6 miles sq. = 1 Twp. 6 miles sq. = 1 Twp. 1 sq. mil = 2.59 sq. kilm	
LINEAR MEASURE	1 inch = .0833 ft. 7.92 inches = 1 link 12 inches = 1 foot 1 vara = 33 inches 23/4 feet = 1 vara 3 feet = 1 yard 25 links = 16 ½ feet 25 links = 1 f ½ feet 25 links = 1 rod 100 links = 1 rod 5½ yards = 1 rod 4 rods = 1 rod 4 rods = 1 chain 80 chains = 1 mile 320 rods = 1 mile 5280 feet = 1 mile 5280 feet = 1 mile	

An Acre is:

13,560 sq. feet.	960 feet x 66 feet
165 feet x 264 feet.	160 square rods.
98 feet x 220 feet.	208' 8" square.

length and width of which totals 43,560 sq. ft.

						-		
12 NE 1/4 80 AGRES	1320 FT.	NE V4 SE V4 20 ACRES	NE 1/4 SE 1/4 20 ACRES	80 RODS	NE %	IO ACRES	SE 22 22 22 22 22 22 22 22 22 22 22 22 22	40 RODS
E 1/2 80 A	1320	N 1/2 NE 1/4 SE 20 ACRES	S 1/2 NE 1/4 SE 1/4 20 ACRES	80 8	1/4 WW 1/4 SE	10 ACRES 660 FT.	3.4.7. 3.8.7.7.3.8.7.7.3.8.8.7.7.3.8.8.7.7.3.8.8.7.7.3.8.8.7.7.3.8.8.7.7.3.8.8.7.7.3.8.8.7.7.3.8.8.7.7.3.8.8.7.7.3.8.	IO CHAINS
4, 8	660 FT.	E 1/2 NW -1/4	SE 1/4 20 ACS	40 RODS	W SA R SA NE SA NE SA		7, 35 7, 38 8, 38	660 FT.
W 1/2 NE 1/4 80 AGRES	-		SE 1/4	AINS		S /2 NW /4 SE SW /4 SE /4 5 ACRES 33	2 1/2 ACS	5 CHS
× 20	SECTION 660 FT.	> <u>}</u>	S 8	10 CHAINS	N % NW % SW % SE % 5 ACRES	SW S	2 1/2 ACS	330,
4. %	20 CHAINS SE	NF I/a SW I/a	40 ACRES			SE 1/4 SW 1/4	4 ACRES	80 RODS

NW 1/4 SW 1/4 40 ACRES

1320 FT.

		1
		1
		1
	_	1
	_	г

LAND DESCRIPTION DIAGRAM

ω.	STANDARD	ON.	TSN	PA	PARALLEL		\perp
- 1		N	4 2				
		AIGIRE	T3N			NAIG	
		יל או	T2N			MERI	
	BASE	CIPA	Z		LINE		
R3W	R2W	W.NISC	RIE	RZE	R3E	3 109	RSE
		1	725				
			136				

Diagram showing division of tract into Townships

90 degrees in a right angle 360 degrees in a circle

60 seconds equal one minute 60 minutes equal one degree

80 RODS

20 CHAINS

40 CHAINS 160 RODS 2640 FEET

100	9	~	8	6	30	<u></u>	9
36	-	12	10	24	25	36	-
35	N	=	4	23	26	35	2
34	м	9	15	22	27.	34	ю
33	4	o	9	21	28	33	4
32	2	œ	17	20	29	32	2
E G	9	7	8	61	30	3.	9
36	-	22	5	24	25	36	-

NW 1/4



SW 1/4 SW 1/4 40 AGRES

440 YARDS

Diagram illustrating division of Fractional Section into Government Lots

15 Example - Certificate of Location - Lode Mining Claim

NOT AN OFFICIAL FORM

CERTIFICATE OF LOCATION (LODE CLAIM)

THIS IS AN EXAMPLE FORM.

DO NOT USE THIS TO FILE WITH THE BLM.

STATE OF COLORADO, County of _Carbonate
KNOW ALL BY THESE PRESENTS, that _Joe Smith the undersigned citizens of the United States, whose legal address to be used for all correspondence regarding said claim is: (Claimant's Legal
And by these presents do locate and claim by right of discovery and location, in compliance with the Mining Acts of Congress, approved May 10. 1872, and all subsequent acts, and with local customs, laws, and regulations, _1500 linear feet and horizontal measurement on the _Retirement Fund LODE, vein, ledge or deposit, along the vein thereof, with all its dips, angles and variations, as allowed by law, together with _300 feet on the _North_ side, and _300_ feet on the _South_ side of the middle of said vein, at the surface, so far as can be determined from present developments; and all veins, lodes, ledges or deposits and surface ground within the lines of said claim,10_ feet running _East_ from the point of discovery monument and _1490_ feet running _West_ from the point of discovery monument; said discovery monument being situated upon said lode, vein, ledge, or deposit, and within the lines of said claim, in the Mining District, County of _Carbonate_, and State of Colorado, described by metes and bounds as follows, to-wit:
Beginning at corner #1, thence 600 feet south at 180° to corner #2, thence 1500 feet east at 90° to corner #3, thence 600 feet north at 0° , to corner #4, thence 1500 feet west at 270° back to corner #1, place of beginning.
Tie Point: Beginning at T3S R72W survey monument for corner of sections 4,5,8,9, thence 3587 feet at 225° to claim corner #1.
This claim would be situated in theSW & NW_ Quarter, of Section _8_, Township _3S, Range _72W_, of the _6 th Meridian.
Said lode was located on the _20_ day of <u>July</u> , <u>20_</u> .
Claimants Name and/or Signature

BLM SERIAL NO.: CMC#_123456

16 Example – Certificate of Location - Placer Mining Claim

NOT AN OFFICIAL FORM

CERTIFICATE OF LOCATION (PLACER CLAIM)

THIS IS AN EXAMPLE FORM.

DO NOT USE THIS TO FILE WITH THE BLM.

☐ Claim is located in P.L. 359 Powersite Withdrawl

KNOWN ALL BY THESE PRESENTS:

That: Joe Smith

Bob Right

Darryl Dunston

** We need the legal address for each claimant listed above, attach a separate paper to the COL if necessary. **

the undersigned citizens of the United States, residents of the County of <u>Carbonate</u>, State of <u>Colorado</u>, having complied with the provisions of Chapter 6, Title XXXII, of the Revised Statutes of the United States, and with the local customs, laws and regulations, claim by right of discovery and location, the <u>Retirement Fund</u> Placer Claim, situate, lying and being in <u>Mining District</u>, County of <u>Carbonate</u>, State of Colorado, described by metes and bounds as follows to wit:

NE ¹/₄ SW ¹/₄, S15, T 3S, R 75W, 6th PM; area _40_ acres.

Said placer claim was located on the 20_ day of _July_, 20.

ATTEST:

Claimant(s) Name(s) and/or Signature(s)

Claimant(s) Name(s) and/or Signature(s)

Claimant(s) Name(s) and/or Signature(s)

BLM SERIAL NO.: CMC#_123456_.

17 Amendments and Address Changes

Recording an Amendment

An amendment to a location for an active mining claim or site can be made at any time. The amendment must be filed with the appropriate county recording office before it is filed with the BLM Colorado State Office.

An amendment may be made by creating a new COL and/or map and clearly writing amended at the top. An amendment may also be created by making the necessary changes on a copy of the original COL and/or map and clearly marking it as an amendment at the top. An amended location always relates back to the original location date of the mining claim or site. The BLM requires a \$10 nonrefundable processing fee to file an amended COL.

Amendments are used to:

- Correct or clarify omissions or defects in the original location certification;
- Change legal descriptions due to an error made on the original certificate (the location on the ground cannot be changed); and
- Change the claim name.

Amended COLs must be recorded at the proper county recorder's office prior to recordation with the BLM (43 CFR 3833.22). You must record amended COLs with the BLM within 90 days after you record the amendment in the county recording office. BLM will not recognize any amendment to your mining claim until you file it properly.

Recording a Change of Address

To change the address of a claimant, submit a note/letter identifying the claim or site name(s), the BLM serial number(s), the owners' name, and the current address and the new address you are reporting. There is no charge to file this document.

A change of address may also be made when filing the annual paperwork. Please make a note on the paperwork of the address change.

18 Transfers and Relinquishments

Transferring a Mining Claim

An unpatented mining claim is considered real property of which a person's interest may be transferred, purchased or conveyed to another. State laws govern transferring mining claims or sites (43 CFR 3833.32).

When an owner of an unpatented mining claim sells, assigns, or otherwise conveys all or any part of his interest in the claim they must file a transfer document with the county recorder's office and with the BLM Colorado State Office. The date the transfer document is signed and notarized (executed) is the effective date for the transfer according to state law (C.R.S. 38-30-113 (2015)).

In Colorado, the transfer document shall identify (C.R.S. 38-30-113 (2015)):

- Grantor's name
- Grantee's name and address
- Mining claim name and BLM serial number (legal description is helpful as well)
- County name where the mining claim is located
- Consideration the actual purchase price paid
- Grantor's Signature
- Signature of a notary public (C.R.S. 38-35-101 (2015))

County recording fees will vary, and the BLM has a \$10 nonrefundable per claim/ per grantee processing fee due at the time of filing with the BLM. This means if two grantee's (husband and wife) purchase one claim, the fee is \$20.

Transferring Association Placer Mining Claims

You may transfer, sell, or otherwise convey an association placer mining claim at any time to an equal or greater number of mining claimants. If you want to transfer an association placer claim to an individual or an association that is smaller in number than the association that located the claim you:

- a. must have discovered a valuable mineral deposit before the transfer; or
- b. You must reduce the acreage of the claim, so that you meet the 20-acre per locator limit.

Per 43 CFR 3830.5, a discovery means that you have found a valuable mineral deposit. Any association placer claim transferred that does not meet these requirements is not a valid mining claim.

Transferring Mining Claims/Sites held by a Maintenance Fee Waiver

If you take ownership of a mining claim that is subject to a waiver for the current assessment year, you must also qualify for the waiver.

If you do not qualify for the waiver, you must pay the annual maintenance fee by the September 1 following the date the transfer became effective under state law.

Abandonment (Relinquishment) of a Mining Claim

Upon abandonment of a claim or site (relinquishment) to the Federal Government, file a notice of relinquishment with the county recorder's office and the BLM CO State Office. No particular form is required; a letter is acceptable.

The name and address of the claimant, date of relinquishment (if different than the filing date), claim or site name, and the BLM serial number should be listed on the document. The relinquishment document may list multiple claims or owners as needed. All owners who are abandoning their interest must sign the document. There is no charge to file this document.

blank

19 The Lifecycle of a Mining Claim/Site

Prospecting and Research

Determine if the land is open to location and mineral entry by researching prior to staking a claim. It is strongly advised that you choose a different location if there is an active mining claim on the land.

Stake the Claim

Mark the four corners & discovery point with wooden posts or stone cairns. Colorado regulations require six posts, one at each corner and one at the center of each side line.

Certificate of Location (COL)

Prepare a certificate of location
Filed first with the local county recording office
Then file with the Bureau of Land Management (BLM)
Colorado State Office

Deadline for recording COL

- 1. BLM: 90 days
- 2. County:
 - a. 30 days for placer
 - b. 90 days for lode & mining sites.

File COL with BLM Colorado State Office

Pay proper processing fees to file

- \$37 Location Fee (refundable)
- \$20 Processing Fee (non-refundable)
- \$155 Maintenance Fee (refundable) **

At a future date, a land status determination will be done on the claim, and claimant will be notified of any discrepancies.

Total fees for a lode or a 20 acre placer mining claim or a mining site is: \$212

The assessment year is from September 1 through September 1.

Annual Maintenance Fee Requirement

- No reminder notifications from BLM
- Fee is due before September 1 each year.
- BLM Form 3830 can accompany payment

Maintenance Fees

- Lode mining claims or mining sites are \$155 per claim/site (Form 3830.5).
- Association placer claims are \$155 per each 20 acres or portion thereof within the placer claim (Form 3830.5a).

County Filing is Required by December 30

 File proof of payment or an Affidavit of Labor form stating "I have paid the maintenance fee in lieu of performing assessment work"

If you own 10 or fewer claims nationwide, you may file a Small Miner Maintenance Fee Waiver Certification (Form 3830-2).

Small Miner's

- Maintenance Fee Waiver Certification (Form 3830-2) is due on or before September 1
- The waiver is for the upcoming assessment year, not the current assessment year
- All claimants & related parties must only hold interest in 10 or fewer mining claims/sites nationwide throughout the entire assessment year to qualify as a small miner.
- The small miner status (10 or fewer claims nationwide) must be maintained the entire assessment year.
- If you or related parties obtain interest in over 10 claims nationwide at any time during the assessment year, the small miner status will be revoked and maintenance fees will be due.
- The most current Maintenance Fee Waiver Certification (Form 3830-2) is the only acceptable form
- This form must have original signatures of all claimants of record
- There is no fee to file this form with the BLM
- A \$100 worth of assessment work and the filing of an affidavit of assessment with the \$10 per claim processing fee is required on each mining claim covered by the waiver.
- Mill sites and tunnel sites covered by a waiver no work is required however filing a notice of intent to hold with the \$10 per site processing fee is required.

This form is not required to be recorded at the county so long as you file the affidavit of assessment work and/or the notice of intent to hold.

The assessment year is from September 1 through September 1.

\$100 Assessment Work Requirement

- The Maintenance Fee Waiver Certification (Form 3830-2) has a requirement that either an affidavit of assessment work or a notice of intent to hold along with the processing fee of \$10 per claim be filed by December 30 in the calendar year in which you filed the waiver, which must also be the same year that you have performed the work required.
- Mining claims have a \$100 of assessment work that must be done on each claim covered by the waiver, every year the maintenance fees are waived, and the affidavit of labor is the proper form that must be filed.
- Mill sites and tunnel sites no work is required, and the notice of intent to hold is the correct form to be filed.
- Affidavit of Assessment Work (Form 3830-004) is available for your use.
- There is no official form for the notice of intent to hold.
- No assessment work is due during the first assessment year your claim is filed, therefore a notice of intent to hold must be filed if you file a waiver for the upcoming assessment year.

County Filing is Required by December 30

• Affidavit of Labor form and/or Notice of Intent to Hold form must be filed.

Switching Status

Payment of Maintenance Fees to/from Small Miner Maintenance Fee Waiver

• If you paid maintenance fees the previous year and are now switching to filing a waiver, a Notice of Intent to Hold is due by the end of the calendar year that you filed a waiver.



- o The upcoming year the \$100 work requirement will be due for the assessment year covered by the waiver.
- If you filed a waiver the previous year, and are now paying maintenance fees for the upcoming year, the \$100 work requirement is still due for the past year (current year) covered by the waiver.
 - The affidavit of assessment work must be filed by the end of the current calendar year which would be the same year in which the work requirement was fulfilled.

The assessment year is from September 1 through September 1.

The Lifecycle of a Mining Claim

Additional Information

- Mining claim/site corners must have a monument on the ground.
- Only when a claimant files the certificate of location (COL)/& map with \$212.00 (or more if required) at BLM state office will a CMC number be assigned to the claim, a case file created, and the information entered in LR2000.
- The claimant must record the COL and map with the county clerk and recorder office, and provide the BLM state office with proof of recording; the county #'s are entered into LR2000.
- Upon receipt, the claim goes through a preliminary adjudication, review for defects on the COL such as:
 - o obvious acreage errors, mainly with association placers
 - o Mailing address's listed for numerous claimants
 - o Missing legal description information on COL or map
 - o Location date either missing or it is over 90 days from the date of filing
- A "notice of recordation" letter is sent to the claimant with copies of the filing, and a receipt.
- Land Status is performed to confirm the area is open to mineral entry.
- Claimant is required to fulfill annual assessment, either by paying the maintenance fee or qualifying/filing for a small miner waiver & performing \$100 worth of work on the claim.

Maintenance of a Mining Claim/Site

There is now a webpage for mining claimants in Colorado where important information will be posted involving the mining laws. The page is titled Current Announcements. Please check back often as we will keep the page current to improve customer service to Colorado mining claimants.

Where to File?

All filings for Federal unpatented mining claims in Colorado may be mailed or walked in to the:

Bureau of Land Management Colorado State Office 2850 Youngfield Street Lakewood, CO 80215-7076

The Andy Senti Public Lands Information Center will accept walk in filings and payments from 8:30 am to 4:45 pm, Monday through Friday. We will not accept any walk in filings or payments outside these hours. Do not leave filings with the mailroom or the guard's desk outside these hours.

New Online Maintenance Fee Payment Portal!

Mining Claimants can now pay their annual maintenance fees online at:

https://www.blm.gov/payportal/home.html

Where to find a form?

The most current mining claim forms are available at the BLM eForms website.

BE ALERT!

FILING REQUIREMENTS ARE SUBJECT TO CHANGE!

As an owner of Federal unpatented mining claims/sites you are responsible for keeping yourself informed of the changes in the filing requirements and the mining laws. Congress may pass legislation affecting filing requirements and the procedure may change.

Due: September 1

The Secretary has authorized an increase in the annual maintenance fee for mining claim(s)/site(s) on Federal land. These adjustments reflect changes in the Consumer Price Index (CPI). The final rule was published in the Federal Register on June 30, 2014 (79 FR 36662).

Maintenance Fees for Lode Claims or Mining Sites

The claimant must pay the \$155 maintenance fee payment for each lode mining claim or mining site by September 1 of each year.

The claimant may use the new form available titled Maintenance Fee Payment Form for Lode Claims, Mill Sites, and Tunnel Sites (**Form 3830-5 June 2014**), or provide a list of the claim/site name(s) and BLM serial number(s) for which the fees are being paid

Maintenance Fees for Placer Mining Claims

All existing placer mining claims that contain more than 20 acres will pay the annual maintenance fee based on the total acreage in the claim as follows:

Acreage in the Claim	Maintenance Fee Payment Due
<= 20 acres	\$155.00
> 20 acres and $<$ = 40 acres	\$310.00
> 40 acres and $<$ = 60 acres	\$465.00
> 60 acres and < = 80 acres	\$620.00
> 80 acres and < = 100 acres	\$775.00
> 100 acres and < = 120 acres	\$930.00
> 120 acres and < = 140 acres	\$1,085.00
> 140 acres and < = 160 acres	\$1,240.00

Key: <= means "less than or equal to"; > means "more than."

Claimants may use the new form available titled, Maintenance Fee Payment Form for Placer Mining Claims (Form 3830-5a June 2014), or provide a list of the claim/site name(s) and BLM serial number(s) for which the fees are being paid.

Form 3830-5 (June 2014)

UNITED STATES DEPARTMENT OF THE INTERIOR BUREAU OF LAND MANAGEMENT

MAINTENANCE FEE PAYMENT FORM FOR LODE CLAIMS, MILL SITES, AND TUNNEL SITES

em	itter Name:			
ail	ing Address:			
ity,	State, Zip:			
] c	heck here if this is a change of address.	FOR	COUNTY RECORDER'S USE	
		1	No. of claims/sites_x \$155 per claim/site Total due BLM \$	
1	The maintenance fee may be paid by cash, check, money of Deposit Account, or credit card (VISA, American Express, Eto the BLM State Office where your claim or site is recorpayment is mailed, the envelope must be postmarked by a rand received at the proper BLM State Office within 15 cale made by telephone using a credit card. A complete listing of the proper seem has found at http://www.blm.gov.	Discover, or Moded and received bona fide delegated and redeated and a series of the control of	(asterCard). Payments must be removed on or before September 1. It is very service on or before September the due date. Payments may also	nitted f the oer
	numbers can be found at http://www.blm.gov. The maintenance fee for the following claim(s)/site(s) applie	s to the assess	ment year	
	•	s to the assess	ment year BLM SERIAL NO.	
	The maintenance fee for the following claim(s)/site(s) applie	s to the assess	•	
	The maintenance fee for the following claim(s)/site(s) applie	s to the assess	•	
	The maintenance fee for the following claim(s)/site(s) applie	s to the assess	•	
	The maintenance fee for the following claim(s)/site(s) applie	s to the assess	•	
	The maintenance fee for the following claim(s)/site(s) applie	s to the assess	•	
	The maintenance fee for the following claim(s)/site(s) applie	s to the assess	•	
	The maintenance fee for the following claim(s)/site(s) applie	s to the assess	•	
	The maintenance fee for the following claim(s)/site(s) applie	s to the assess	•	
	The maintenance fee for the following claim(s)/site(s) applie	s to the assess	•	
	The maintenance fee for the following claim(s)/site(s) applie	s to the assess	•	
	The maintenance fee for the following claim(s)/site(s) applie		BLM SERIAL NO.	
	The maintenance fee for the following claim(s)/site(s) applie CLAIM/SITE NAME		BLM SERIAL NO.	

INSTRUCTIONS

- 1. This is an optional form that may be used to satisfy the requirements for the Bureau of Land Management (BLM) under the provisions of 43 U.S.C. §1744 and 30 U.S.C. §28f and the regulations thereunder (43 CFR part 3834). Since local and State laws may vary, you should contact your local and State agencies where the claims are located to ensure all applicable laws and requirements are satisfied.
- 2. This form should be used to pay the maintenance fee for lode mining claims, mill sites, and tunnel sites only. To pay the maintenance fee for placer mining claims, use Form 3830-5a.
- 3. Complete the section for the number of claims and the amount being remitted to the BLM.
- 4. Enter the year in paragraph 2 for the applicable assessment year.
- 5. List all mining claim or site names and the BLM serial number associated to the claim or site, if the BLM has notified you what the serial number is. Every attempt should be made to include the current BLM serial number for each claim or site listed.
- 6. The name and current mailing addresses of the person paying the maintenance fee(s) should be listed at the top of the form. If this is a change of address for a claimant, that should also be noted.
- 7. If needed, an additional sheet can be used to continue listing claim and site names and BLM serial numbers, or the name and current mailing address of additional claimants.
- 8. If paying by credit card, you must complete the following credit card information on page 3: (a) exact name on the face of the credit card; (b) amount paid; (c) type of card; (d) credit card number; (e) expiration date of the card; and (f) telephone number. You must also sign on page 3 to show authorization to charge the credit card.

NOTICES

THE PRIVACY ACT and 43 CFR 2.48(d) require that you be furnished with the following information in connection with the information requested by this form.

AUTHORITY: 30 U.S.C. 28f and 43 CFR part 3834 permit collection of the information requested by this form. **PRINCIPAL PURPOSE:** The BLM will use the information you provide to record the annual maintenance fee payment for the claims and sites listed and to verify that payment has been made in accordance with 30 U.S.C. 28f and 43 CFR part 3834.

ROUTINE USES: The BLM will only disclose this information in accordance with the provisions at 43 CFR 2.56(b) and (c).

EFFECT OF NOT PROVIDING INFORMATION: Disclosure of the requested information is required by 30 U.S.C. 28f and 43 CFR part 3834 for claimants paying the annual maintenance fee. The use of this specific form when paying the maintenance fee is optional. However, when paying the maintenance fee, it is the requested information on this form that is required to be submitted along with the fee. Failure to submit all the required information will delay the BLM's processing of the information and may preclude the BLM's acceptance of the maintenance fee payment, which may result in forfeiture of the mining claim(s) or site(s) by the claimant.

(Continued on page 3) (Form 3830-5, page 2)

COMPLETE THE FOLLOWING FOR CREDIT CARD PAYMENTS:

Exact name as sh	nown o	on cre	edit c	ard:								 				
Amount Paid: \$												 				
Type of Card:	Ov	ISA	\subset) M	AST]	ERC	ARD	\mathbb{C}) DIS	SCO'	VER	AM	ERI	CAN	EXI	PRESS
					C	RED	IT C	ARD	NU	MBI	ΞR					
Expiration Date:							Te	eleph	one l	No.:_						
Signature:												 				

Title 18 U.S.C. 1001 and 43 U.S.C. 1212 make it a crime for any person knowingly and willfully to make to any department or agency of the United States any false, fictitious or fraudulent statements or representations as to any matter within its jurisdiction.

NOTE TO BLM EMPLOYEES: DETACH THIS PAGE BEFORE FILING THIS FORM IN APPLICABLE CASE FILES.

Form 3830-5a (June 2014)

UNITED STATES DEPARTMENT OF THE INTERIOR BUREAU OF LAND MANAGEMENT

MAINTENANCE FEE PAYMENT FORM FOR PLACER MINING CLAIMS

	r Name:			
City, Sta	ate, Zip:			
Chec	k here if this is a change of	address.	FOR CO	UNTY RECORDER'S USE
			N To	o. of claimsotal due BLM \$
Depo to th payn and made numb	osit Account, or credit card be BLM State Office where ment is mailed, the envelop received at the proper BLM	(VISA, American Express, e your claim or site is rece must be postmarked by a State Office within 15 calit card. A complete listing www.blm.gov.	Discover, or Maste orded and received a bona fide delivery dendar days after the g of BLM State Off	and Management (BLM) Declin erCard). Payments must be remit on or before September 1. If y service on or before September due date. Payments may also ices with their addresses and pho
	CLAIM NAME	BLM SERIAL NO.	ACRES IN CLAIM	PAYMENT DUE TO THE BLM (See Instructions on Page 2)

INSTRUCTIONS

- This is an optional form that may be used to satisfy the requirements for the Bureau of Land Management (BLM) under the provisions of 43 U.S.C. §1744 and 30 U.S.C. §28f and the regulations thereunder (43 CFR part 3834). Since local and State laws may vary, you should contact your local and State agencies where the claims are located to ensure all applicable laws and requirements are satisfied.
- This form should be used to pay the maintenance fee for placer mining claims only. To pay the maintenance fee for lode mining claims, mill sites or tunnel sites, use Form 3830-5.
- 3. Complete the section for the number of claims and the amount being remitted to the BLM.
- Enter the year in paragraph 2 for the applicable assessment year. 4.
- List all mining claim names and the BLM serial number associated to the claim if the BLM has notified you what the serial number is. Every attempt should be made to include the current BLM serial number for each claim listed. List the acreage for each claim and the amount due based on the acreage. See the chart below for amounts due.
- The maintenance fee for placer mining claims is paid for every 20 acres of the claim **or portion thereof**. When making a maintenance fee payment for your placer claim, you should make your payment in accordance with the following chart:

Number of acres in the claim	Maintenance Fee Payment Due Per Claim
< = 20 acres	\$155
> 20 acres but < = 40 acres	\$310
> 40 acres but < = 60 acres	\$465
> 60 acres but < = 80 acres	\$620
> 80 acres but < = 100 acres	\$775
> 100 acres but < = 120 acres	\$930
> 120 acres but < = 140 acres	\$1,085
> 140 acres but < = 160 acres	\$1,240
> 160 acres	Contact the BLM

Legend: > means greater than; < means less than; = means equal to

- The name and current mailing addresses of the person paying the maintenance fee(s) should be listed at the top of the form. If this is a change of address for a claimant, that should also be noted.
- If needed, an additional sheet can be used to continue listing claim names, BLM serial numbers, acres in claim, payment due or the name and current mailing address of additional claimants.
- If paying by credit card, you must complete the following credit card information on page 4: (a) exact name on the face of the credit card; (b) amount paid; (c) type of card; (d) credit card number; (e) expiration date of the card; and (f) telephone number. You must also sign page 4 to show authorization to charge the credit card.

NOTICES

THE PRIVACY ACT and 43 CFR 2.48(d) require that you be furnished with the following information in connection with the information requested by this form.

AUTHORITY: 30 U.S.C. 28f and 43 CFR part 3834 permit collection of the information requested by this form. PRINCIPAL PURPOSE: The BLM will use the information you provide to record the annual maintenance fee payment for the claims listed and to verify that payment has been made in accordance with 30 U.S.C. 28f and 43 CFR part 3834.

ROUTINE USES: The BLM will only disclose this information in accordance with the provisions at 43 CFR 2.56(b) and (c). EFFECT OF NOT PROVIDING INFORMATION: Disclosure of the requested information is required by 30 U.S.C. 28f and 43 CFR part 3834 for claimants paying the annual maintenance fee. The use of this specific form when paying the maintenance fee is optional. However, when paying the maintenance fee, it is the requested information on this form that is required to be submitted along with the fee. Failure to submit all the required information will delay the BLM's processing of the information and may preclude the BLM's acceptance of the maintenance fee payment, which may result in forfeiture of the mining claim(s) by the claimant.

(Form 3830-5a, page 2)

COMPLETE THE FOLLOWING FOR CREDIT CARD PAYMENTS:

Exact name as sh	own o	on cre	edit o	card:													
Amount Paid: \$																	
Type of Card:	Ov	ISA	\subset) м.	ASTI	ERC.	ARD	C	DIS	SCO'	VER	\bigcirc) AM	IERI	CAN	[EX]	PRESS
					C	RED	IT C	ARD	NU	MBI	ER						
Expiration Date:							Te	eleph	one l	No.:_							
Signature:																	

Title 18 U.S.C. 1001 and 43 U.S.C. 1212 make it a crime for any person knowingly and willfully to make to any department or agency of the United States any false, fictitious or fraudulent statements or representations as to any matter within its jurisdiction.

NOTE TO BLM EMPLOYEES: DETACH THIS PAGE BEFORE FILING THIS FORM IN APPLICABLE CASE FILES.

Due: September 1

To waive the maintenance fee requirement for mining claim(s)/site(s), each claimant must qualify as a "small miner". This means they and all related parties have an interest in no more than 10 unpatented mining claim(s)/site(s) nationwide, throughout the entire assessment year.

To apply as a small miner, it is <u>mandatory</u> that you use an official Maintenance Fee Waiver Certification (Form 3830-2), commonly referred to as a small miner's waiver. It is suggested that the most current version of Maintenance Fee Waiver Certification (Form 3830-2) be completed and filed with the BLM <u>by September 1</u> <u>BEFORE each assessment year you are applying for</u>. There is no fee requirement.

The information required to be on a small miner's waiver is:

- The assessment year dates for which you are filing
- The claim name(s) and BLM serial number(s)
- All owner(s) must be listed on the form including their current address(s)
- Original signature of each owner or designated agent for each owner(s) name listed

A claimant may file separate small miner waivers for each claim if necessary.

Notice: If you currently hold mining claims under a waiver and you purchase, inherit, or otherwise obtain mining claims or sites that are subject to a waiver:

- 1. All claimants and related parties must only hold interest in 10 or fewer claims/sites nationwide throughout the entire assessment year to continue to hold any of the claims under a small miner waiver.
- 2. You must also qualify for the waiver in order for BLM to continue to apply the waiver to the claims/sites you have received in a transfer.
- 3. If you or related parties on the claim/site do not qualify for the waiver, the annual maintenance fee for the current assessment year must be paid by the September 1 for all claims held by a waiver, following the date the transfer became effective under state law. This would be in addition to the maintenance fee payment that is due by September 1 for the upcoming year.

When filing a small miner's waiver, it is required to file either an Affidavit of Assessment Work (Form 3830-004) or a Notice of Intent to Hold (NOI) along with a \$10 per claim/site processing fee by December 30 of the calendar year in which the assessment year ends.

23 Example – Maintenance Fee Waiver

NOT AN
OFFICIAL FORM

DEPARTMENT OF THE INTERIOR
BUREAU OF LAND MANAGEMENT

MAINTENANCE FEE WAIVER CERTIFICATION

SEE INSTRUCTIONS ON PAGE 2

THIS IS AN EXAMPLE FORM.

DO NOT USE THIS TO FILE
WITH THE BLM.

- 1. This small miner waiver is filed for the assessment year beginning on September 1, 2016 and ending on September 1, 2017.
- 2. The undersigned and all related parties owned ten or fewer mining claims, mill, or tunnel sites located and maintained on Federal lands in the United States of America on September 1, 2016.
- 3. The undersigned have performed the assessment work required by law for each mining claim listed prior to filing this waiver and understand that by filing this form, the undersigned must file an affidavit of assessment work with the BLM by December 30th following the filing of this waiver.
- 4. The undersigned understand that if the assessment work obligation has not yet come due under 30 U.S.C. 28 (for those claims in their first assessment year only), a notice of intent to hold reciting this condition must be recorded by the December 30th following the filing of this waiver.
- 5. The undersigned understand that mill and tunnel sites may also be listed on this waiver and be waived from payment of the maintenance fee, and that a notice of intent to hold for these sites is required to be filed with the BLM by the December 30th following the filing of this waiver.
- 6. The undersigned understand and acknowledge that pursuant to 43 U.S.C. 1212 and 18 U.S.C. 1001, the filing or recording of a false, fictitious, or fraudulent documents with the BLM may result in a fine of up to \$250,000, a prison term not exceed five years, or both.
- 7. The mining claims, mill or tunnel sites for which this waiver from payment of the maintenance fees is requested are:

CLAIM OR SITE NAME	BLM RECORDATION SERIAL NUMBER
1. RETIREMENT FUND	CMC 123456
2.	CHIC IMOTO
3.	
4.	
5.	
6.	
7.	
8.	
9.	
10.	
The owner(s) (claimants) of the above mining claims and sites are:	
Clarina mada Nama	Claim and an Accepte Original Cian atoms
Claimants Name	Claimants or Agents Original Signature
Claimants Name (Owner's Name – Please Print)	Claimants or Agents Original Signature (Owner's Signature)
(Owner's Name – Please Print)	(Owner's Signature)
(Owner's Name – Please Print) Claimants Address	(Owner's Signature) Claimants Address Continued
(Owner's Name – Please Print)	(Owner's Signature)
(Owner's Name – Please Print) Claimants Address	(Owner's Signature) Claimants Address Continued
(Owner's Name – Please Print) Claimants Address	(Owner's Signature) Claimants Address Continued
(Owner's Name – Please Print) Claimants Address (Owner's Mailing Address)	(Owner's Signature) Claimants Address Continued (City) (State) (Zip Code)
(Owner's Name – Please Print) Claimants Address (Owner's Mailing Address) (Owner's Name – Please Print)	(Owner's Signature) Claimants Address Continued (City) (State) (Zip Code) (Owner's Signature)
(Owner's Name – Please Print) Claimants Address (Owner's Mailing Address)	(Owner's Signature) Claimants Address Continued (City) (State) (Zip Code)
(Owner's Name – Please Print) Claimants Address (Owner's Mailing Address) (Owner's Name – Please Print)	(Owner's Signature) Claimants Address Continued (City) (State) (Zip Code) (Owner's Signature)
(Owner's Name – Please Print) Claimants Address (Owner's Mailing Address) (Owner's Name – Please Print)	(Owner's Signature) Claimants Address Continued (City) (State) (Zip Code) (Owner's Signature) (City) (State) (Zip Code)

Form 3830-2 (October 2013)

UNITED STATES DEPARTMENT OF THE INTERIOR BUREAU OF LAND MANAGEMENT

MAINTENANCE FEE WAIVER CERTIFICATION

FORM APPROVED OMB NO. 1004-0114 Expires: October 31, 2016

SEE INSTRUCTIONS ON PAGE 2

TTI: 11 : : : : : : : : : : : : : : : : :		1 1: 0 1 1
. This small miner waiver is filed for the assessment	nt vear beginning on Sentember I	and ending on September 1.

- 2. The undersigned and all related parties owned ten or fewer mining claims, mill, or tunnel sites located and maintained on Federal lands in the United States of America on September 1,
- The undersigned have performed the assessment work required by law for each mining claim listed prior to filing this waiver and understand that by filing this form, the undersigned must file an affidavit of assessment work with the Bureau of Land Management (BLM) by the December 30th following the filing of this waiver.
- The undersigned understand that if the assessment work obligation has not yet come due under 30 U.S.C. 28 (for those claims in their first assessment year only), a notice of intent to hold reciting this condition must be recorded by the December 30th following the filing of this waiver.
- The undersigned understand that mill and tunnel sites may also be listed on this waiver and be waived from payment of the maintenance fee, and that a notice of intent to hold for these sites is required to be filed with the BLM by the December 30th following the filing of this waiver.

CLAIM OR SITE	ENAME	BLM REG	CORDATION SERIA	L NUMBER
1.				
2.				
3.				
l.				
5.				
i.				
•				
3.				
).				
0.				
(Owner's Name - Please Print)		(Own	er's Signature)	
(Owner's Name - Please Print) (Owner's Mailing Address)		(Own	er's Signature) (State)	(Zip Code)
(Owner's Mailing Address)		(City)	(State)	(Zip Code)
(Owner's Mailing Address) (Owner's Name - Please Print)		(City) (Own	(State)	
(Owner's Mailing Address)		(City)	(State)	
(Owner's Mailing Address) (Owner's Name - Please Print)		(City) (Own	(State)	
(Owner's Mailing Address) (Owner's Name - Please Print) (Owner's Mailing Address)		(City) (Own	(State) er's Signature) (State)	(Zip Code)
(Owner's Mailing Address) (Owner's Name - Please Print) (Owner's Mailing Address) (Owner's Name - Please Print)		(City) (Own (City) (Own	(State) er's Signature) (State) er's Signature)	(Zip Code)
(Owner's Mailing Address) (Owner's Name - Please Print) (Owner's Mailing Address) (Owner's Name - Please Print) (Owner's Mailing Address)		(City) (Own (City) (Own	(State) er's Signature) (State) er's Signature) (State)	(Zip Code)

(Owner's Name - Please Print)	(Own	ner's Signature)	
(Owner's Mailing Address)	(City)	(State)	(Zip Code
(Owner's Name - Please Print)	(Own	ner's Signature)	
(Owner's Mailing Address)	(City)	(State)	(Zip Code
(Owner's Name - Please Print)	(Own	ner's Signature)	
(Owner's Mailing Address)	(City)	(State)	(Zip Code
(Owner's Name - Please Print)	(Own	ner's Signature)	
(Owner's Mailing Address)	(City)	(State)	(Zip Code

INSTRUCTIONS

- 1. This certification is made under the provisions of 43 U.S.C. § 1744 and 30 U.S.C. §28-28k and the regulations thereunder (43 CFR Part 3830).
- 2. The claimant(s) must fill in the dates in paragraph 1 for the beginning and ending of the assessment year for which this waiver is sought.
- 3. The claimant(s) must fill in the date in paragraph 2 for the beginning of the assessment year for which this waiver is sought.
- 4. All claim and site names and BLM serial numbers must be listed for the mining claims, mill sites, and tunnel sites for which the waiver is sought.
- 5. All owners of the mining claims, mill sites, and tunnel sites and their addresses must be given.
- 6. This waiver form must be signed by all the claimants or their designated agent, in original form. If an agent is designated, a notarized designation of agent, signed by all of the claimants with proper address given, must be submitted with this waiver.
- 7. This form must be filed no later than September 1st for the upcoming assessment year in the BLM State Office where the mining claims or sites are recorded, or the waiver cannot be granted by the BLM. (Example: To obtain a waiver for the assessment year 2012, which begins on September 1, 2011, you must qualify for and file for a waiver no later than September 1, 2011, in the proper BLM State Office.)
- 8. For all mining claims which require assessment work, you must record an affidavit of labor on or before the December 30th immediately following the filing of this waiver. For all other mining claims or sites waived, you must record a notice of intent to hold on or before the December 30th immediately following the filing of this waiver.
- 9. Mill and tunnel sites may also be listed on this waiver and be waived from payment of the maintenance fee. A notice of intent to hold for these sites is required to be filed by the December 30th following the filing of this waiver.

FOR OFFICIAL USE ONLY

(Continued on page 3) (Form 3830-2, page 2)

NOTICES

The Privacy Act and 43 CFR 2.48(d) require that you be furnished the following information in connection with the information requested by this form.

AUTHORITY: 30 U.S.C. 28f and 43 CFR part 3835 permit collection of the information requested by this form.

PRINCIPAL PURPOSE: The BLM will use the information you provide to verify that the owner(s) (claimants(s)) of a mining claim has/have complied with 30 U.S.C. 28f and 43 CFR part 3835 and is/are entitled to perform assessment work in lieu of paying the maintenance fee for the mining claims listed on this form.

ROUTINE USES: The BLM will only disclose this information in accordance with the provisions at 43 CFR 2.56(b) and (c). EFFECT OF NOT PROVIDING INFORMATION: Disclosure of the requested information is required by 30 U.S.C. 28f and 43 CFR part 3835 for those claimants qualified to request the small miner waiver allowed. Failure to submit all the requested information or to complete this form will delay the BLM's processing of the form and may preclude the BLM's acceptance of the maintenance fee waiver request, which may result in forfeiture of the mining claim or site by the claimant.

The Paperwork Reduction Act requires us to inform you that:

The BLM collects this information to determine whether or not you are qualified for waiver of maintenance fees. Submission of the requested information is necessary to obtain or retain a benefit.

You do not have to respond to this or any other Federal agency-sponsored information collection unless it displays a currently valid OMB control number.

BURDEN HOURS STATEMENT: Public reporting burden for this form is estimated to average 20 minutes per response, including the time for reviewing instructions, gathering and maintaining data, and completing and reviewing the form. You may submit comments regarding the burden estimate or any other aspect of this form to: U.S. Department of the Interior, Bureau of Land Management (1004-0114), Bureau Information Collection Clearance Officer (WO-630), Mail Stop 401 LS, 1849 C St., N.W., Washington, D.C. 20240.

Due: December 30

If a small miner's waiver is filed, the claimant must perform a minimum amount of labor or make improvements worth \$100 each year, and file an Affidavit of Assessment Work (Form 3830-004), along with a \$10 per claim processing fee in the BLM State Office by December 30 of the calendar year in which the assessment year ends.

There is a new BLM form that may be used titled Affidavit of Annual Assessment Work (Form 3830-004), or claimants may create an affidavit so long as it has the following required information on the document:

- The statement "the undersigned have performed \$100 worth of assessment work as required by law (30 U.S.C. 28) for each mining claim listed".
- Claimant name and current address
- Claim name(s) and BLM serial number(s)
- Date range in which the work was performed

Since 1992, and according to State of Colorado law (C.R.S. 34-43-114), the claimant may pay the annual maintenance fee per claim or site in lieu of performing the annual assessment work.

Assessment work is work or labor performed in good faith that tends to develop the claim and directly helps in the extraction of minerals. Geological, geophysical, and geochemical surveys may qualify as assessment work for a limited period. However, a requirement for use of these surveys is the filing of a detailed report, including basic findings.

The assessment work must be performed within the assessment year, and the Affidavit of Assessment Work (Form 3830-004), along with a \$10 per claim processing fee in the BLM State Office by December 30 of the calendar year in which the assessment year ends.

Assessment work is not a requirement for owners of mill or tunnel sites. However, they must file a Notice of Intention to Hold (NOI) along with the processing fee of \$10 per mining site by December 30 with the BLM.

Performance of assessment work need not occur during the first assessment year of location as the initial maintenance fee is paid when the mining claim/site was located. However, for claims located between September 1 and December 31, and if the claimant is filing a waiver for the upcoming assessment year, the claimant must file a Notice of Intention to Hold (NOI) the claim with the BLM by December 30 of the following calendar year.

IMPORTANT REMINDER: For those claimants who filed a waiver last year, you must still file an Affidavit of Assessment Work on or before December 30th, regardless of whether you pay the maintenance fee for the upcoming assessment year.

25 Example – Affidavit of Assessment Work

THIS IS NOT AN OFFICAL FORM		UNITE DEPARTMENT BUREAU OF LA AFFIDAVIT OF ANN	AND MANA	NTERIOI AGEMEN	ΙΤ	THIS IS AN EXAMPL DO NOT USE THIS TO WITH THE BLM.			
NAME: CLAIM ADDRESS: CLA	ANT AIMA		NTINUED		F		NTY RECORDER'S US	E	
	of Claims: 10/claim: al due BLM \$:								
TO ALL WHOM	IT M	AY CONCERN:							
=		es that at least \$100 per claim	_		_		= =		
		sessment work for the assessr d in the County of					for the following contigue	ous unpatented	
BLM Serial No.		Name of Claim		p Rg	Sec Me 172W 6 th		County Recordation Book and Page No.	Date	
CMC 123456		RETIREMENT FUND	Exc	impie. II	12110	1 141	Initial Claim Locati		
							County Recording	g Number	
for each claim). It	f a ge	ovements (specify what was only ological, geochemical, or geoc	physical su I report, and	rvey was	performed it was filed	, as per 30	U.S.C. 28-1, reference the County Recorder:	ne title of the	
Description	of Wo	ork Performed	Value of '				Date Work Was Per		
			worth of w	claim			Work must be performe assessment year that you		
		ress of each person who performse print)	rmed the la		•		ess (please print)		
Ivaille	(bieg	oc print)		Cu	ment Wiall	ing Addit	os (picase print)		
		ress of each person who holds cate if there is a change of ad		the subje	ct mining	claim(s) f	or the valuable minerals c	ontained	
Name (please prin	t)	Curren	t Mailing A	ddress (p	lease print)			
erected upon the s	ubjec	es that on the date of (Local trick), and all notices requirement monument bore or cont	uired by lav						
	THIS IS NOT AN OFFICAL FORM – DO NOT USE TO FILE WITH THE BLM								

Form 3830-4 (October 2013)

UNITED STATES DEPARTMENT OF THE INTERIOR BUREAU OF LAND MANAGEMENT

FORM APPROVED OMB NO.: 1004-0114 Expires: October 31, 2016

AFFIDAVIT OF ANNUAL ASSESSMENT WORK

WHEN DECORD	ED MAII DOCUMENT I	· ·					
	ED, MAIL DOCUMENT T						
TAME:			_				
ADDRESS:			-				
CITY, STATE, ZIP:	:		_	F	OR CO	UNTY RECORDER'S U	JSE
						No. of Claims	
						x \$10/claim	
						Total due BLM \$	
TO ALL WHOM	IT MAY CONCERN:						_
September 1,	for equivalent value adde	g contigue of Tp	ous unp	Sec	Mer	claim(s), located in the	e County of
BLM Serial No.	Name of Claim	Exam	ple: 13N	5E 14 N	IDM	Book and Page No.	Date
	_						

(Continued on page 2)

	Description of Work l	Performed	Value of Work Performed	Date Work Was Performed
S .	Name and mailing address of each	person who performed the	abor and improvements:	
	Name and mailing address of each part (please print)	person who performed the Current Mailing Ad	•	
	Name (please print) Name and mailing address of each	Current Mailing Ad	Idress (please print) Institute the subject mining clai	m(s) for the valuab
	Name (please print)	Current Mailing Ad	Idress (please print) Institute the subject mining clai	m(s) for the valual

(Continued on page 3) (Form 3830-4, page 2)

claim(s).			
I hereby certify under penalty of perjury under foregoing statements are true and correct:	the laws of the State	of	_ that the
(Signature of person responsible for above staten	Date:		
Title 18 U.S.C. 1001 and 43 U.S.C. 1212 make it a crime for agency of the United States any false, fictitious or fraudulent			
Not	tary Block		
SUBSCRIBED AND SWORN TO before me, this	day of	20	
By:			
(Signature of Affiant)			
Title:			
My Commission Expires:			

markings sufficient to appropriately designate the corner of the claim to which it pertains and the name of the

INSTRUCTIONS

- 1. This is an optional form that may be used to satisfy the requirements for the Bureau of Land Management (BLM) under the provisions of 43 U.S.C. §1744 and 30 U.S.C. §28-28d and the regulations thereunder (43 CFR part 3835). Since local and State laws may vary, you should contact your local and State agencies where the claims are located to ensure all applicable laws and requirements are satisfied.
- 2. The claimant(s) must fill in the date in paragraph 1 for the applicable assessment year and the county and state where the claims are located.
- 3. All claim names, BLM serial numbers, legal descriptions, and original county recording information must be listed for the claims pertaining to this assessment notice.
- 4. The claimant(s) must complete paragraph 2 listing all labor or improvements which was performed on or did benefit the subject mining claims. The value and date of the labor or improvements must also be listed. The total amount of labor or improvements can be listed, but the total expenditure must equal at least \$100 for each claim.
- 5. The names and current mailing addresses of the person(s) performing the labor shall be listed in paragraph 3.
- 6. The name and current mailing address of each owner (claimant) of the claims shall be listed in paragraph 4. The mailing address shall be the owner's address and not the address of an agent or anyone representing the claimant. Be sure to note if there has been a change of address.
- 7. Paragraph 5 shall be completed to show the date it was verified that all monuments required by law were properly erected, all notices were posted, and that corners were appropriately designated for all claims listed.
- 8. An exact legible reproduction or duplicate (other than microfilm or other electronic media) of this affidavit or another type of affidavit of assessment work that you file or will file in the county where each claim is located, must be filed with the BLM on or before December 30 of the calendar year in which the assessment year ends. For mill or tunnel sites, a separate notice of intent to hold must be filed with the BLM on or before December 30. Requirements for filing a notice of intent to hold can be found at 43 CFR 3835.33.
- 9. A processing fee of \$10 for each claim listed must be remitted to the BLM along with this or any other affidavit of assessment work.

(Continued on page 4) (Form 3830-4, page 3)

NOTICES

THE PRIVACY ACT and 43 CFR 2.48(d) require that you be furnished with the following information in connection with the information requested by this form.

AUTHORITY: 30 U.S.C. §28-28d and 43 CFR part 3835 permit collection of the information requested by this form.

PRINCIPAL PURPOSE: The BLM will use the information you provide to document compliance with 43 U.S.C. 1744 and that assessment work has been completed in accordance with 30 U.S.C. § 28-28d and 43 CFR part 3835 in lieu of paying the maintenance fee for the mining claims listed on this form.

ROUTINE USES: The BLM will only disclose this information in accordance with the provisions at 43 CFR 2.56(b) and (c).

EFFECT OF NOT PROVIDING INFORMATION: Disclosure of the requested information is required by 30 U.S.C. § 28-28d and 43 CFR part 3835 for claimants qualified to perform assessment work in lieu of paying the maintenance fee. Failure to submit all the requested information or to complete this form will delay the BLM's processing of the form and may preclude the BLM's acceptance of the assessment work information, which may result in forfeiture of the mining claim(s) by the claimant.

THE PAPERWORK REDUCTION ACT requires us to inform you that:

Use of this form is optional. You must perform assessment if a waiver to pay the maintenance fee has been requested. This form is provided to help you attest that annual assessment work has been completed in lieu of paying the maintenance fee for your claim(s). Submission of the requested information is necessary to obtain or retain a benefit.

You do not have to respond to this or any other Federal agency-sponsored information collection unless it displays a valid OMB control number.

BURDEN HOURS STATEMENT: The estimated public reporting burden for this form is 30 minutes per response, including the time for reviewing instructions, gathering and maintaining data, and completing and reviewing the form. You may submit comments regarding the burden estimate or any other aspect of this form to: U.S. Department of the Interior, Bureau of Land Management (1004-0114), Bureau Information Collection Clearance Officer (WO-630), 1849 C Street, N.W., Room 2134LM, Washington, D.C. 20240.

Due: December 30

A Notice of Intention to Hold Mining Claim(s)/Site(s) (NOI) may be filed in the following circumstances:

- It is the first year you have located your claim, and a small miner waiver has been filed for the upcoming year
 - o (assessment work is not required the first year of location)
- A small miner waiver has been filed on a tunnel or mill site claim
 - o (assessment work is not required on mining sites)
- The maintenance fee has been paid for the current year, and a small miner waiver is being filed for the upcoming assessment year
 - o (switching from paying maintenance fee to filing as a small miner waiver)
- The BLM has issued a decision granting a deferment of assessment work

There is not a BLM form available to use to file a Notice of Intention to Hold (NOI) the mining claim(s)/site(s). Claimants may use the <u>forms available from other states</u> or create a form that meets the state and federal requirements. The NOI form must state:

- BLM serial number(s) and claim name(s)
- Change in mailing address of the claimant(s)
- Statement as to why assessment work is not required
- Signature of claimant(s) or their designated agent(s)

Situations that require a NOI to be filed by December 30th of the calendar year are described below:

- a) When switching from paying Maintenance Fees to filing a Maintenance Fee Waiver:
 - 1. A maintenance fee was paid the previous year,(this includes the required first year/initial maintenance fee due to locate a mining claim/site), and
 - 2. a Maintenance Fee Waiver is filed for the upcoming year,

The NOI along with a \$10 per claim/site processing fee is due by December 30 of the calendar year in which the Maintenance Fee Waiver is filed.

- b) When Assessment Work is not required:
 - 1. A Maintenance Fee Waiver was filed in the previous year, and
 - 2. no assessment work is required (because it is a mining site or the deferment of assessment work has been granted),

The NOI along with a \$10 per claim/site processing fee is due by December 30 of the calendar year (the same year) that the assessment work requirement would be due.

27 Example – Notice of Intent to Hold (NOI)

THIS IS NOT AN OFFICAL FORM

NOTICE OF INTENT TO HOLD (NOI) MINING CLAIM(S)/SITE(S)

THIS IS AN EXAMPLE FORM.

DO NOT USE THIS TO FILE WITH THE BLM.

TO ALL WHOM IT MAY CONCERN:

I (We) intend to hold the claim(s) and/or site(s) listed below for the assessment year **2016**, and has filed or will file a NOI in the country in which the claim is located.

The reason for filing a NOI instead of an Affidavit of Assessment Work/Labor (POL) (check one):

- o Mill Site or Tunnel Site
- o Mining Claim(s)/Site(s) were located during the current assessment year
- o Assessment work obligation has not yet come due

The Certificate(s) of Location and map(s) for said claim(s)/site(s) is filed in the ______ County records

The Certificate(s) of Location and map	(s) for said claim(s)/site(s)	is fried in theCount	y records.
Name of Claim(s) or Site(s):	BLM Se	rial No(s):	
RETIREMENT FUND	CMC 55	5555	
A total number of claim(s) is be		t.	
Name(s) and mailing address (es) of	owner(s)/claimant(s):		
			_
Dated this day of, 20			
Signed By:			
Owner, Claimant, Agent,	<u>Signature</u>		
THIS IS NOT AN OI	FICAL FORM – DO NOT US	E TO FILE WITH THE BLM	

NEW MINING CLAIMS

Scenario #1

When a new claim is located (location date) prior to September 1, 2015 and the claim is not filed with the BLM until after September 1, 2015, it bridges two assessment years (referred to as a Bridge Claim). What is due at the time of filing with the BLM?

Location	Date Filed with	New Location Filing Fees		Additional Requirement
Date	BLM			
7-1-2015	9-15-2015	\$212	PLUS	\$155 maintenance fee for 2016 assessment year
		(for 2015 assessment year)		Or
Located in				Maintenance Fee Waiver for the 2016 assessment
the 2015				year
assessment				-
year				

Scenario #2

A new lode mining claim location located and filed with the BLM close to the September 1st assessment year deadline, and the claimant pays the maintenance fee every year after location.

Location Date	Date Filed with BLM &	By September 1, 2015	By December 30, 2015	By September 1, 2016	By December 30, 2016
Dute	Fees	2015	2015	2010	2010
7-1-2015	7-5-2015	Pays \$155	No Filing	Pays \$155	No Filing
	\$212	maintenance fee for	Requirement	maintenance fee for	Requirement
Located in		the 2016 assessment		2017 assessment year	
the 2015		year			
assessment					
year					

Scenario #3

A new lode mining claim location located and filed with the BLM close to the September 1st assessment year deadline, and the claimant files a waiver after the first year of location.

Location Date	Date Filed with BLM &	By September 1, 2015	By December 30, 2015	By September 1, 2016	By December 30, 2016
	Fees				
7-1-2015	7-5-2015	Files a Waiver for	A Notice of Intent	Files a Waiver for the	Files 2016 Affidavit of
	\$212	the 2016 assessment	to Hold for the 2015	2017 assessment year	Assessment Work
Located in		year	assessment year		showing at least \$100 of
the 2015	(for 2015		because work not		work performed from
assessment	assessment		yet due.		9/1/2015 to 9/1/2016.
year	year)				

EXISTING MINING CLAIMS

Scenario #4

A claimant pays maintenance fees on an existing claim, then switches to filing a waiver certification the next year, and then switches back to paying maintenance fees the following year.

	j cur, urra urrar s		, u. j. 111. g. 111. u. 111. u. 111. u. 1		
By	By	By	By	By	By
Sept. 1, 2013	Dec. 30, 2013	Sept. 1, 2014	Dec. 30, 2014	Sept. 1, 2015	December 30, 2015
Has paid	No Filing	Files a waiver	Notice of Intent to	Pays the maintenance	Files 2015 Affidavit
maintenance	Requirement	for 2015	Hold for 2014 is	fee for the 2016	of Assessment
fees since		assessment year	due, because	assessment year.	Work showing at
location &			claimant switched		least \$100 of work
pays			to a waiver		performed from
maintenance					9/1/2014 to
fee for 2014					9/1/2015.
assessment					
year					

Scenario #2

What happens when a claimant has been filing for the waiver on an existing claim and switches to paying the maintenance fee for the next year and then back to filing for the waiver for the following year.

By	By	By	By	By
Sept. 1, 2013	Dec. 30, 2013	Sept. 1, 2014	Dec. 30, 2014	Sept. 1, 2015
Has filed waivers since location & files a waiver for the 2014 assessment year	Files 2013 Affidavit of Assessment Work showing at least \$100 of work performed from 9/1/2012 to 9/1/2013.	Pays 2015 maintenance fee	Files 2014 Affidavit of Assessment Work showing at least \$100 of work performed from 9/1/2013 to 9/1/2014.	

Continued below...

By	By	By
December 30, 2015	September 1, 2016	December 30, 2016
A notice of intent to hold for 2015 is due, because they switched to a waiver.	Files a waiver for the 2017 assessment year	Files 2016 Affidavit of Assessment Work showing at least \$100 of work performed from 9/1/2015 to 9/1/2016.

29 Code of Federal Regulation Material – Mining Claims/Sites



Mining Claims & Sites, Key Terms Defined

Aliquot part means a legal subdivision of a section of a township and range, except fractional lots, by division into halves or quarters.

Amendment means the act of making a change in a previously recorded mining claim or site as described in § 3833.21 of this chapter.

Annual FLPMA documents means either a notice of intent to hold, or an affidavit of assessment work, as prescribed in section 314(a) of FLPMA (43 U.S.C. 1744(a)). The term "proof of labor" (commonly used to describe this document) means the same as "affidavit of assessment work" as used in this part. See parts 3835 and 3836 of this chapter for further information.

Assessment year means a period of 12 consecutive months beginning on September 1 each year. See part 3836 of this chapter for further information.

Bench placer claim means a placer mining claim located on terraces or former floodplains made of gravel or sediment or both on the valley wall or slope above the current riverbed, and created when the river previously was at a higher topographic level than now.

BLM State Office means the Bureau of Land Management State Office listed in § 1821.10 of this chapter having jurisdiction over the land in which the mining claims or sites are situated.

Claimant means the person under state or Federal law who is the owner of all or any part of an unpatented mining claim or site.

Closed to mineral entry means the land is not available for the location of mining claims or sites because Congress, BLM, or another surface managing agency has withdrawn or otherwise segregated the lands from the operation of the General Mining Law, often subject to valid existing rights.

Control means actual control, legal control, or the power to exercise control, through or by common directors, officers, stockholders, a voting trust, or a holding company or Investment Company, or any other means. BLM may determine, based on evidence that we find adequate, that a stockholder who is not an officer or director, or who is not a majority shareholder, of a company or corporation exercises control as defined in these regulations.

Discovery means that a mining claimant has found a valuable mineral deposit.

Federal lands means any lands or interest in lands owned by the United States, subject to location under the General Mining Law, including, but not limited to, those lands within forest reservations in the National Forest System and wildlife refuges in the National Wildlife Refuge System.

Filed means a document is—

- (a) Received by BLM on or before the due date; or
- (b)(1) Postmarked or otherwise clearly identified as sent on or before the due date by a *bona fide* mail delivery service, and
 - (2) Received by the appropriate BLM state office either:
 - (i) Within 15 calendar days after the due date; or
 - (ii) On the next business day after the 15th day, if the 15th day is not a business day (see subpart 1822 of this chapter).

FLPMA means the Federal Land Policy and Management Act of 1976, as amended (43 U.S.C. 1701 et seq.).

Forfeit or forfeiture means the voidance or invalidation of an unpatented mining claim or site. The terms "abandoned and void", "null and void," "void ab initio" and "forfeited" have the same effect in these regulations.

General Mining Law means the Act of May 10, 1872, as amended, (codified as 30 U.S.C. 22-54).

Gulch placer claim means a placer claim located on the bed of a river contained within steep, nonmineral canyon walls. The form of the river valley and nonmineral character of the valley walls preclude the location of the claim by aliquot parts and a metes and bounds description is necessary.

Local recording office means the county or state government office established under state law where you are usually required to record all legal documents including, but not limited to, deeds and wills.

Location fee means the one-time fee that 30 U.S.C. 28g requires you to pay for all new mining claims and sites at the time you record them with BLM. See § 3830.21 for the table of fees.

Maintenance fee means the initial or annual fee that 30 U.S.C. 28f requires you to pay to hold and maintain mining claims or sites. See § 3830.21 for the table of fees.

Metes and bounds means a method of describing a parcel of land that does not conform to the rectangular U.S. Public Land Survey System, using compass bearings and distances from a known point to a specified point on the parcel and then by using a continuous and sequential set of compass bearings and distances beginning at the point of beginning, continuing along and between the corners or boundary markers of the parcel's outer perimeter, until returning to the point of beginning.

Mineral-in-character means land that is known, or can reasonably be inferred from the available geologic evidence, to contain:

- (a) Valuable minerals subject to location under the general mining law for purpose of locating mining claims or sites:
- (b) Mineral materials for purposes of disposal under part 3600 of this chapter.

Mineral Leasing Acts means the Mineral Leasing Act of [February 25,] 1920, as amended (30 U.S.C. 181 *et seq.*); the Geothermal Steam Act of 1970, as amended (30 U.S.C. 1001 *et seq.*); the Mineral Leasing Act for Acquired Lands of 1947, as amended, (30 U.S.C. 351 *et seq.*); and including all Acts referenced in 30 U.S.C. 505. The definition pertains to all minerals that BLM administers under Groups 3100, 3200, 3400, and 3500 of this chapter.

Mineral materials means those materials that—

- (a) BLM may sell under the Mineral Materials Act of July 31, 1947 (30 U.S.C. 601-604), as amended by the Surface Resources Act of 1955 (30 U.S.C. 601, 603, and 611-615); and
- (b) BLM administers under part 3600 of this chapter.

Multiple Mineral Development Act means the Act of August 13, 1954, as amended (30 U.S.C. 521-531).

Nonmineral land means land that is not mineral-in-character.

Open to mineral entry means that the land is open to the location of mining claims or sites under the General Mining Law.

Patent means a document conveying title to Federal surface and/or minerals.

Processing Fee means an administrative fee that BLM assesses under this part to cover the cost of processing documents.

Recording means the act of filing a notice or certificate of location with the local recording office and BLM, as required by FLPMA.

Related party means:

- (a) The spouse and dependent children of the claimant as defined in section 152 of the Internal Revenue Code of 1986; or
- (b) A person who controls, is controlled by, or is under common control with the claimant.

Segregate or segregation means the Department of the Interior has closed the affected lands to mineral entry or withdrawn the affected lands from mining claim location, land transactions, or other uses as specified in a statute, regulation, or Public Land order affecting the land in question. The land remains segregated until the statutory period has expired, BLM ends the segregation under § 2091.2-2 of this chapter, or the Department of the Interior removes the notation of segregation from its records, whichever occurs first.

Site means either an unpatented mill site authorized under 30 U.S.C. 42 or a tunnel site authorized under 30 U.S.C. 27.

Small miner means a claimant who, along with all related parties, holds no more than 10 mining claims or sites on Federal lands on the date annual maintenance fees are due, and meets the additional requirements of part 3835 of this chapter.

Split estate lands means that lands where United States owns the mineral estate as part of the public domain, but not the surface.

Surface Resources Act means the Act of July 23, 1955 (30 U.S.C. 601, 603, and 611-615).

Unpatented mining claim means a lode mining claim or a placer mining claim located and maintained under the General Mining Law for which BLM has not issued a mineral patent under 30 U.S.C. 29.

Mining Claim CFR Citations by Topic

3730

PUBLIC LAW 359; MINING IN POWERSITE WITHDRAWALS: GENERAL

- § 3730.0-1 Purpose; lands open.
- § 3731.1 Power rights retained in the United States.
- § 3734.1 Owner of claim to file notice of location and assessment work.
- § 3736.1 Placer locator to conduct no mining operations for 60 days.
- § 3736.2 Hearing; notice of protest.
- § 3737.1 Mining claim and millsite use.
- § 3738.1 Bond or deposit required.
- § 3738.2 Restoration of surface condition.

3810

LANDS AND MINERALS SUBJECT TO LOCATION

§ 3811.1 Lands: General.

3830

LOCATING, RECORDING, AND MAINTAINING MINING CLAIMS OR SITES; GENERAL PROVISIONS

§ 3830.2 What is the scope of these regulations?

Who Can Locate?

§ 3830.3 Who may locate mining claims?

What are Locatable Minerals?

- § 3830.11 Which minerals are locatable under the General Mining Law?
- § 3830.12 What are the characteristics of a locatable mineral?

What are the Fees?

- § 3830.21 What are the different types of service charges and fees?
- § 3830.25 When do I pay for recording a new notice or certificate of location for a mining claim or site?

- § 3830.95 What if I pay only part of the service charges, location fees, or first year maintenance fees for newly-recorded claims or sites?
- § 3830.24 How do I make payments?
- § 3830.23 What types of payment will BLM accept?

What if I fail to comply with these regulations?

- § 3830.91 What happens if I fail to comply with these regulations?
- § 3830.93 When are defects curable?
- § 3830.94 How may I cure a defect in my compliance with these regulations?
- § 3830.22 Will BLM refund service charges or fees?
- § 3830.100 How do I appeal a final decision by BLM?

3832

LOCATING MINING CLAIMS OR SITES

- § 3832.1 What does it mean to locate mining claims or sites?
- § 3832.11 How do I locate mining claims or sites?

Locating a lode or placer mining claim.

- § 3832.21 How do I locate a lode or placer mining claim?
- § 3832.22 How much land may I include in my mining claim?

Locate a mill site.

- § 3832.31 What is a mill site?
- § 3832.32 How much land may I include in my mill site?
- § 3832.33 How do I locate a mill site?
- § 3832.34 How may I use my mill site?

Locate a tunnel site.

- § 3832.41 What is a tunnel site?
- § 3832.42 How do I locate a tunnel site?
- § 3832.43 How may I use a tunnel site?
- § 3832.44 What rights do I have to minerals within my tunnel site?
- § 3832.45 How do I obtain any minerals that I discover within my tunnel site?

3833

RECORDING MINING CLAIMS AND SITES

- § 3833.1 Why must I record mining claims and sites?
- § 3833.11 How do I record mining claims and sites?
- § 3830.8 How will BLM use the information it collects and what does it estimate the burden is on the public?
- § 3830.9 What will happen if I file a document with BLM that I know contains false, erroneous, or fictitious information or statements?

How to amend a mining claim/site

- § 3833.21 When may I amend a notice or certificate of location?
- § 3833.22 How do I amend my location?

How to transfer a claimant's interest in a mining claim or site

- § 3833.31 What is a transfer of interest?
- § 3833.32 How do I transfer a mining claim or site?
- § 3833.33 How may I transfer, sell, or otherwise convey an association placer mining claim?
- § 3833.92 What happens if I do not file a transfer of interest?
- § 3835.20 Transferring, selling, inheriting, or otherwise conveying mining claims or sites already subject to a waiver.

3834

REQUIRED FEES FOR MINING CLAIMS OR SITES

- § 3834.11 Which fees must I pay to maintain a mining claim or site and when do I pay them?
- § 3834.12 How will BLM know for which mining claims or sites I am paying the fees?
- § 3834.21 How will BLM adjust the location and maintenance fees?
- § 3834.22 How will I know that BLM has adjusted location and maintenance fees?
- § 3834.23 When do I start paying the adjusted fees?
- § 3834.14 May I obtain a waiver from these fees?

3835

WAIVERS FROM ANNUAL MAINTENANCE FEES

- § 3835.1 How do I qualify for a waiver?
- § 3835.10 How do I request a waiver?
- § 3835.11 What special filing and reporting requirements pertain to the different types of waivers?
- § 3835.12 What are my obligations once I receive a waiver?
- § 3835.13 How long do the waivers last and how do I renew them?
- § 3835.14 How do I submit a small miner waiver request for newly-recorded mining claims?
- § 3835.15 If I qualify as a small miner, how do I apply for a waiver if I paid the maintenance fee in the last assessment year?
- § 3835.16 If I am a qualified small miner and I obtained a waiver in one assessment year, what must I do if I want to pay the maintenance fee for the following assessment year?

How to file annual FLPMA documents (Affidavit of Assessment & Notice of Intent to Hold)

- § 3835.31 When do I file an annual FLPMA document?
- § 3835.32 What should I include when I submit an affidavit of assessment work?
- § 3835.33 What should I include when I submit a notice of intent to hold?

What is considered a defective annual filing?

- § 3835.91 What if I fail to file annual FLPMA documents?
- § 3835.92 What if I fail to submit a timely waiver request?
- § 3835.93 What happens if BLM finds a defect in my waiver request?

3836

ANNUAL ASSESSMENT WORK REQUIREMENTS FOR MINING CLAIMS

- § 3836.11 What are the general requirements for performing assessment work?
- § 3836.12 What work qualifies as assessment work?
- § 3836.13 What are geological, geochemical, or geophysical surveys?
- § 3836.14 What other requirements must geological, geochemical, or geophysical surveys meet to qualify as assessment work?

3837

ACQUIRING A DELINQUENT CO-CLAIMANT'S INTERESTS IN A MINING CLAIM OR SITE

- § 3837.11 When may I acquire a delinquent co-claimant's interests in a mining claim or site?
- § 3837.21 How do I notify the delinquent co-claimant that I want to acquire his or her interests?
- § 3837.22 How long does a delinquent co-claimant have after notification to contribute a proportionate share of the assessment work, expenditures, or maintenance fees?
- § 3837.23 How do I notify BLM that I have acquired a delinquent co-claimant's interests in a mining claim or site?
- § 3837.24 What kind of evidence must I submit to BLM to show I have properly notified the delinquent co-claimant?
- § 3837.30 Disputes about acquiring a delinquent co-claimant's interests.

3838

SPECIAL PROCEDURES FOR LOCATING AND RECORDING MINING CLAIMS AND TUNNEL SITES ON STOCKRAISING HOMESTEAD ACT (SRHA) LANDS

- § 3838.1 What are SRHA lands?
- § 3838.2 How are SRHA lands different from other Federal lands?
- § 3838.10 § 3838.14 Procedures for locating and recording on SRHA lands.

30 Are You Ready to Dig?

It's complicated.

When planning a trip to BLM Public Lands in Colorado, it is important to take all necessary safety precautions and to be aware of any related regulations. To ensure the safety of visitors and the protection of wildlife and the land, you should take into consideration the weather conditions, necessary equipment, the specific species inhabiting the area and any associated procedures that are recommended. It is also important to be familiar with regulations pertaining to the location you are visiting and with laws regarding the types of activity in which you are participating. There are a variety of regulations regarding trail designations, boating trips, hunting, rock collecting, cultural resources and other recreational opportunities.

A mining claimant without an approved Notice or Plan of Operations, is considered a visitor of the Public Lands and may occupy the land no longer than 14 days in any 90 day period within a 25 mile radius of the initially occupied site. This may be different on US Forest Service lands. Any occupancy on the Public Lands longer than this allowable timeframe, for the purposes of conducting activities under the Mining Law, must be conducted under an approved Notice or a Plan of Operations.

The Federal agency who manages the surface where a mining claim is located will have policies and procedures applicable to any surface disturbing activity within their jurisdiction. You may not construct permanent structures, mobile structures, store equipment or vehicles or use unauthorized roads or trails without prior approval from the agency. Intermittent or casual mineral exploration and development do not normally justify the use of such structures or travel off designated routes or any rights to camping or occupancy beyond the time period allowed for the general public.

Mining on Federal land is also subject to local and state rules and regulations dealing with mining. The State of Colorado, Division of Reclamation, Mining, and Safety (DRMS) administers the state regulations, and coordinates education and training to ensure your safety while mining. If the State laws or regulations conflict with the BLM regulations regarding operations on Public Lands, you must follow the BLM regulations unless the State laws require a higher standard of protection for the Public Lands (43 CFR 3809.3).

The BLM is responsible for ensuring the prevention of unnecessary or undue degradation of Public Lands by operations authorized by the mining laws. Anyone intending to develop mineral resources on the Public Lands must prevent unnecessary or undue degradation of the land and reclaim disturbed sites (43 CFR 3809.1). The amount and type of disturbance created by the activities of an operator, or the cumulative disturbance caused by the proximity of several operators, ultimately determines how the BLM will classify and manage a particular activity.

31 Classification of Operations – Colorado BLM

Important! Prior to beginning operations we strongly advise operators to contact the BLM Field Office with jurisdiction for the area where the operation is proposed to determine what classification your operation falls under. For operations conducted on United States Forest Service (USFS) land, you must contact the appropriate USFS office for regulations applicable to locatable mineral operations.

Classification of Operations

CASUAL USE

Casual use generally includes those activities which cause very little or no surface disturbance. For example: collection of geochemical, rock, soil, or mineral specimens using hand tools; hand panning; or non-motorized sluicing. It also generally includes use of metal detectors, gold spears and other battery-operated devices for sensing the presence of minerals, and hand and battery-operated dry washers. Operators may use motorized vehicles for casual use activities provided the use is consistent with the regulations governing such use (43 CFR 8340), including following off-road vehicle use designations and temporary closures ordered by BLM. You must reclaim any casual-use disturbance that you create. Casual use operations do not require notification of the BLM; except where (43 CFR 3809.31) the State Director has determined that the cumulative effects of casual use by individuals or groups have resulted in, or are reasonably expected to result in, more than negligible disturbance, occupancy is proposed in accordance with 43 CFR 3715, or proposed suction dredging operations are proposed on any lands or waters known to contain Federally proposed or listed threatened or endangered species or their proposed habitat. A financial warranty is not required for casual use activities.

NOTICE-LEVEL

Notice level operation, means any exploration operation that is motorized, mechanized, uses explosives, or is reasonably expected to result in greater land disturbance other than is caused by the ordinary, lawful use of the land by persons not prospecting. The operator will be required to provide a financial guarantee for reclamation costs of the exploration operations. A complete Notice for exploration must be filed with the appropriate BLM Field Office 15 days prior to commencing exploration activities, in accordance with 43 CFR 3809.21. In addition to BLM notice filing requirements, operators may be required to file a Notice of Intent to Conduct Prospecting Operations (NOI) with the Colorado Division of Reclamation, Mining and Safety (CODRMS) in accordance with the State of Colorado, Hard Rock/Metal Mining Rules and Regulations. A financial warranty must be supplied for all Notice level operations.

PLAN OF OPERATION

An approved Plan of Operations is required for exploration activities disturbing in excess of 5 acres, bulk sampling of 1,000 tons or more, and all proposed commercial mining or milling operations regardless of the acreage disturbed. A Plan is required for any operation causing surface disturbance greater than Casual Use in special status areas as defined in 43 CFR 3809.11. A financial warranty must be supplied for all plan level operations.

Suction Dredging on BLM - Colorado

If your operations involve the use of a suction dredge, the state may require authorization for its use. Operators must contact the BLM Field Office with jurisdiction over the land where the operation will take place prior to beginning such use to determine what classification the proposed operation falls under. There are BLM Field Office's in Colorado with designated areas for recreational placer mining. Please feel free to contact the appropriate field offices for specific locations and area requirements.

Additional Information:

Colorado statute requires both construction and hard rock operations to obtain a reclamation permit prior to engaging in a mining operation or an "authorization to proceed" prior to engaging in a prospecting operation. In addition, the state recently created a 110(1) hard rock reclamation permit for operations five (5) acres or less in size to facilitate smaller scale mining operations. Contact the Colorado Division of Reclamation, Mining and Safety (CDRMS) for additional information.

This information sheet is not a complete description of the regulations for mining operations on BLM lands. It is being provided to you for reference only. The official regulations for mining operations on BLM lands may be found at 43 CFR 3809.

32 Code of Federal Regulation Material - Mining Operations



Mining Operations & Surface Management, Key Terms Defined

Casual use means activities ordinarily resulting in no or negligible disturbance of the Public Lands or resources. For example—

- 1. Casual use generally includes the collection of geochemical, rock, soil, or mineral specimens using hand tools; hand panning; or non-motorized sluicing. It may include use of small portable suction dredges. It also generally includes use of metal detectors, gold spears and other battery-operated devices for sensing the presence of minerals, and hand and battery-operated drywashers. Operators may use motorized vehicles for casual use activities provided the use is consistent with the regulations governing such use (part 8340 of this title), off-road vehicle use designations contained in BLM land-use plans, and the terms of temporary closures ordered by BLM.
- 2. Casual use does not include use of mechanized earth-moving equipment, truck-mounted drilling equipment, motorized vehicles in areas when designated as closed to "off-road vehicles" as defined in § 8340.0-5 of this title, chemicals, or explosives. It also does not include "occupancy" as defined in § 3715.0-5 of this title or operations in areas where the cumulative effects of the activities result in more than negligible disturbance.

Exploration means creating surface disturbance greater than casual use that includes sampling, drilling, or developing surface or underground workings to evaluate the type, extent, quantity, or quality of mineral values present. Exploration does not include activities where material is extracted for commercial use or sale.

Minimize means to reduce the adverse impact of an operation to the lowest practical level. During review of operations, BLM may determine that it is practical to avoid or eliminate particular impacts.

Mining claim means any unpatented mining claim, millsite, or tunnel site located under the mining laws.

Mining "claimant" is defined in § 3833.0-5 of this title.

Mining laws means the Lode Law of July 26, 1866, as amended (14 Stat. 251); the Placer Law of July 9, 1870, as amended (16 Stat. 217); and the Mining Law of May 10, 1872, as amended (17 Stat. 91); as well as all laws

supplementing and amending those laws, including the Building Stone Act of August 4, 1892, as amended (27 Stat. 348); the Saline Placer Act of January 31, 1901 (31 Stat. 745); the Surface Resources Act of 1955 (30 U.S.C. 611-614); and the Federal Land Policy and Management Act of 1976 (43 U.S.C. 1701 *et seq.*).

Mitigation, as defined in 40 CFR 1508.20, may include one or more of the following:

- 1. Avoiding the impact altogether by not taking a certain action or parts of an action;
- 2. Minimizing impacts by limiting the degree or magnitude of the action and its implementation;
- 3. Rectifying the impact by repairing, rehabilitating, or restoring the affected environment;
- 4. Reducing or eliminating the impact over time by preservation and maintenance operations during the life of the action; and
- 5. Compensating for the impact by replacing, or providing substitute, resources or environments.

Operations means all functions, work, facilities, and activities on Public Lands in connection with prospecting, exploration, discovery and assessment work, development, extraction, and processing of mineral deposits locatable under the mining laws; reclamation of disturbed areas; and all other reasonably incident uses, whether on a mining claim or not, including the construction of roads, transmission lines, pipelines, and other means of access across Public Lands for support facilities.

Operator means a person conducting or proposing to conduct operations.

Person means any individual, firm, corporation, association, partnership, trust, consortium, joint venture, or any other entity conducting operations on Public Lands.

Project area means the area of land upon which the operator conducts operations, including the area required for construction or maintenance of roads, transmission lines, pipelines, or other means of access by the operator.

Public Lands, as defined in 43 U.S.C. 1702, means any land and interest in land owned by the United States within the several States and administered by the Secretary of the Interior through the BLM, without regard to how the United States acquired ownership, except—

- (1) Lands located on the Outer Continental Shelf; and
- (2) Lands held for the benefit of Indians, Aleuts, and Eskimos.

Reclamation means taking measures required by this subpart following disturbance of Public Lands caused by operations to meet applicable performance standards and achieve conditions required by BLM at the conclusion of operations. For a definition of "reclamation" applicable to operations conducted under the mining laws on Stock Raising Homestead Act lands, see part 3810, subpart 3814 of this title. Components of reclamation include, where applicable:

- 1. Isolation, control, or removal of acid-forming, toxic, or deleterious substances;
- 2. Regrading and reshaping to conform with adjacent landforms, facilitate revegetation, control drainage, and minimize erosion;
- 3. Rehabilitation of fisheries or wildlife habitat:
- 4. Placement of growth medium and establishment of self-sustaining revegetation;
- 5. Removal or stabilization of buildings, structures, or other support facilities;
- 6. Plugging of drill holes and closure of underground workings; and
- 7. Providing for post-mining monitoring, maintenance, or treatment.

Riparian area is a form of wetland transition between permanently saturated wetlands and upland areas. These areas exhibit vegetation or physical characteristics reflective of permanent surface or subsurface water influence. Typical riparian areas include lands along, adjacent to, or contiguous with perennially and intermittently flowing rivers and streams, glacial potholes, and the shores of lakes and reservoirs with stable water levels. Excluded are areas such as ephemeral streams or washes that do not exhibit the presence of vegetation dependent upon free water in the soil.

Unnecessary or undue degradation means conditions, activities, or practices that:

- 1. Fail to comply with one or more of the following: the performance standards in § 3809.420, the terms and conditions of an approved plan of operations, operations described in a complete notice, and other Federal and state laws related to environmental protection and protection of cultural resources:
- 2. Are not "reasonably incident" to prospecting, mining, or processing operations as defined in § 3715. 0-5 of this chapter; or
- 3. Fail to attain a stated level of protection or reclamation required by specific laws in areas such as the California Desert Conservation Area, Wild and Scenic Rivers, BLM-administered portions of the National Wilderness System, and BLM-administered National Monuments and National Conservation Areas.

Specific Federal Regulations for Mining Operations & Surface Management on BLM Land

3809 – Surface Management

What regulations apply to the operation of my mine?

- § 3809.10 How does BLM classify operations?
- § 3809.31 Are there any special situations that affect what submittals I must make before I conduct operations?
- § 3809.116 As a mining claimant or operator, what are my responsibilities under this subpart for my project area?
- § 3809.5 How does BLM define certain terms used in this subpart?

Do I also have to contact the State?

- § 3809.200 What kinds of agreements may BLM and a State make under this subpart?
- § 3809.201 What should these agreements address?
- § 3809.203 What are the limitations on BLM deferral to State regulation of operations?

What kind of paperwork is required before I begin mining?

- § 3809.11 When do I have to submit a plan of operations?
- § 3809.21 When do I have to submit a notice?
- § 3809.202 Under what conditions will BLM defer to State regulation of operations?

Notice Level Exploration Operations

- § 3809.301 Where do I file my notice and what information must I include in it?
- § 3809.312 When may I begin operations after filing a complete notice?
- § 3809.313 Under what circumstances may I not begin operations 15 calendar days after filing my notice?

Plan Level Exploration Operations

- § 3809.401 Where do I file my plan of operations and what information must I include with it?
- § 3809.415 How do I prevent unnecessary or undue degradation while conducting operations on Public Lands?
- § 3809.420 What performance standards apply to my notice or plan of operations?

Financial Guarantee for a Mining Exploration Operation

- § 3809.500 In general, what are BLM's financial guarantee requirements?
- § 3809.503 When must I provide a financial guarantee for my notice-level operations?
- § 3809.551 What are my choices for providing BLM with a financial guarantee?
- § 3809.552 What must my individual financial guarantee cover?
- § 3809.553 May I post a financial guarantee for a part of my operations?
- § 3809.555 What forms of individual financial guarantee are acceptable to BLM?

Inspection and Enforcement of a Mining Exploration Operation

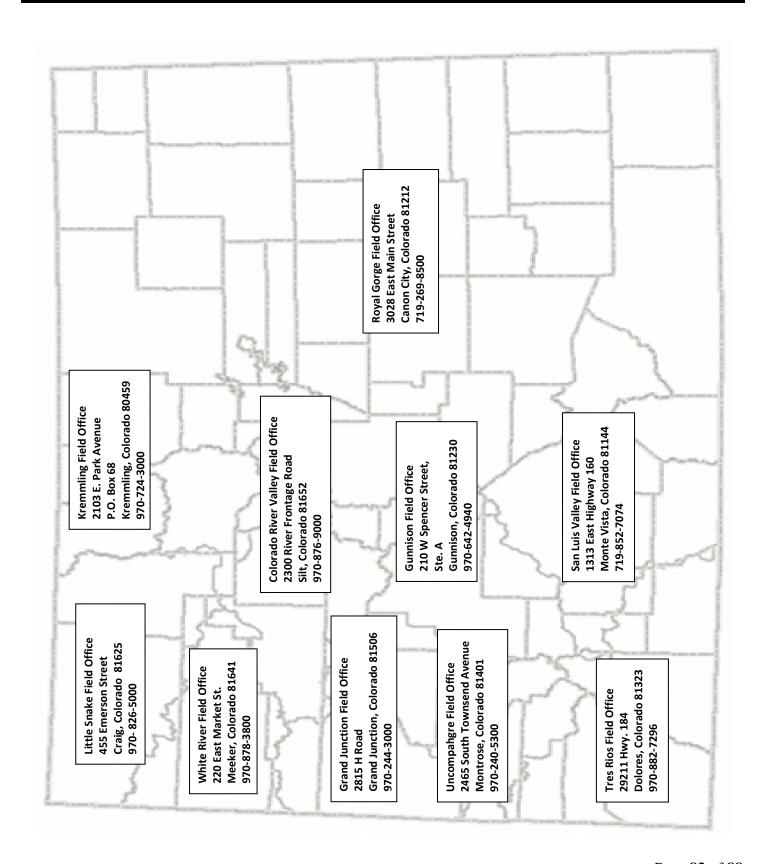
- § 3809.600 With what frequency will BLM inspect my operations?
- § 3809.601 What types of enforcement action may BLM take if I do not meet the requirements of this subpart?
- § 3809.602 Can BLM revoke my plan of operations or nullify my notice?
- § 3809.603 How does BLM serve me with an enforcement action?
- § 3809.604 What happens if I do not comply with a BLM order?

What are Prohibited Acts?

- § 3809.605 What are prohibited acts under this subpart?
- § 3809.700 What criminal penalties apply to violations of this subpart?
- § 3809.701 What happens if I make false statements to BLM?
- § 3809.800 Who may appeal BLM decisions under this subpart?
- § 3809.801 § 3809.809 When may I file an appeal of the BLM decision with OHA?

Public Visits to Mines.

§ 3809.900 Will BLM allow the public to visit mines on Public Lands?



This Page Intentionally Left Blank

34 US Forest Service District Office's

This is not a complete list of Forest Service offices in Colorado.

Rocky Mountain Regional Office

740 Simms St. Golden, CO 80401 303-275-5350

Arapaho and Roosevelt National Forest

Boulder Ranger District 2140 Yarmouth Avenue Boulder, CO 80301 303-541-2500

Canyon Lakes Ranger District 2150 Centre Avenue, Building E Fort Collins, CO 80526 970-295-6700

Clear Creek Ranger District 101 Highway 103 P.O. Box 3307 Idaho Springs, CO 80452 303-567-3000

Pawnee National Grassland 660 "O" Street Greeley, CO 80631 970-346-5000

Sulphur Ranger District 9 Ten Mile Drive, PO Box 10 Granby, CO 80446 970-887-4100

Grand Mesa, Uncompange and **Gunnison National Forests**

Grand Valley Ranger District 2777 Crossroads Blvd, Suite 1 Grand Junction, CO 81506 970-242-8211

Gunnison Ranger District 216 N. Colorado Gunnison, CO 81230 970-641-0471

Norwood Ranger District P.O. Box 388, 1150 Forest Norwood, CO 81423 970-327-4261

Ouray Ranger District 2505 S. Townsend Montrose, CO 81401 970-240-5300

Paonia Ranger District PO Box 1030, 403 N. Rio Grande Ave Paonia, CO 81428 970-527-4131

Pike, San Isabel National Forests

Leadville Ranger District 810 Front Street Leadville, CO 80461 719-486-0749

Pikes Peak Ranger District 601 South Weber Colorado Springs, CO 80903 719-636-1602

Salida Ranger District 5575 Cleora Rd. Salida, CO 81201 719-539-3591

San Carlos Ranger District 3028 East Main Street Canon City, CO 81212 719-269-8500

South Park Ranger District 320 Hwy 285, PO Box 219 Fairplay, CO 80440 719-836-2031

South Platte Ranger District 19316 Goddard Ranch Court Morrison, CO 80465 303-275-5610

U.S. Forest Service District Office's continued.

This is not a complete list of Forest Service offices in Colorado.

Rio Grande National Forest

Conejos Peak Ranger District 15571 County Road T5 La Jara, CO 81140 719-274-8971

Divide Ranger District 13308 West Hwy 160 Del Norte, CO 81132 719-657-3321Creede Ranger District 304 South Main St., PO Box 270 Creede, CO 81130 719-658-2556

Saguache Ranger District 46525 State Hwy 114 Saguache CO 81149 719-655-2547

Routt National Forest

Hahns Peak/Bears Ears Ranger District 925 Weiss Drive Steamboat Springs, Co 80487-9315 970-870-2299

Parks Ranger District 100 Main Street, PO Box 158 Walden, CO 80480 970-723-2700

Yampa Ranger District 300 Roselawn Ave, PO Box 7 Yampa, CO 80483 970-638-4516

San Juan National Forest

15 Burnett Court Durango, CO 81301 970-247-4874

Columbine Ranger District 367 Pearl Street, PO Box 439 Bayfield, CO 81122 970-884-2512

Dolores Ranger District 29211 Highway 184 Dolores, CO 81323-9308 970-882-7296

Pagosa Ranger District 180 Pagosa St., PO Box 310 Pagosa Springs, CO 81147 970-264-2268

White River National Forest

900 Grand Ave. Glenwood Springs CO 81601 970-945-2521

Aspen Ranger District 806 West Hallam Aspen, CO 81611 970-925-3445 Blanco Ranger District 220 East Market Street Meeker, CO 81641 970-878-4039

Dillon Ranger District 680 Blue River Parkway PO Box 620 Silverthorne, CO 80498 970-468-5400

Eagle –Holy Cross Ranger District 125 W. 5th PO Box 720 Eagle CO 81631 970-328-6388

Minturn Office 24747 US Hwy 24 PO Box 190 Minturn CO 81645 970-827-5715

Rifle Ranger District 0094 County Road 244 Rifle, CO 81650 970-625-2371

Sopris Ranger District 620 Main St. PO Box 309 Carbondale CO 81623 970-963-2266

http://www.ecfr.gov

GPO: U.S. GOVERNMENT PRINTING OFFICE | Keeping America Informed

Electronic Code of Federal Regulations e-CFR TM

The Electronic Code of Federal Regulations (e-CFR) is a currently updated version of the Code of Federal Regulations (CFR). It is not an official legal edition of the CFR. The e-CFR is an editorial compilation of CFR material and Federal Register amendments produced by the National Archives and Records Administration's Office of the Federal Register (OFR) and the Government Printing Office. The OFR updates the material in the e-CFR on a daily basis. The current update status appears at the top of all e-CFR web pages More.

Browse: Select a title from the list below, then press "Go".

Title 43 - Public I	Lands: Interior	▼	Go	

Title	Volume	Chapter	Browse Parts	Regulatory Entity
Title 43 Public Lands: Interior	1	Subtitle AOffice of the Secretary of the Interior		
			l .	Subtitle A-Office of the Secretary of the Interior
		Subtitle BRegulations Relating to Public Lands		
		I		Bureau of Reclamation, Department of the Interior
	2	II		Bureau of Land Management, Department of the Interior
		III	10000-10099	Utah Reclamation Mitigation and Conservation Commission

This Page Intentionally Left Blank.